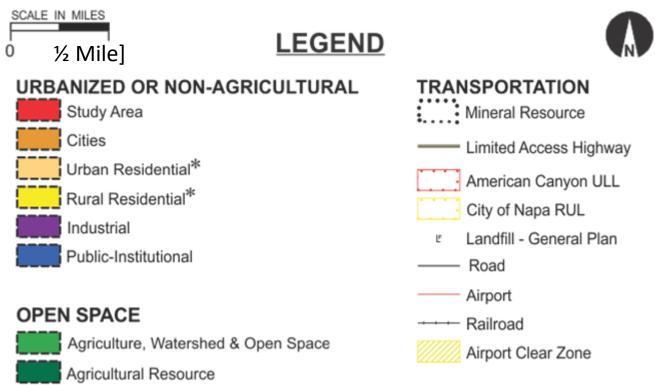
# **"H"** GRAPHICS

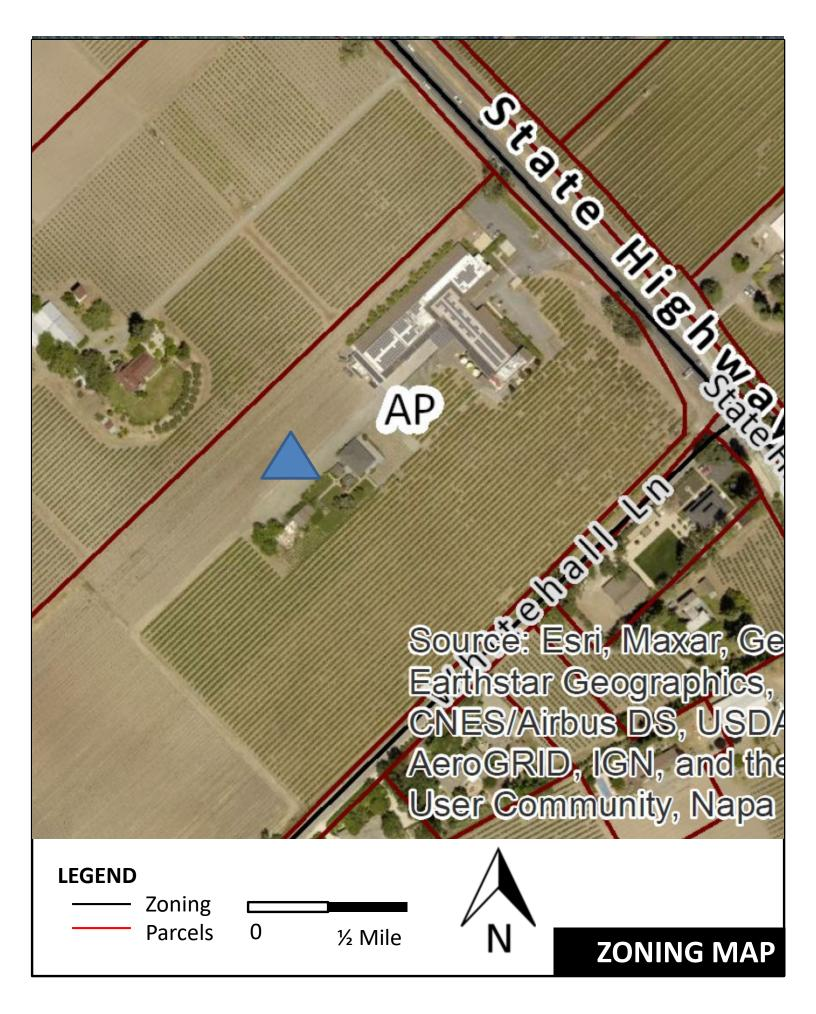
WHITEHALL LANE WINERY #P19-00346-MM Planning Commission Wednesday, July 15, 2020

## NAPA COUNTY LAND USE PLAN 2008 – 2030





P19-00346-MM APN: 027-100-012 Map Date: 07-01-20



Whitehall Lane Winery #P19-00346-MM APN: 027-100-012 Map Date: 07-01-20

Source: Esri, Maxar, Geo Earthstar Geographics, CNES/Airbus DS, USDA, AeroGRID, IGN, and the User Community, Napa C

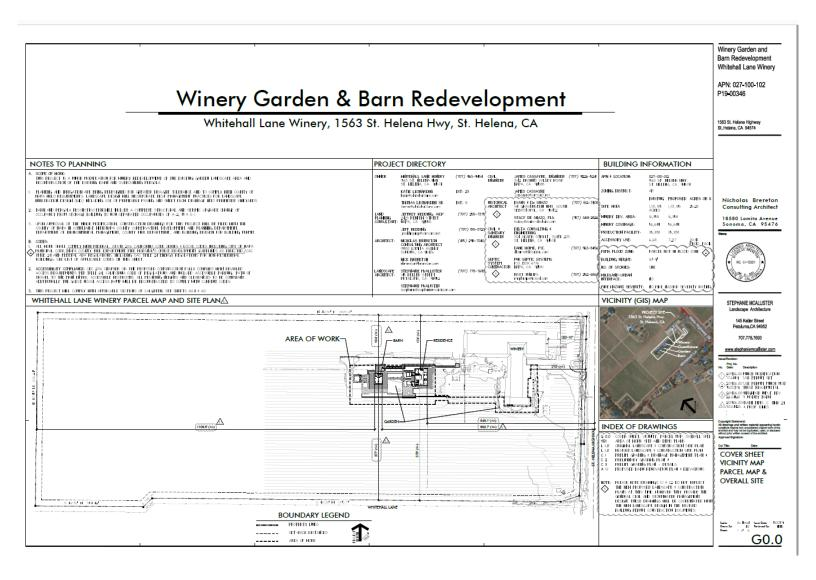
HIN 3

ARE

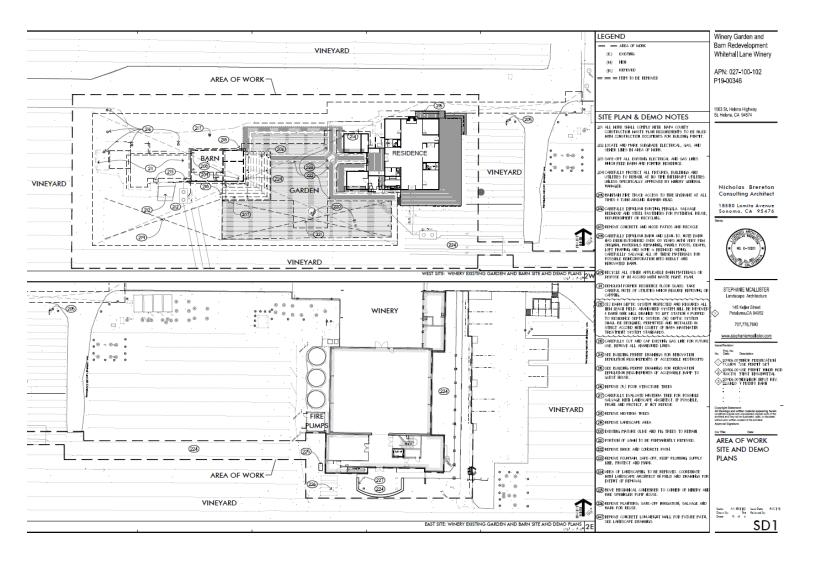
Unitseine



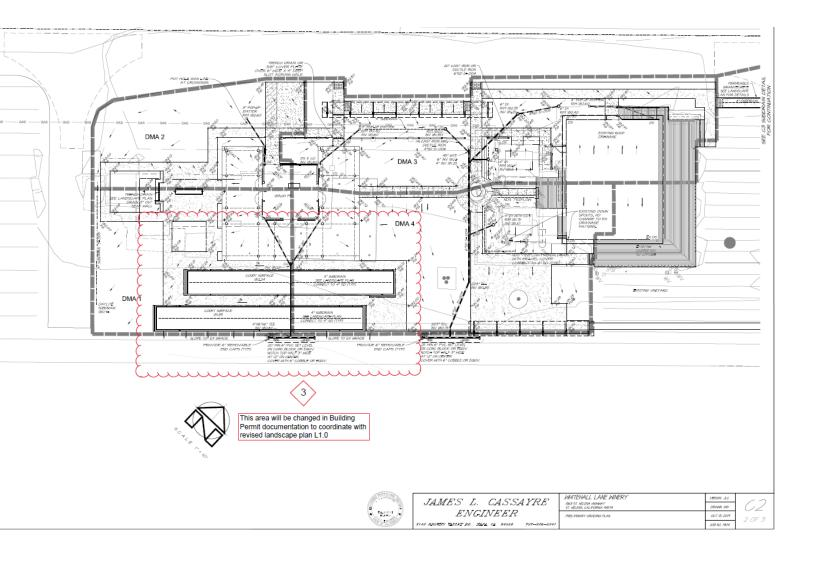
## **Existing Conditions**



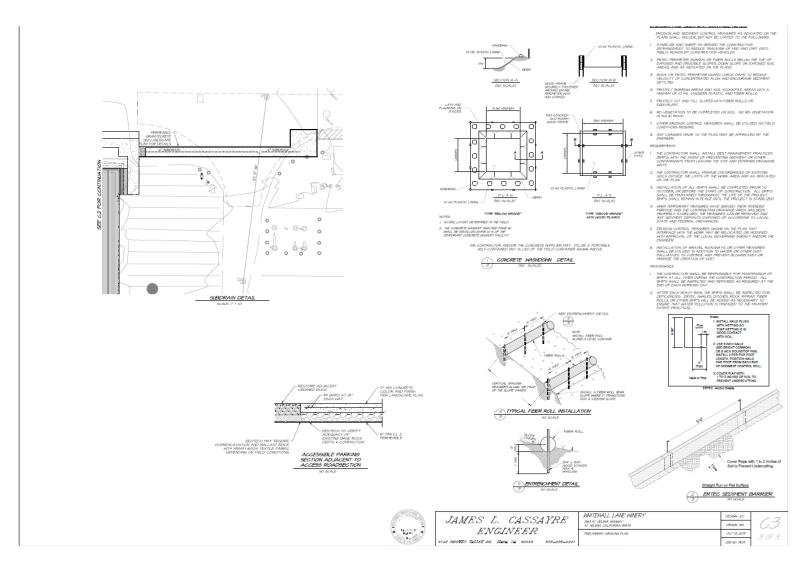
Whitehall Lane Winery June 30, 2020 Site Plan



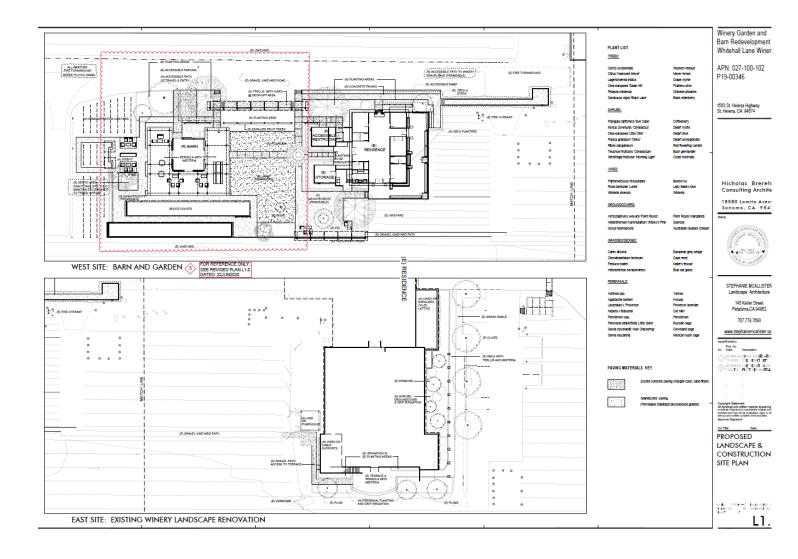
#### AREA OF WORK SITE AND DEMO PLANS June 22, 2020



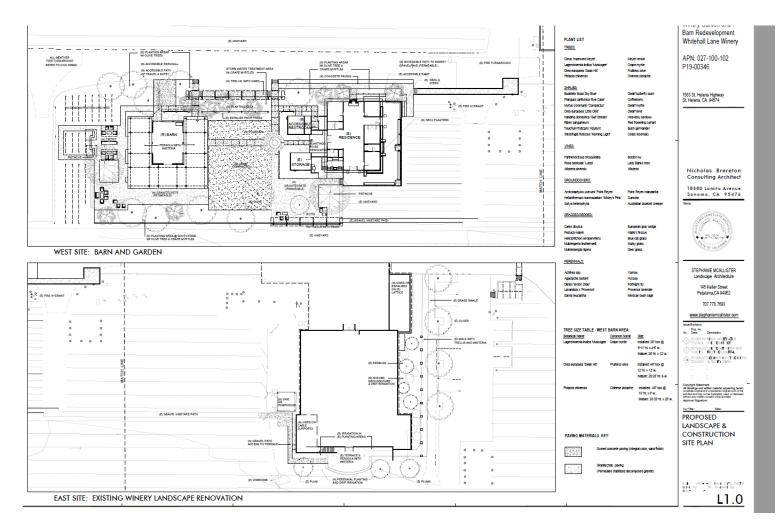
Civil Plans June 22, 2020



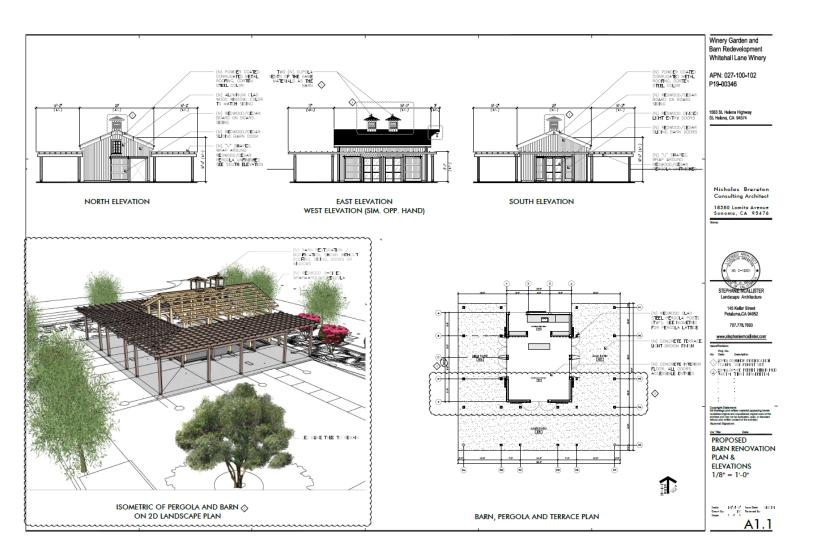
#### **Civil Plans**



#### Superseded Landscape & Construction Site Plan



### Proposed Landscape & Construction Plans June 22, 2020



#### Proposed Hospitality/Storage Barn Elevations