

Phase 1 Site Assessment



1805 Peninsula Pl. Costa Mesa, CA 92627

c 714.875.1362

chayden@heicorporation.com

July 30, 2019

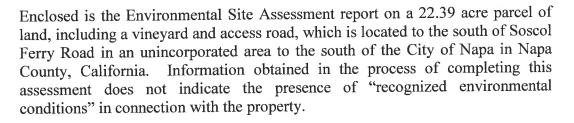
RP Napa Solar 2, LLC c/o Mr. Aaron Halimi President Renewable Properties, LLC 655 Montgomery Street, Suite 1430 San Francisco, CA 94111



Re: Phase 1 Environmental Site Assessment

Vineyard and Access Road South of Soscol Ferry Road Napa, California

Dear Mr. Halimi:



HEI Corporation appreciates this opportunity to be of service to you and to RP Napa Solar 2, LLC. If you have any questions regarding this report, don't hesitate to contact me at chayden@heicorporation.com or at 714-875-1362.

Sincerely,

Christopher M. Hayden

President



PHASE 1 ENVIRONMENTAL SITE ASSESSMENT

Vineyard and Access Road South of Soscol Ferry Road Napa, California

July 2019

Prepared for

RP Napa Solar 2, LLC Mr. Aaron Halimi Renewable Properties, LLC

Prepared by

HEI Corporation 1805 Peninsula Place Costa Mesa, CA 92627 714-875-1362

Project 19-4771

CONTENTS

1	SUMMA	RY	1
2	INTROD	UCTION	2
	2.1	Purpose	2
	2.2	Scope of Work	2 2 3
	2.3	Limitations and Exceptions of Assessments	3
	2.4	Limiting Conditions	3 3
	2.5	Previous Environmental Assessments/Investigations	3
	2.6	Data Gaps	3
3	3 SUBJECT PROPERTY DESCRIPTION		5
	3.1	Site and Improvements Description	5
	3.2	Subject Property - Use History	5
	3.3	Adjoining Properties - Use History	6
	3.4	Aerial Photograph and USGS Analysis	6
4	RECORI	OS SEARCH	10
	4.1	Regulatory Agencies Database Search	10
	4.2	Regional Source	12
	4.3	County Sources	13
5	SUBJEC'	T PROPERTY INSPECTION	14
	5.1	Use and Storage of Hazardous Materials	14
	5.2	Indications of PCBs	14
	5.3	Indications of Solid Waste Disposal	14
	5.4	Indications of Hazardous Waste Disposal	14
	5.5	Indications of Asbestos Containing Materials	14
	5.6	Indications of Vapor Intrusion/Vapor Encroachment	15
6	INTERV	IEW	16
		GS, OPINIONS AND CONCLUSIONS	
-/	THURING	19' OT HIJOHO WIID COLICHORIOHO:::::::::::::::::::::::::::::::::	A

Contents (Continued)

APPENDIX A	LIMITATIONS	
APPENDIX B	1988 AND 2015 USGS MAPS / ASSESSOR'S PARCEL MAP	
APPENDIX C	SUBJECT PROPERTY PHOTOGRAPHS 1948, 1968, 1993, 2005 AND 2014 AERIAL PHOTOGRAPHS	
APPENDIX D	REGULATORY AGENCIES DATABASE REPORT	
APPENDIX E	STATEMENT OF QUALIFICATIONS FOR HEI CORPORATION	

PROFESSIONAL CERTIFICATION

This Phase 1 Environmental Site Assessment (ESA) was conducted within the limitations included as Appendix A. The site visits and records reviews were performed by Chris Hayden, EP, consistent with the proposal submitted to RP Napa Solar 2, LLC. The information contained in this ESA was obtained from personal inspection, from various government agencies, and from sources deemed to be reliable.

PHASE 1 ENVIRONMENTAL SITE ASSESSMENT

Vineyard and Access Road South of Soscol Ferry Road Napa, California

Project 19-4771

I declare that, to the best of my professional knowledge and belief, I meet the definition of **Environmental Professional** (EP) as defined in Section 40 C.F.R. § 312.10(b).

I have the specific qualifications based on education, training and experience to assess a property of the nature, history, and setting of the Subject Property. I have developed and performed the all appropriate inquiries in conformance with the standards and practices set forth in Section 40 C.F.R. § 312.10(b).

Christopher M. Hayden

1 SUMMARY

This ESA was performed on a 22.39 acre parcel of land, including a vineyard and an access road, which is located to the south of Soscol Ferry Road in an unincorporated area to the south of the City of Napa, California (hereinafter referred to as the "Subject Property").

After inspecting the Subject Property; reviewing its past uses; observing surrounding properties; searching through the Federal Environmental Protection Agency, State of California, and Napa County records, and interviewing individuals for information regarding the current and past uses of the Subject Property, it can be concluded that there is no evidence of "recognized environmental conditions", as defined by the ASTM Standard Practice, in connection with the Subject Property. No further action is required at this time.

2 INTRODUCTION

2.1 Purpose

The purpose of this Environmental Site Assessment is to identify "recognized environmental conditions" in connection with the Subject Property. The ASTM Standard Practice for Environmental Site Assessments E 1527-13 defines "recognized environmental condition" as "the presence or likely presence of any hazardous substances or petroleum products in, on or at a property: (1) due to any release to the environmental; (2) under conditions indicative of a release to the environment; or (3) under conditions that pose a material threat of a future release to the environment."

2.2 Scope of Work

As agreed between HEI Corporation and RP Napa Solar 2, LLC, the scope of work for an ESA shall include the following:

- Site Inspection
- Surrounding Property Observation
- Interviews With Individuals Having Knowledge of the Operations on the Subject Property
- Inspection of City or County Building Permits
- Inspection of County Health Care Agency Files
- State and Federal Regulatory Agency Database Search For Posted Properties Within An ASTM Designated Radius of the Subject Property
- Inspection of City or County Fire Department Records
- Search for Records of Permits for Underground or Aboveground Storage Tanks
- Inspection of Owner/Operator's Books and Records
- Evaluate the Likelihood of Vapor Encroachment Onto the Subject Property or Vapor Intrusion Into Structures on the Subject Property

Rpt Dt: 7/30/19

- Inspection of Historical Aerial Photographs, Sanborn Map Company Maps and/or Archive Cross Directories
- Preparation and Presentation of One pdf Report

2.3 Limitations and Exceptions of Assessments

This ESA is based upon the information available from a variety of sources and on the inspection of the Subject Property. The ESA was performed in accordance with industry standards and using appropriate methods. It is intended to allow a party to make an informed decision regarding the Subject Property.

HEI Corporation is not responsible or liable for the accuracy of the information provided by others. This ESA is not a guaranty that there is no subsurface contamination, nor can it be warranted that those areas of environmental concern herein noted are the only areas of potential contamination at the Subject Property.

There was no sampling or testing for the possible presence or absence of, nor is any definitive statement made in this ESA regarding the possible presence or absence of any of the following:

- 1) Asbestos Containing Materials
- 2) Radon
- 3) Lead Based Paints
- 4) Lead in the Drinking Water

2.4 Limiting Conditions

There were no limiting conditions with regard to the ability of HEI Corporation to conduct the property inspection portion of this ESA. Access was made available to all parts of the Subject Property.

2.5 Previous Environmental Site Assessments/Investigations

Neither the Client nor HEI Corporation are aware of any previously conducted Phase 1 Environmental Site Assessments or Environmental Investigations having been conducted on the Subject Property.

2.6 Data Gaps

Data gaps occur in two areas in this report. In the past uses section, there is a gap of more than 10 years in the historic aerial photographs available at NETR Online for this ESA. In the records search section, one of the adjoining properties to the north, at 1111 Soscol Ferry Road, was shown to be

included onto the LUST list. The database posting did not include information on the media affected or the nature of the contaminate. The posting states that this LUST case was closed, but does not include the date of the closure. This site is not included onto the State of California Water Resources Control Board's GeoTracker database. These data gaps have not affected the ability of HEI Corporation to form an opinion or arrive at a conclusion as to the environmental condition of the Subject Property.

3 SUBJECT PROPERTY DESCRIPTION

3.1 Site and Improvement Description

The Subject Property consists of an irregularly shaped, approximately 975,308 square foot (22.39 acre), parcel of land. It is located to the south of Soscol Ferry Road. The junction of State Highway 12 and State Highway 221 is to the northeast. Napa Corporate Drive is to the northwest. It is located to the north of 2nd Street and to the northwest of Park Road. Interstate 80 (the Dwight D. Eisenhower Freeway) is to the southeast. It is located in an unincorporated area of Napa County to the south of the City of Napa. The Subject Property has not been assigned an address. The assessor's parcel number is 057-170-001

The topography for the general area Subject Property is somewhat hilly. The elevation is approximately 33 feet above sea level. Suscol Creek is adjoining to the north, a second, unnamed creek crosses the site and the Napa River is to the west. The soil beneath the Subject Property consists of alluvium, comprised of clay, silt, sand and gravel. The California State Water Resources Control Board's GeoTracker database was searched for information on groundwater in the area. A Case Closure Summary was found for a leaking underground storage tank (LUST) site more than one mile to the northeast at 2600 Napa Valley Corporate Drive in Napa. The summary, dated October 7, 2008, was prepared by the Napa County Department of Environmental Management. This summary stated that groundwater beneath this LUST site ranged from 6.89 to 9.10 feet below ground surface. The direction of groundwater flow was shown to be to the northwest.

<u>Structure</u> Other than three-sided covered storage areas located in the southwestern portion of the parcel, there are no structures on the Subject Property.

<u>Parking and Landscaping</u> There are no paved roads or parking areas on the Subject Property. Vegetation observed on the parcel consisted of trees, vines and weedy groundcover. The plants were in good condition and no signs of stressed vegetation were observed. No stained soil was observed.

<u>Utilities</u> The utility services to the area of the Subject Property are provided by a variety of vendors. Gas and electricity are provided by Pacific Gas & Electric; water by the City of Napa; sewage treatment by NapaSan; and trash removal by Napa Recycling &Waste Services.

3.2 Subject Property - Use History

The Subject Property consists of a vineyard and an access road. There are also two travel trailers on the site, one of which was said to be currently occupied.

3.2.1 Past Site Uses

Past uses for the Subject Property were determined by reviewing an aerial photographs dating back to 1948. No structures have been located on the Subject Property, so a building permit file review was not requested from the Napa County Planning, Building & Environmental Services Department. No Sanborn Map Company maps were found for the area of the Subject Property on the City of Los Angeles Public Library's online database. Because the Subject Property has not been assigned an address, archive city directories were not researched.

The aerial photographs from 1948 to 1993 showed the Subject Property to be undeveloped and likely used in agricultural production or as pasture land. The 2005 and 2014 aerial photographs showed a vineyard on the Subject Property.

3.3 Adjoining Properties - Use History

A number of properties adjoin the Subject Property.

North Adjoining to the north of the Subject Property, across Suscol Creek, are two undeveloped parcels of land and, at 1111 Soscol Ferry Road, is Napa Valley Storage & RV, a mini-warehouse facility.

East Adjoining to the east, at 129 Devlin Road, is Rocca Family Vineyards.

South Adjoining to the south is an undeveloped parcel of land

<u>West</u> Adjoining to the west are parcels of land owned by the Napa Sanitation District. According to Kim Giles, owner of the Subject Property, the Napa Sanitation District irrigates and grows feed crops on these parcels.

Nothing was observed on the adjoining properties that appeared to be of environmental concern to the Subject Property.

3.3.1 Adjoining Properties - Use History

Prior uses for the properties discussed above were determined be examining aerial photographs dating back to 1948 and by reviewing the Cuttings Wharf, California USGS Topographic Map, both of which were obtained from NETR Online.

3.4 Historic Aerial Photograph and USGS Map Analysis

Historic aerial photographs are examined in order to determine what may have existed on a site prior to the construction of the existing improvements. The aerial photographs for the Subject Property dating back to the 1948 were obtained from NETR Online. The aerial photographs showed the following:

- An aerial photograph taken in 1948 showed the Subject Property and the adjoining property to the south to be undeveloped and possibly used for crop production or pasture land. In the adjoining area to the north was Suscol Creek, and the parcels to the north of the creek were shown to be undeveloped, with no evidence of activity observed. Adjoining to the east was an undeveloped area that was possibly used for crop production or pasture land; as well as structures that appeared to include a residence, a barn and out buildings. Adjoining to the west were undeveloped parcels that were possibly used for crop production or pasture land. Smaller structures that appeared to include residences and storage buildings were shown to the southwest, northeast and northwest. State Highway 12 and Devlin Road had not been built. Railroad tracks were shown to the west. The Napa River was shown to the northwest. Most of the surrounding area was undeveloped. A copy of this aerial photograph can be seen as Figure C-1 in Appendix C.
- An aerial photograph taken in 1968 showed the Subject Property and the adjoining property to the south to be undeveloped and possibly used for crop production or pasture land. In the adjoining area to the north was Suscol Creek, and the parcels to the north of the creek were shown to be undeveloped, with no evidence of activity observed. Adjoining to the east was an undeveloped area that was possibly used for crop production or pasture land; as well as structures that appeared to include a residence, a barn and out buildings. Adjoining to the west were undeveloped parcels that were possibly used for crop production or pasture land. Smaller structures that appeared to include residences and storage buildings were shown to the southwest, northeast and northwest. What appeared to be a large pond was shown to the southwest. State Highway 12 and Devlin Road had not been built. Railroad tracks were shown to the west. The Napa River was shown to the northwest. Most of the surrounding area was undeveloped. A copy of this aerial photograph can be seen as Figure C-2 in Appendix C.
- An aerial photograph taken in 1993 showed the Subject Property and the adjoining property to the south to be undeveloped and possibly used for crop production or pasture land. In the adjoining area to the north was Suscol Creek. Two of the parcels to the north of the creek were shown to be undeveloped, with no evidence of activity observed. The third parcel to the north was shown to be a mini-warehouse and vehicle storage facility. Adjoining to the east was an undeveloped area, as well as structures that appeared to include a residence and out buildings. Adjoining to the west were undeveloped parcels that were possibly used for crop production or pasture land. Smaller structures that appeared to include residences and storage buildings were shown to the southwest, northeast and northwest. A facility observed to the west appeared to be a water treatment plant, and a large pond was shown to the southwest. The streets and highways in the area appeared to be configured as they are currently. A newer structure was shown to the north that appeared to be a multi-tenant industrial building. Larger structures to the southeast appeared to be a contractor's facility and an industrial building. Railroad tracks were shown to the west. The Napa River was shown to the northwest. Most of the surrounding area was undeveloped. A copy of this aerial photograph can be seen as Figure C-3 in Appendix C.
- An aerial photograph taken in **2005** showed the Subject Property and the adjoining property to the south to be vineyards. In the adjoining area to the north was Suscol Creek. Two of the Rpt Dt: 7/30/19

parcels to the north of the creek were shown to be undeveloped, with no evidence of activity observed. The third parcel to the north was shown to be a mini-warehouse and vehicle storage facility. Adjoining to the east was an undeveloped area, as well as structures that appeared to include a residence and a winery. Adjoining to the west were undeveloped parcels that were possibly used for crop production or pasture land. Smaller structures that appeared to include storage buildings and residences were shown to the southwest, northeast and northwest. Smaller ponds and a facility observed to the west appeared to be a water treatment plant, and a large pond was shown to the southwest. An existing and a newer industrial building were shown to the north. A larger structure and yard area to the southeast appeared to be a contractor's facility. Two structures that appeared to be industrial in use were also shown to the southeast. A newer facility which included satellite dishes was shown to the northwest. A construction site was shown to the north. Vineyards were shown to the northwest. Railroad tracks were shown to the west. The Napa River was shown to the northwest. Much of the surrounding area was undeveloped. A copy of this aerial photograph can be seen as Figure C-4 in Appendix C.

An aerial photograph taken in 2014 showed the Subject Property to be a vineyard. In the adjoining area to the north was Suscol Creek. Two of the parcels to the north of the creek were shown to be undeveloped, with no evidence of activity observed. The third parcel to the north was shown to be a mini-warehouse and vehicle storage facility. Adjoining to the east was an undeveloped area with a meandering walkway, as well as structures that appeared to include a residence and a winery. The adjoining property to the south was shown to be cleared of vines and undeveloped. Adjoining to the west were undeveloped parcels that were possibly used for crop production or pasture land. Smaller structures that appeared to include storage buildings and residences were shown to the southwest, northeast and northwest. A facility observed to the west appeared to be a water treatment plant, and a pond was shown to the southwest. Industrial buildings were shown to the north. A larger structure and yard area to the southeast appeared to be a contractor's facility. Two structures that appeared to be industrial in use were also shown to the southeast. A facility which included satellite dishes was shown to the northwest. A hotel was shown to the north. Vineyards were shown to the northeast. Railroad tracks were shown to the west. The Napa River was shown to the northwest. Much of the surrounding area was undeveloped. A copy of this aerial photograph can be seen as Figure C-5 in Appendix C.

USGS Map Analysis The 7.5 Minute Series United States Geological Survey Topographic Map for the area of the Subject Property is named the Cuttings Wharf, California map. The map, which was laid out in 1951, showed no structures on the Subject Property or on the adjoining properties to the south or west. Suscol Creek was adjoining to the north, with no structures shown to the north of the creek. Small structures were shown in the adjoining area to the east. State Route 29/12 was shown to the east. Railroad tracks were shown to the west and the Napa River was shown to the northwest. Small structures were shown in the area. Windmills were shown to the southwest. This map was photorevised (updated based on a review of aerial photographs) in 1988. The revised map showed a newer access road on the Subject Property (newer structures and roads are shown in a purple tint on the revised map). No newer structures were on the adjoining properties to the north, south or west. Newer small structures were shown in the adjoining area to Rept Dt. 7/30/19

the east. Newer structures were shown to the southwest and southeast. A newer pond was shown to the southwest. Newer roads were shown to the west and northwest. A portion of the 1988 Cuttings Wharf USGS Map is reproduced as Figure B-1 in Appendix B.

A portion of the 2015 Cuttings Wharf USGS Map, which shows the roads in the area to be configured as they are currently, is reproduced as Figure B-2. The 2015 map does not show any structures. Railroad tracks were shown to the west, a large pond was shown to the southwest and the Napa River is shown to the northwest.

4 RECORDS SEARCH

4.1 Regulatory Agencies Database Search

The following Federal, State of California, Tribal and local government agency databases and sources were searched for postings within designated radii of the Subject Property:

FEDERAL SOURCES

- National Priority List (NPL) Within 1.0 Mile
- Proposed National Priority List (PNPL) Within 1.0 Mile
- Superfund Enterprise Management System (SEMS) Within 0.50 Miles
- Federal Facility (Fed Fac) Within 0.50 Miles
- SEMS Archived Sites (SEMS-Archive) Within 0.50 Miles
- RCRA Corrective Action (CORRACTS) Within 1.0 Mile
- RCRA Treatment Storage and Disposal Facilities (RCRA-TSDF) Within 0.50 Miles
- RCRA Hazardous Waste Generator (RCRA-LQG; RCRA-SQG; RCRA-CESQG) Within 0.25 Miles
- Federal EPA Institutional Controls/ Engineering Controls (US Inst Control/US Eng Control) Within 0.50 Miles
- Emergency Response Notification System for Spills (ERNS), Target Property Only
- US Brownfields Within 0.50 Miles

STATE OF CALIFORNIA AND LOCAL GOVERERNMENT SOURCES

- Response Within 1.0 Mile
- EnviroStor Within 1.0 Mile

- California/Tribal Landfills and/or Solid Waste (SWF/LF) Within 0.50 Miles
- California/Tribal Cleanup Program Site-Spills, Leaks, Investigations and Cleanups (CPS-SLIC) Within 0.50 Miles
- California/Tribal Leaking Underground Storage Tanks (LUST) Within 0.50 Miles
- California/Tribal Hazardous Substance Storage Containers (UST/AST) Within 0.25 Miles
- California/Tribal EPA Voluntary Cleanup Program (VCP) Within 0.50 Miles
- Local Landfill and Solid Waste Disposal Sites (Debris Region 9, ODI, WMUDS/SWAT, SWRCY) Within 0.50 Miles
- Local Hazardous Waste and Contaminated Sites (US CDL, Historic Cal-Sites, SCH, Toxic Pts, CDL, US Historic CDL) Within Various Radii
- Local Underground Storage Tanks (CA FID UST, Historic UST, SWEEPS UST) Within 0.25 Miles
- Environmental Liens (LIENS) for Subject Property Only
- Deed Restricted Sites (DEED) Within 0.50 Miles
- Emergency Release Reports (HMIRS, CHMIRS, LDS, MCS) for Subject Property Only

The environmental database report is included in Appendix D.

SUBJECT PROPERTY The Subject Property is not posted onto databases.

ADJOINING PROPERTY POSTINGS One of the adjoining properties is posted onto databases.

• One of the adjoining properties to the north, at 1111 Soscol Ferry Road, is posted onto the LUST list. The occupant is shown to be All American Mini Storage. The LUST posting does not include information on the media affected or on the nature of contaminate. The posting does state that the LUST cased has been closed, but no date is given. The source is given as the California State Water Resources Control Board, but the State Water Resources Control Board's GeoTracker database does not include this address as a LUST site. In that the LUST case has been closed, it is not likely the unauthorized release on this site would have affected the environmental condition of the Subject Property.

<u>NEARBY PROPERTY POSTINGS</u> No sites within 0.125 miles of the Subject Property are posted onto databases.

<u>OTHER PROPERTIES</u> Given the fact that the Subject Property is located in a sparsely developed area of residential and equestrian properties, it is to be expected that few sites would be posted onto the databases.

- A site shown to be 0.26 miles to the northeast, somewhere on Soscol Ferry Road, is posted onto the LUST list. The occupant is shown to be Napa American Canyon Joint Waste [sic]. The LUST posting states that groundwater was affected by an unauthorized release of gasoline. The Status is given as "Completed Case Closed" as of November 2, 1993. In that the LUST case has been closed, it is not likely the unauthorized release on this site would have affected the environmental condition of the Subject Property. This site may have been the NapaSan water treatment plant which is located to the southwest at 1515 Soscol Ferry Road.
- A site 0.99 miles to the to the northeast, at 7411 Napa-Vallejo Highway, is posted onto the EnviroStor list. This occupant is shown to be Nova Group, Inc. The EnviroStor posting states that the occupant is required to obtain a tiered permit from the State of California Department of Toxic Substance Control. In that the posting does not indicate that any spills or leaks have occurred, it is unlikely that the activities on this site would have affected the environmental condition of the Subject Property.

There is no known regional groundwater impact in the area.

4.1.2 State of California Department of Oil, Gas and Geothermal Resources (DOGGR)

The State of California Department of Conservation Division of Oil, Gas and Geothermal Resources (DOGGR) maintains maps that show the exact location of oil wells located in the state. The DOGGR Well Finder online mapping service was searched for oil wells in the area. No oil wells were shown to have been located on, near or within one mile of the Subject Property.

4.1.3 State of California Department of Toxic Substance Control (DTSC)

The State of California Department of Toxic Substance Control (DTSC) is the agency that tracks sites on which there have been placed <u>deed restrictions</u> and <u>land use restrictions</u>. The DTSC web site for deed restricted sites and for land use restriction sites was searched. Neither the Subject Property nor any of the adjoining properties were included on these lists.

4.2 Regional Source

4.2.1 Regional Water Quality Control Board

The Regional Water Quality Control Board, San Francisco Bay Region (SFBRWQCB), maintains a list of sites with leaking underground storage tanks (LUST) and sites on which there have been spills, leaks, investigations and cleanups (SLIC). The SFBRWQCB web site's GeoTracker database was searched. The Subject Property was not found on the LUST list or the SLIC list.

4.3 County Sources

4.3.1 Napa County Planning, Building & Environmental Services Department

In Napa County, the Planning, Building & Environmental Services Department is the repository of many items pertaining to the environment for the Subject Property. The PBESD is responsible for inspecting facilities that use or store hazardous materials, for issuing permits for the installation and removal of USTs, for supervising some remedial activities in the county, and investigating spills, leaks, unauthorized releases or illegal dumping of hazardous materials/hazardous wastes. The PBESD website included a parcel search form. The Subject Property assessor's parcel number were entered into the search form, and the PBESD had no records. The PBESD had no records for the adjoining property to the north (the online records only date back to 1991).

The PBESD also deals with permit applications for properties in unincorporated areas of Napa County. No permits were found for the Subject Property's assessor's parcel number.

5 SUBJECT PROPERTY INSPECTION

The Subject Property was inspected on July 9, 2019 by Chris Hayden, EP. The purpose of the site visit is to seek out and to report on visible environmental concerns, or to note use and storage of hazardous materials which could affect the environment condition of the Subject Property.

5.1 Use and Storage of Hazardous Materials at the Subject Property

The Subject Property consists of an vineyard and access road. On the day of the inspection, no use of hazardous materials were observed on the site, as can be seen in Photographs 1 - 10 in Appendix C. On the west side of the access road, containers were observed, as can be seen in Photograph 2. They were not labeled, and the contents of these containers could not be determined. There were also bee hives; apparently non-operating vehicles and equipment; and a small wood mill located along the access road. In the covered storage area, two (2) 2.5 gallon containers of hydraulic oil, fuel containers, small containers of oil additives and spray cans of lubricant and paint were observed, as can be seen in Photograph 10. Also observed in this area was a cargo container in which sacks of sulfur and quart containers of fungicide were located. None of the containers were leaking, and no evidence of significant past leaks were observed.

5.2 Indications of PCBs

There is no indication that polychlorinated biphenyls (PCBs) were used or stored at the Subject Property. No transformers were observed on the site. Transformers in the area would be the property of Pacific Gas & Electric.

5.3 Indications of Solid Waste Disposal

Solid wastes are not currently generated on the Subject Property. Solid wastes generated in the City of Napa are placed into dumpsters or containers that are provided and serviced by Napa Recycling &Waste Services.

5.4 Indications of Hazardous Waste Disposal

Hazardous wastes accumulation was not observed on the Subject Property on the day of the inspection. No documentation was found to indicate that hazardous wastes have been generated on the site in the past.

5.5 Indications of Asbestos Containing Materials (ACMs)

Other than a three-sided covered storage area located in the southwestern portion of the site, there are no structures on the Subject Property.

5.6 Indications of Vapor Intrusion/Vapor Encroachment

Impacted soil or groundwater on a site may result in vapor intrusion; and impacted groundwater migrating towards a site may result in vapor encroachment. There is no indication that the soil or groundwater on the Subject Property has been impacted. There is one (1) LUST site shown to be within 0.25 miles of the Subject Property. On one of the adjoining properties to the north, 1111 Soscol Ferry Road, a LUST case was shown to have been closed, with no additional information available. Therefore, it is unlikely that vapor intrusion or vapor encroachment would be of concern for the Subject Property.

6 INTERVIEW

An important part of any Phase 1 is an interview with individuals having knowledge of the facilities and the operations at the property being assessed. For this ESA, Mr. Kimbal Giles, the owner of the Subject Property, provided access to and answered questions about the current and past uses of the site. Mr. Giles stated that he had been growing grapes on this land for many years. He stated that he doesn't use pesticides or herbicides on the vineyards. Mr. Giles stated that his major concern in a massive flock of starlings that comes up to the valley every year. His protection against the starlings is to put a net over the vines to prevent the birds from getting to the grapes. Mr. Giles was asked about the activities, containers, vehicles and equipment along the side of the access road. He stated that the bee hives belong to a friend, as does the small wood mill. The containers, vehicles and equipment are all going to be taken off-site before the sale closes, according to Mr. Giles. The two travel trailers were also going to be removed from the Subject Property.

7 FINDINGS AND CONCLUSIONS

Prior to arriving at these conclusions, the following tasks were completed:

- The Subject Property was inspected.
- The surrounding properties were observed.
- Historic aerial photographs were obtained and examined.
- Information was requested from various governmental and regulatory agencies for environmental information pertaining to the Subject Property.
- The databases from local, tribal, state and federal regulatory agencies were examined.
- Kimbal Giles, the owner of the Subject Property, was questioned.

Findings included the following:

- The aerial photographs from 1948 to 1993 showed the Subject Property to be undeveloped and likely used in agricultural production or as pasture land.
- The 2005 and 2014 aerial photographs showed a vineyard on the Subject Property.
- The Subject Property consists of a vineyard and an access road.
- The Subject Property is not posted onto any the environmental databases searched in Section 4.1.
- No use of hazardous materials were observed on the Subject Property on the day of the inspection.
- Storage of small quantities of hazardous materials were observed on the Subject Property on the day of the inspection.
- One of the adjoining properties to the north, at 1111 Soscol Ferry Road, was included onto the LUST list. The posting information showed only that this LUST case had been closed.

The Environmental Site Assessment, was performed in conformance with HEI Corporation has performed a Phase 1 Environmental Site Assessment in conformance with the scope and limitations of ASTM Practice E 1527-13 (and Final Rule 40 CFR Part 312 et seq.) on the vineyard and access road to south of Soscol Ferry Road in an unincorporated area outside the City of Napa in Napa County, California. Any exceptions to, or deletions from, this practice are discussed in Section 2.6 of this report. This assessment has revealed no evidence of recognized environmental conditions in connection with the Subject Property.

APPENDIX A LIMITATIONS

LIMITATIONS

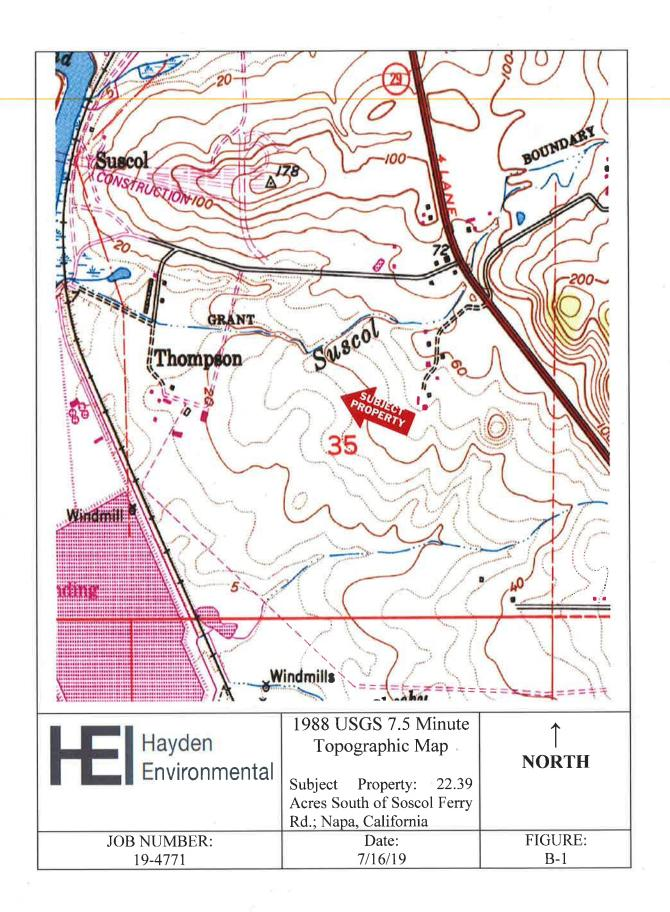
The services described in this report were performed consistent with generally accepted consulting principles and practices. No other warranty, expressed or implied, is made. These services were performed consistent with our agreement with the Client. This report is solely for the use and information of the Client unless otherwise noted. Any reliance on this report by a third party is at such party's sole risk.

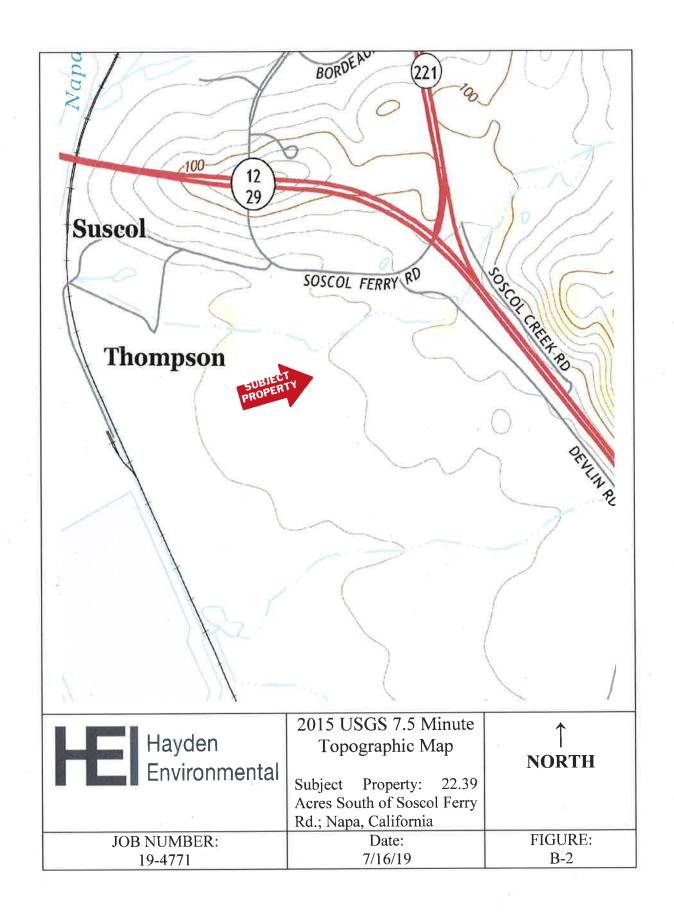
Opinions and recommendations contained in this report apply to conditions existing when services were performed and are intended only for the Client, purposes, locations, time frames, and project parameters indicated. We are not responsible for the impacts of any changes in environmental standards, practices, or regulations subsequent to the performance of services. We do not warrant the accuracy of information supplied by others.

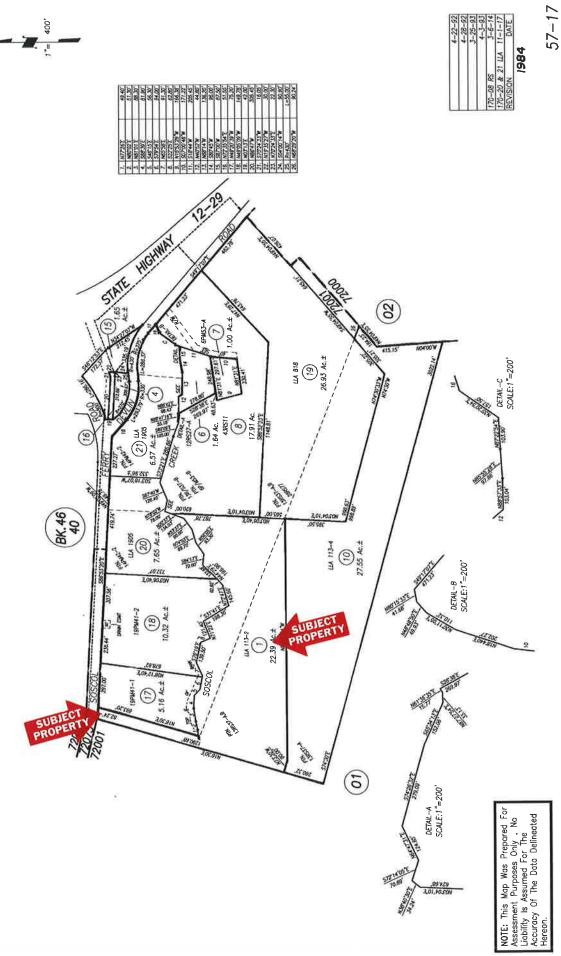
The purpose of an environmental assessment is to reasonable evaluate the potential for or actual impact of past and current practices on the Subject Property. In performing an environmental assessment, it is understood that a balance must be struck between a reasonable inquiry into the environmental issues and an exhaustive analysis of each conceivable issue of potential concern. The following paragraph discuss the assumptions and parameters under which such an opinion is rendered.

No investigation is thorough enough to exclude the presence of hazardous materials at a given site. If hazardous conditions have not been identified during the assessment, such a finding should not therefore be construed as a guarantee of the absence of such materials on the site, but rather as the services performed within the scope, limitations, and cost of the work performed. Environmental conditions may exist on the Subject Property that cannot be identified by visual observation.

APPENDIX B 1988 AND 2015 USGS MAPS / ASSESSOR'S PARCEL MAP







57-17

Tax Area Code **72001**

PTN. SEC 35, T.5N., R.4W. M.D.B.&M. COUNTY ASSESSOR'S PARCEL MAP


APPENDIX C

SUBJECT PROPERTY PHOTOGRAPHS 1948, 1968, 1993, 2005 AND 2014 AERIAL PHOTOGRAPHS

PHOTOGRAPHS



1. View of the Access Road on the Subject Property Looking South From Soscol Ferry Road



2. View of Containers Observed Along the Access Road Whose Contents Were Not Determined



3. View of the Access Road Looking North Showing Trucks and an Outhouse



4. View of the Vineyard in the Northwestern Portion of the Subject Property Looking Southeast



5. View of the Vineyard in the Northwestern Portion of the Subject Property

Looking Northwest



6. View of an Area in the Northwestern Portion of the Subject Property Which Had Been Cleared of Vines



7. View of the Vineyard in the Southern Portion of the Subject Property Looking
Northeast



8. View of the Vineyard in the Southeastern Portion of the Subject Property

Looking Southwest



9. View of the Vineyard in the Southeastern Portion of the Subject Property

Looking Northwest



10. View of Containers of Hazardous Materials in the Covered Storage Area in the Southwestern Portion of the Subject Property



Hayden Environmental	1948 AERIAL PHOTOGRAPH Subject Property: 22.39 Acres South of Soscol Ferry Rd.; Napa, California	↑ NORTH
JOB NUMBER:	Date:	FIGURE:
19-4771	7/16/19	C-1



Hayden Environmental	PHOTOGRAPH Subject Property: 22.39 Acres South of Soscol Ferry Rd.; Napa, California	↑ NORTH
JOB NUMBER:	Date:	FIGURE:
19-4771	7/16/19	C-2



Hayden Environmental	1993 AERIAL PHOTOGRAPH Subject Property: 22.39 Acres South of Soscol Ferry Rd.; Napa, California	↑ NORTH
JOB NUMBER:	Date:	FIGURE:
19-4771	7/16/19	C-3



Hayden Environmental	2005 AERIAL PHOTOGRAPH Subject Property: 22.39 Acres South of Soscol Ferry Rd.; Napa, California	↑ NORTH
JOB NUMBER:	Date:	FIGURE:
19-4771	7/16/19	C-4



Hayden Environmental	2014 AERIAL PHOTOGRAPH Subject Property: 22.39 Acres South of Soscol Ferry Rd.; Napa, California	↑ NORTH
JOB NUMBER:	Date:	FIGURE:
19-4771	7/16/19	C-5

APPENDIX D REGULATORY AGENCIES DATABASE REPORT

Napa Project

Not Reported Napa, CA 94558

Inquiry Number: 05712925.2r

July 11, 2019

FirstSearch Report



6 Armstrong Road, 4th floor Shelton, CT 06484 Toll Free: 800,352.0050 www.edrnet.com

Search Summary Report

TARGET SITE

NOT REPORTED NAPA, CA 94558

Category	Sel	Site	1/8	1/4	1/2	> 1/2	ZIP	TOTALS
NPL	Υ	0	0	0	0	0	0	0
NPL Delisted	Υ	0	0	0	0	0	0	0
CERCLIS	Υ	0	0	0	0	(2)	0	0
NFRAP	Υ	0	0	0	0	988	1	1
RCRA COR ACT	Υ	0	0	0	0	0	0	0
RCRA TSD	Υ	0	0	0	0	980	0	0
RCRA GEN	Υ	0	0	0	787	2 0 00	0	0
Federal IC / EC	Υ	0	0	0	0	S 10 77	0	0
ERNS	Υ	0	-	*	987	: * /:	0	0
State/Tribal NPL	Υ	0	0	0	0	0	0	0
State/Tribal CERCLIS	Υ	0	0	0	0	1	0	1
State/Tribal SWL	Υ	0	0	0	0	(8)	0	0
State/Tribal LTANKS	Υ	0	0	0	3	3 8 3	0	3
State/Tribal Tanks	Υ	0	-	*	(#)	(#)	0	0
State/Tribal VCP	Υ	0	0	0	0	383	0	0
US Brownfields	Υ	0	0	0	0	(**	0	0
Other SWF	Υ	0	0	0	0	(€)	0	0
Other Haz Sites	Υ	0	0	0	90		0	0
Other Tanks	Υ	0	0	0		200	0	0
Local Land Records	Υ	0	0	0	0	300	0	0
Spills	Υ	0	-		*		0	0
Other	Υ	0	0	0		3.0	1	1
				10				
	- Totals	- 0	0	0	3	1	2	6

Disclaimer - Copyright and Trademark Notice

This Report contains certain information obtained from a variety of public and other sources reasonably available to Environmental Data Resources, Inc. It cannot be concluded from this Report that coverage information for the target and surrounding properties does not exist from other sources. No WARRANTY EXPRESSED OR IMPLIED, IS MADE WHATSOEVER IN CONNECTION WITH THIS REPORT. ENVIRONMENTAL DATA RESOURCES, INC. SPECIFICALLY DISCLAIMS THE MAKING OF ANY SUCH WARRANTIES, INCLUDING WITHOUT LIMITATION, MERCHANTABILITY OR FITNESS FOR A PARTICULAR USE OR PURPOSE. ALL RISK IS ASSUMED BY THE USER. IN NO EVENT SHALL ENVIRONMENTAL DATA RESOURCES, INC. BE LIABLE TO ANYONE, WHETHER ARISING OUT OF ERRORS OR OMISSIONS, NEGLIGENCE, ACCIDENT OR ANY OTHER CAUSE, FOR ANY LOSS OF DAMAGE, INCLUDING, WITHOUT LIMITATION, SPECIAL, INCIDENTAL, CONSEQUENTIAL, OR EXEMPLARY DAMAGES. ANY LIABILITY ON THE PART OF ENVIRONMENTAL DATA RESOURCES, INC. IS STRICTLY LIMITED TO A REFUND OF THE AMOUNT PAID FOR THIS REPORT. Purchaser accepts this Report "AS IS". Any analyses, estimates, ratings, environmental risk levels or risk codes provided in this Report are provided for illustrative purposes only, and are not intended to provide, nor should they be interpreted as providing any facts regarding, or prediction or forecast of, any environmental risk for any property. Only a Phase I Environmental Site Assessment performed by an environmental professional can provide information regarding the environmental risk for any property. Additionally, the information provided in this Report is not to be construed as legal advice.

Copyright 2019 by Environmental Data Resources, Inc. All rights reserved. Reproduction in any media or format, in whole or in part, of any report or map of Environmental Data Resources, Inc., or its affiliates, is prohibited without prior written permission.

EDR and its logos (including Sanborn and Sanborn Map) are trademarks of Environmental Data Resources, Inc. or its affiliates. All other trademarks used herein are the property of their respective owners.

Search Summary Report

TARGET SITE:

NOT REPORTED NAPA, CA 94558

Category	Database	Update	Radius	Site	1/8	1/4	1/2	> 1/2	ZIP	TOTALS
NPL	NPL	04/11/2019	1.000	0	0	0	0	0	0	0
	Proposed NPL	04/11/2019	1.000	0	0	0	0	0	0	0
NPL Delisted	Delisted NPL	04/11/2019	1.000	0	0	0	0	0	0	0
CERCLIS	SEMS	04/11/2019	0.500	0	0	0	0	N=	0	0
NFRAP	SEMS-ARCHIVE	04/11/2019	0.500	0	0	0	0		1	1
RCRA COR ACT	CORRACTS	03/25/2019	1.000	0	0	0	0	0	0	0
RCRA TSD	RCRA-TSDF	03/25/2019	0.500	0	0	0	0	c#	0	0
RCRA GEN	RCRA-LQG	03/25/2019	0.250	0	0	0	o =):	.es	0	0
	RCRA-SQG	03/25/2019	0.250	0	0	0	3000	-	0	0
	RCRA-CESQG	03/25/2019	0.250	0	0	0	-	-	0	0
Federal IC / EC	US ENG CONTROLS	01/31/2019	0.500	0	0	0	0		0	0
	US INST CONTROL	01/31/2019	0.500	0	0	0	0	5	0	0
ERNS	ERNS	03/25/2019	TP	0	-	-	<u>(3)</u>	Ē	0	0
State/Tribal NPL	RESPONSE	04/29/2019	1.000	0	0	0	0	0	0	0
State/Tribal CERCLIS	ENVIROSTOR	04/29/2019	1.000	0	0	0	0	1	0	1
State/Tribal SWL	SWF/LF	02/11/2019	0.500	0	0	0	0	π:	0	0
State/Tribal LTANKS	LUST	12/10/2018	0.500	0	0	0	3	=	0	3
	INDIAN LUST	10/13/2018	0.500	0	0	0	0	-	0	0
	CPS-SLIC	12/10/2018	0.500	0	0	0	0	Ē	0	0
State/Tribal Tanks	UST	12/10/2018	TP	0		=	2	2	0	0
	AST	07/06/2016	TP	0		#		<u>~</u>	0	0
	INDIAN UST	10/03/2018	0.250	0	0	0	•	=	0	0
State/Tribal VCP	VCP	04/29/2019	0.500	0	0	0	0	2	0	0
US Brownfields	US BROWNFIELDS	12/17/2018	0.500	0	0	0	0	*	0	0

Search Summary Report

TARGET SITE:

NOT REPORTED NAPA, CA 94558

Category	Database	Update	Radius	Site	1/8	1/4	1/2	> 1/2	ZIP	TOTALS
Other SWF	WMUDS/SWAT	04/01/2000	0.500	0	0	0	0		0	0
Other Haz Sites	SCH	04/29/2019	0.250	0	0	0	-	106	0	0
	US CDL	02/24/2019	TP	0	*	::	•	(*)	0	0
Other Tanks	SWEEPS UST	06/01/1994	0.250	0	0	0	-	=	0	0
Local Land Records	DEED	03/04/2019	0.500	0	0	0	0	ĕ	0	0
Spills	HMIRS	03/25/2019	TP	0	1 <u>2</u> 0	프	-	2	0	0
	CHMIRS	10/24/2018	TP	0	34 0	<u>=</u>	*	<u>u</u>	0	0
Other	RCRA NonGen / NLR	03/25/2019	0.250	0	0	0	:)#6	×	0	0
	TSCA	12/31/2016	TP	0	-	¥	-	-	0	0
	TRIS	12/31/2016	TP	0	34.0	-	-	×	0	0
	SSTS	12/31/2009	TP	0	242	-		¥	0	0
	RAATS	04/17/1995	TP	0	(#C	-		-	0	0
	PRP	04/11/2019	TP	0	-	-	-	*	0	0
	PADS	03/20/2019	TP	0	300	¥	-	*	0	0
	ICIS	11/18/2016	TP	0	; = 0	×		*	0	0
	FTTS	04/09/2009	TP	0	-	-		=	0	0
	MLTS	08/30/2016	TP	0	1	-		-	0	0
	RADINFO	04/02/2019	TP	0	-	-	-	*	0	0
	INDIAN RESERV	12/31/2014	1.000	0	0	0	0	0	0	0
	LEAD SMELTERS	04/11/2019	TP	0	-	-	· -	2	0	0
	US AIRS	10/12/2016	TP	0	-	-		-	0	0
	FINDS	02/15/2019	TP	0	227	-		-	1	1
	CUPA Listings		0.125	0	0	=	-	-	0	0
	HAZNET	12/31/2017	TP	0	-	4	-	(4):	0	0
	UIC GEO	12/10/2018	TP	0	:=:	(a)		-	0	0
	WDS	06/19/2007	TP	0	72	14 to		==0);	0	0
	MILITARY PRIV SITES		TP	0	-	-		(=).	0	0
	PROJECT	12/10/2018	TP	0		-	¥.	-	0	0
	CIWQS	03/05/2019	TP	0	174E	347	2	F=3	0	0
	NON-CASE INFO	12/10/2018	TP	0	74	5 4 5	-	:•::i	0	0
	OTHER OIL GAS	12/10/2018	TP	0	7.2	-			0	0
	PROD WATER PONDS		TP	0		•	e e	3 € 1	0	0
	SAMPLING POINT WELL STIM PROJ	12/10/2018 12/10/2018	TP TP	0 0	-	-	2		0 0	0 0
	- Totals			0	0	0	3	1	2	6

Site Information Report

Request Date:

JULY 11, 2019

Search Type:

COORD

Request Name:

CHRIS HAYDEN

Job Number:

NA

Target Site:

NOT REPORTED

NAPA, CA 94558

Site Location

Degrees (Decimal)

Degrees (Min/Sec)

UTMs

Longitude:

122.275457

122.2754570 - 122° 16' 31.64"

Easting: 563409.0

Latitude:

38.237746

38.2377460 - 38° 14' 15.88"

Northing: 4232236.0

Elevation:

33 ft. above sea level

Zone 10 Zone:

Demographics

Sites:

4

Non-Geocoded: 2

RADON

Federal EPA Radon Zone for NAPA County: 3

Note: Zone 1 indoor average level > 4 pCi/L.

: Zone 2 indoor average level >= 2 pCi/L and <= 4 pCi/L.

: Zone 3 indoor average level < 2 pCi/L.

Population: N/A

Federal Area Radon Information for Zip Code: 94558

Number of sites tested: 17

Area

Basement

Average Activity

Not Reported

% <4 pCi/L

% 4-20 pCi/L

% >20 pCi/L

Living Area - 1st Floor Living Area - 2nd Floor 1.324 pCi/L Not Reported

Not Reported Not Reported 12% Not Reported Not Reported 0% Not Reported Not Reported

Federal Area Radon Information for NAPA COUNTY, CA

Number of sites tested: 27

Area

Average Activity

% <4 pCi/L

% 4-20 pCi/L

% >20 pCi/L

Living Area - 1st Floor

0.937 pCi/L

93%

7%

0%

Living Area - 2nd Floor

Not Reported

Not Reported

Not Reported

Not Reported

2.800 pCi/L 100%

0%

Basement

0%

Site Information Report

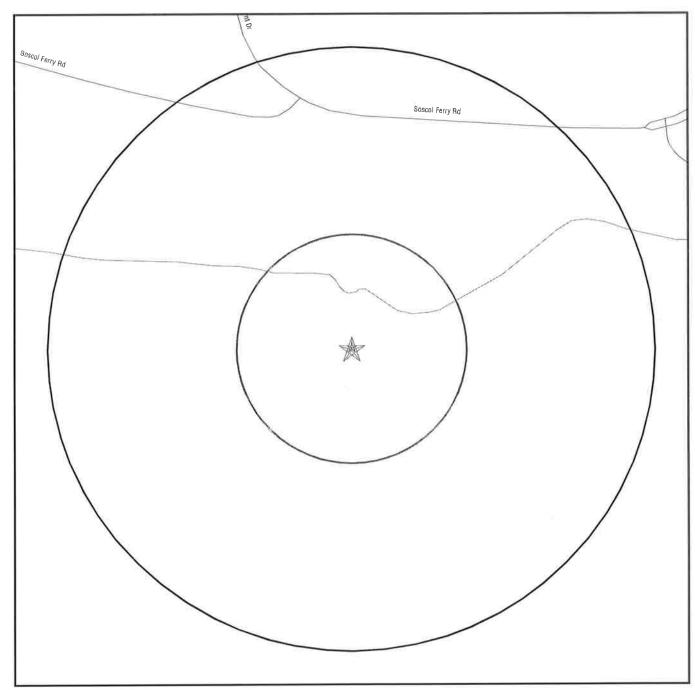
DON							
	State Database: CA Radon						
	Radon Test R						
	Zipcode	Num Tests	> 4 pCi/L				
	94558	82	9				

Environmental FirstSearch 0.25 Mile Radius

0.25 Mile Radius Non ASTM Map, Spills, FINDS



NOT REPORTED NAPA, CA 94558



Black Rings Represent Qtr. Mile Radius; Red Ring Represents 500 ft. Radius

- Target Property (Latitude: 38.237746 Longitude: 122.275457)
- Identified Sites

[3-] II

Indian Reservations BIA

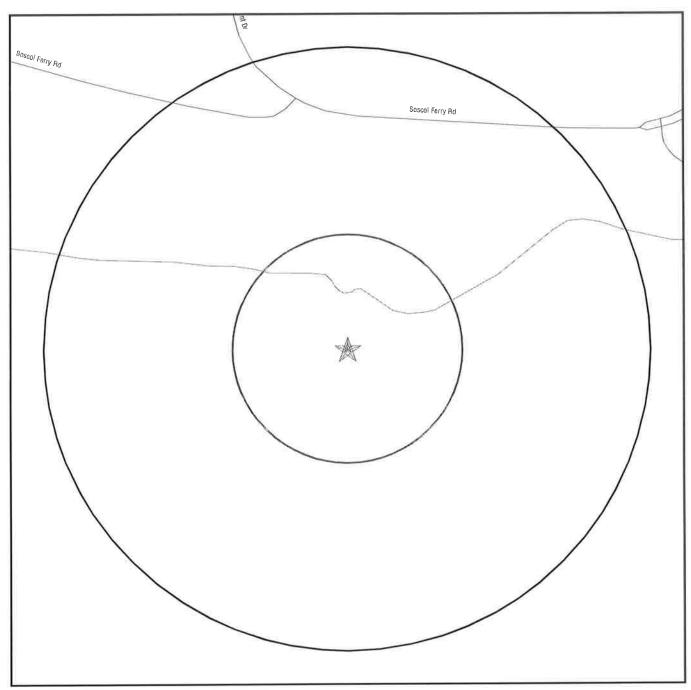
Sensitive Receptors

3

Environmental FirstSearch
0.25 Mile Radius
ASTM MAP: RCRAGEN, ERNS, UST, FED IC/EC, METH LABS



NOT REPORTED NAPA, CA 94558



Black Rings Represent Qtr. Mile Radius; Red Ring Represents 500 ft. Radius

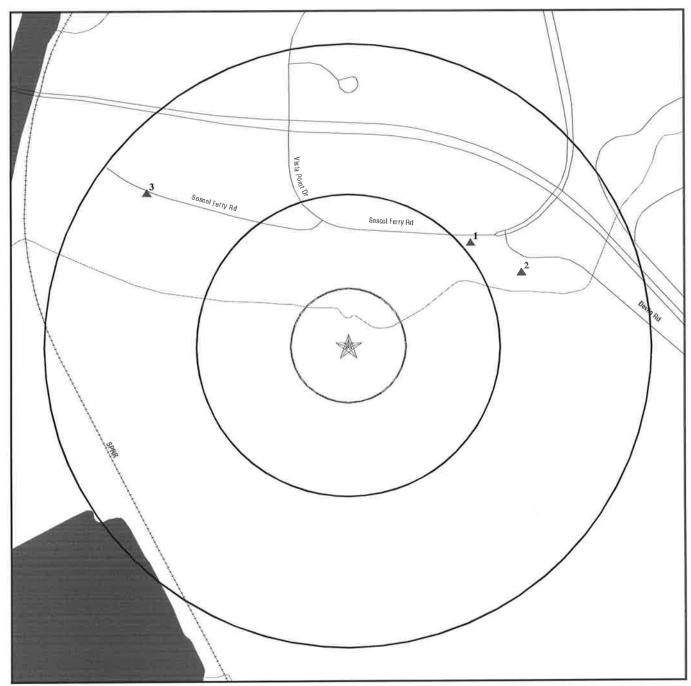
- Target Property (Latitude: 38.237746 Longitude: 122.275457)
- **Identified Sites**

Indian Reservations BIA

Environmental FirstSearch
0.500 Mile Radius
ASTM MAP: CERCLIS, RCRATSD, LUST, SWL



NOT REPORTED NAPA, CA 94558



Black Rings Represent Qtr. Mile Radius; Red Ring Represents 500 ft. Radius

Target Property (Latitude: 38.237746 Longitude: 122.275457)

Identified Sites

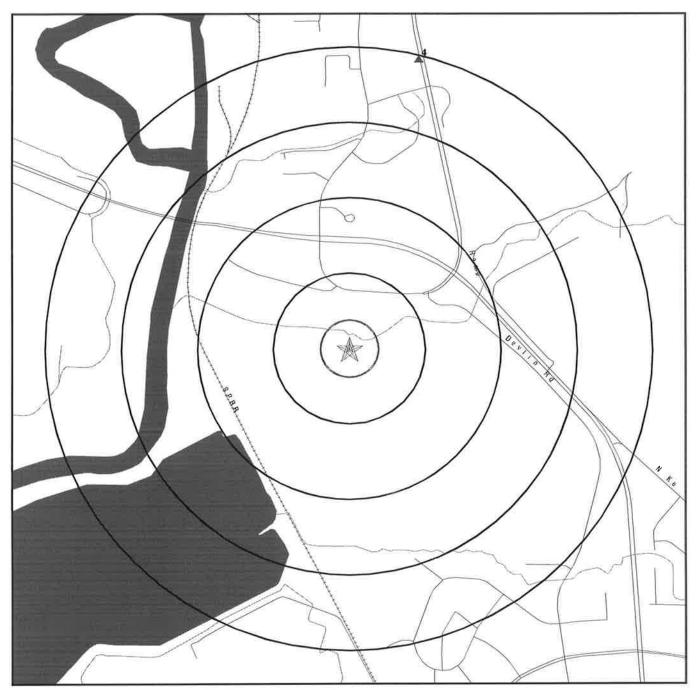
Indian Reservations BIA

Environmental FirstSearch 1.000 Mile Radius

ASTM MAP: NPL, RCRACOR, STATES Sites



NOT REPORTED NAPA, CA 94558



Black Rings Represent Qtr. Mile Radius; Red Ring Represents 500 ft. Radius

Target Property (Latitude: 38.237746 Longitude: 122.275457)

Identified Sites

Indian Reservations BIA

Target Site Summary Report

Target Property:

NOT REPORTED

NAPA, CA 94558

JOB:

NA

TOTAL:

6

GEOCODED: 4

NON GEOCODED: 2

DB Type Map ID

--ID/Status

Site Name

Address

Dist/Dir

ElevDiff

Page No.

No sites found for target address

Sites Summary Report

Target Property:

NOT REPORTED NAPA, CA 94558 JOB:

NA

TOTAL:

6 GEOCODED: 4

NON GEOCODED: 2

Map ID	DB Type ID/Status	Site Name	Address	Dist/Dir	ElevDiff	Page No.
1	LUSTCase ClosedCompleted - Case28-0111T060550010311/2/1993	NAPA AMERICAN CANYON JOINT WAS	UNKNOWN SOSCOL FERRY RD NAPA, CA 94558	0.26 NE	+ 19	1
2	LUST Closed 248262	ALL AMERICAN MINI STORAGE	1111 SOSCOL FERRY RD NAPA, CA 94558	0.31 ENE	+ 21	3
3	LUST Closed 248594	GROUND FIXED TILT ARRAY	1515 SOSCOL FERRY ROAD NAPA, CA 94558	0.42 NW	+ 3	4
4	ENVIROSTOR 71002524 Inactive - Needs E	NOVA GROUP, INC.	7411 NAPA-VALLEJO HIGHWAY NAPA, CA 94558	0.99 NNE	+ 0	5

Sites Summary Report

Target Property:

NOT REPORTED NAPA, CA 94558

JOB: NA

TOTAL: 6

GEOCODED: 4

NON GEOCODED: 2

Map ID	DB TypeID/Status	Site Name	Address	Dist/Dir	ElevDiff	Page No.
	SEMS-ARCHIVE	NAPA PIPE CORP	NAPA VALLEJO HWY NAPA, CA 94558	NON GC	N/A	N/A
	FINDS	NAPA CNTY M.A.DAQ PESTICIDES	NOT APPLICABLE NAPA, CA. 94559	NON GC	N/A	N/A

Target Property:

NOT REPORTED NAPA, CA 94558 JOB:

NA

LUST

EDR ID:

\$106162514

DIST/DIR:

0.265 NE

ELEVATION:

52

MAP ID: 1

NAME:

NAPA AMERICAN CANYON JOINT WASTE

ADDRESS: UNKNOWN SOSCOL FERRY RD

NAPA, CA 94558

Rev:

12/10/2018

ID/Status: Case Closed ID/Status: Completed - Case Closed

ID/Status: 28-0111

ID/Status: T0605500103 ID/Status: 11/2/1993

SOURCE: CA State Water Resources Control Board

LUST:

Name: NAPA AMERICAN CANYON JOINT WASTE

Address: UNKNOWN SOSCOL FERRY RD

City, State, Zip: NAPA, CA 94558 Lead Agency: NAPA COUNTY Case Type: LUST Cleanup Site

Geo Track: http://geotracker.waterboards.ca.gov/profile_report.asp?global_id=T0605500103

Global Id: T0605500103 Latitude: 38.240225 Longitude: -122.271738

Status: Completed - Case Closed

Status Date: 11/02/1993 Case Worker: ZZZ

RB Case Number: 28-0111 Local Agency: NAPA COUNTY File Location: Not reported Local Case Number: 0148

Potential Media Affect: Other Groundwater (uses other than drinking water)

Potential Contaminants of Concern: Gasoline

Site History: Not reported

LUST:

Global Id: T0605500103

Contact Type: Local Agency Caseworker Contact Name: UST CASE WORKER Organization Name: NAPA COUNTY Address: 1195 THIRD ST., ROOM 101 City: NAPA

Email: Not reported

Phone Number: 7072534269

LUST:

Global Id: T0605500103 Action Type: Other Date: 04/22/1988 Action: Leak Discovery

Global Id: T0605500103 Action Type: Other Date: 04/22/1988 Action: Leak Stopped

Global Id: T0605500103 Action Type: Other

- Continued on next page -

Target Property:

NOT REPORTED NAPA, CA 94558 JOB: NA

LUST

EDR ID:

S106162514

DIST/DIR:

0.265 NE

ELEVATION:

52

MAP ID: 1

NAME:

NAPA AMERICAN CANYON JOINT WASTE

ADDRESS: UNKNOWN SOSCOL FERRY RD

NAPA, CA 94558

Rev: 12/10/2018

ID/Status: Case Closed ID/Status: Completed - Case Closed

ID/Status: 28-0111

ID/Status: T0605500103 ID/Status: 11/2/1993

SOURCE: CA State Water Resources Control Board

Date: 07/21/1989 Action: Leak Reported

LUST:

Global Id: T0605500103

Status: Completed - Case Closed

Status Date: 11/02/1993

Global Id: T0605500103

Status: Open - Case Begin Date

Status Date: 03/31/1988

Global Id: T0605500103

Status: Open - Site Assessment

Status Date: 03/31/1988

Global Id: T0605500103

Status: Open - Site Assessment

Status Date: 05/01/1990

Global Id: T0605500103

Status: Open - Site Assessment

Status Date: 04/02/1991

LUST REG 2: Region: 2

Facility Id: 28-0111

Facility Status: Case Closed

Case Number: 0148

How Discovered: Tank Closure Leak Cause: Structure Failure Leak Source: Tank

Date Leak Confirmed: 3/31/1988

Oversight Program: LUST

Prelim. Site Assesment Wokplan Submitted: Not reported

Preliminary Site Assesment Began: 5/1/1990 Pollution Characterization Began: 4/2/1991

Pollution Remediation Plan Submitted: Not reported Date Remediation Action Underway: Not reported

Date Post Remedial Action Monitoring Began: Not reported

Target Property:

NOT REPORTED NAPA, CA 94558 JOB: NA

LUST

EDR ID:

S119102556

DIST/DIR:

0.310 ENE

ELEVATION:

54

MAP ID: 2

NAME:

ALL AMERICAN MINI STORAGE

ADDRESS: 1111 SOSCOL FERRY RD

NAPA, CA 94558

Rev:

12/10/2018

ID/Status: Closed ID/Status: 248262

SOURCE: CA State Water Resources Control Board

NAPA CO. LUST:

Name: ALL AMERICAN MINI STORAGE Address: 1111 SOSCOL FERRY RD City,State,Zip: NAPA, CA 94558 Permit ID: 248262

Status: Closed Permit Type: Non-LOP

District: 0

Target Property:

NOT REPORTED NAPA, CA 94558 JOB:

NA

LUST

EDR ID:

S113118723

DIST/DIR:

0.417 NW

ELEVATION:

36

MAP ID: 3

NAME:

GROUND FIXED TILT ARRAY

ADDRESS: 1515 SOSCOL FERRY ROAD

NAPA, CA 94558

NAPA

SOURCE: CA State Water Resources Control Board

Rev:

12/10/2018

ID/Status: Closed ID/Status: 248594

NAPA CO. LUST:

Name: NAPA SANITATION DISTRICT TREATMENT

Address: 1515 SOSCOL FERRY RD City, State, Zip: NAPA, CA 94558

Permit ID: 248594 Status: Closed Permit Type: Non-LOP

District: 0

Target Property:

NOT REPORTED NAPA, CA 94558 JOB: NA

ENVIROSTOR

EDR ID: S110494113

0.989 NNE DIST/DIR:

ELEVATION: 33 MAP ID: 4

NAME:

NOVA GROUP, INC.

Rev: 04/29/2019 ID/Status: 71002524

ADDRESS: 7411 NAPA-VALLEJO HIGHWAY

NAPA, CA 94558

ID/Status: Inactive - Needs Evaluation

NAPA

SOURCE: CA Department of Toxic Substances Control

ENVIROSTOR:

Name: NOVA GROUP, INC.

Address: 7411 NAPA-VALLEJO HIGHWAY

City, State, Zip: NAPA, CA 94558

Facility ID: 71002524

Status: Inactive - Needs Evaluation

Status Date: Not reported Site Code: Not reported Site Type: Tiered Permit

Site Type Detailed: Tiered Permit

Acres: Not reported

NPL: NO

Regulatory Agencies: NONE SPECIFIED Lead Agency: NONE SPECIFIED Program Manager: Not reported Supervisor: Not reported

Division Branch: Cleanup Berkeley

Assembly: 04 Senate: 03

Special Program: Not reported

Restricted Use: NO

Site Mgmt Reg: NONE SPECIFIED

Funding: Not reported Latitude: 38.23799 Longitude: -122.2696 APN: NONE SPECIFIED Past Use: NONE SPECIFIED Potential COC: NONE SPECIFIED Confirmed COC: NONE SPECIFIED Potential Description: NONE SPECIFIED

Alias Name: CAD066099219

Alias Type: EPA Identification Number

Alias Name: 110001161233 Alias Type: EPA (FRS #) Alias Name: 71002524

Alias Type: Envirostor ID Number

Completed Info:

Completed Area Name: Not reported Completed Sub Area Name: Not reported Completed Document Type: Not reported

Completed Date: Not reported Comments: Not reported

Future Area Name: Not reported

- Continued on next page -

Target Property:

NOT REPORTED NAPA, CA 94558 JOB: NA

ENVIROSTOR

EDR ID:

\$110494113

DIST/DIR:

0.989 NNE

MAP ID: 4

NAME:

NOVA GROUP, INC.

ADDRESS: 7411 NAPA-VALLEJO HIGHWAY

NAPA, CA 94558

NAPA

SOURCE: CA Department of Toxic Substances Control

Future Sub Area Name: Not reported Future Document Type: Not reported Future Due Date: Not reported Schedule Area Name: Not reported Schedule Sub Area Name: Not reported Schedule Document Type: Not reported Schedule Due Date: Not reported Schedule Revised Date: Not reported

33 **ELEVATION:**

> 04/29/2019 Rev:

ID/Status: 71002524