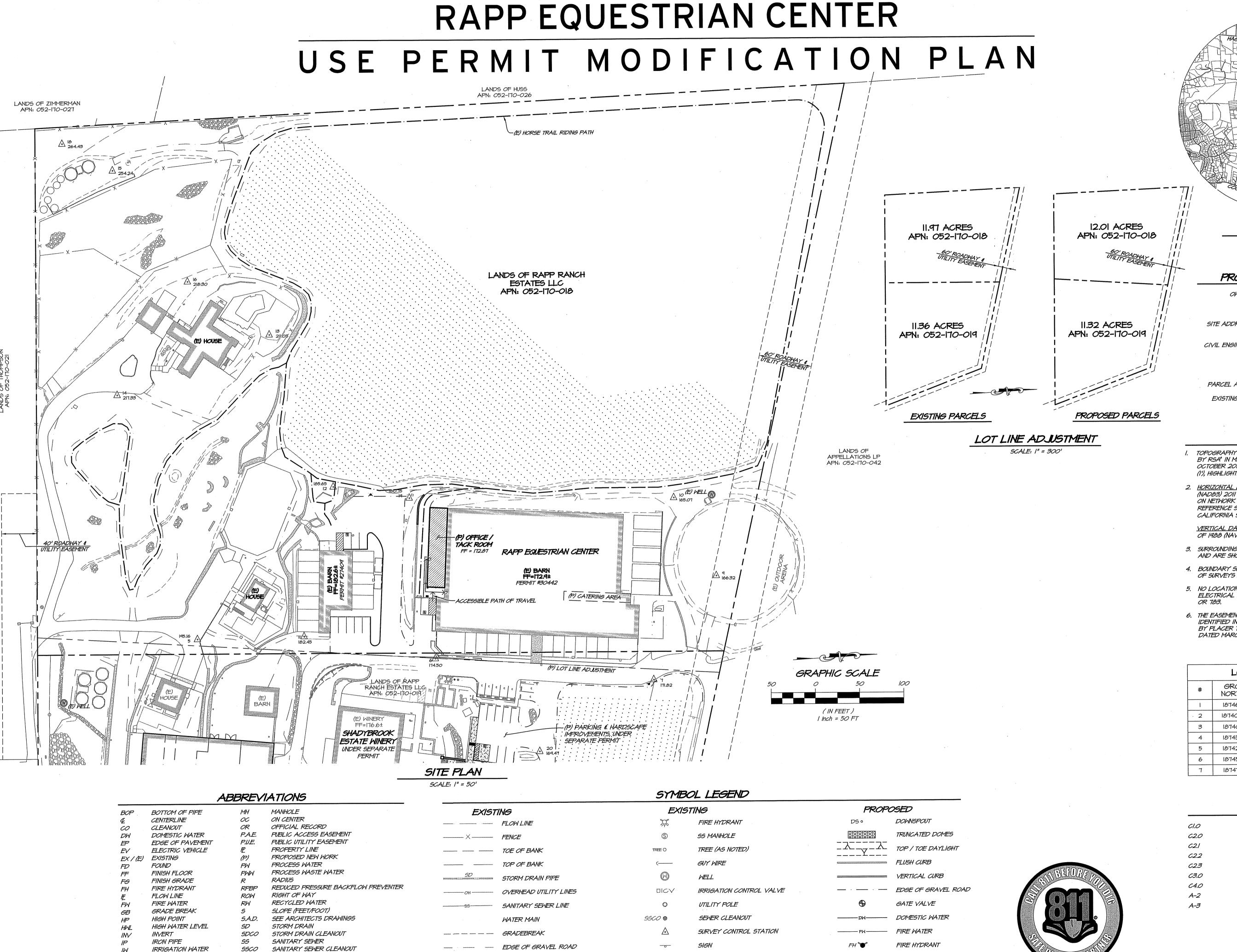
"B"

Proposed Project Plans



BUILDING OVERHEAD / SECOND STORY

LINEAL FEET/FOOT

LOW POINT

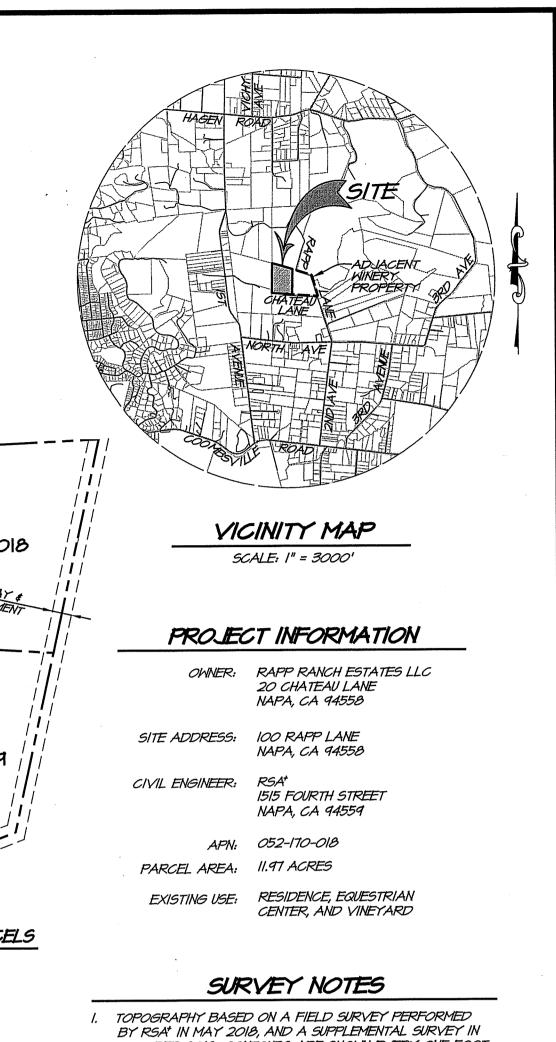
LOT LINE ADJUSTMENT

STA

SANITARY SEWER FORCE MAIN

STATION TOP OF PIPE


WATER METER



- OCTOBER 2018. CONTOURS ARE SHOWN EVERY ONE FOOT (I'), HIGHLIGHTED EVERY FIVE FEET (5').
- (NAD83) 2011 EPOCH BASED UPON G.P.S. OBSERVATIONS ON NETWORK UTILIZING CONTINUALLY OPERATING REFERENCE STATION (C.O.R.S.) INFORMATION FROM THE CALIFORNIA SPATIAL REFERENCE CENTER (C.S.R.C.).
- <u>VERTICAL DATUM:</u> NORTH AMERICAN VERTICAL DATUM OF 1988 (NAVD88).
- 3. SURROUNDING CONTOURS ARE FROM NAPA COUNTY GIS AND ARE SHOWN FOR REFERENCE ONLY.
- 4. BOUNDARY SHOWN IS RECORD INFORMATION PER BOOK IT OF SURVEYS AT PAGE 7, N.C.R.
- 5. NO LOCATION DESCRIBED FOR EASEMENT FOR ELECTRICAL FACILITIES GRANTED TO PGE, DOCUMENT 1756
- 6. THE EASEMENTS SHOWN AFFECTING THE PARCELS ARE AS IDENTIFIED IN THE PRELIMINARY TITLE REPORT PROVIDED BY PLACER TITLE COMPANY AS ORDER NUMBER P-263944 DATED MARCH 28, 2018

LOCAL SITE CONTROL				
#	GROUND NORTHING	GROUND EASTING	ELEVATION	
1	1874697.68	6490871.13	161.861	
. 2	1874000.42	6491104.73	144.68'	
3	1874061.30	6490435.17	2 2.50'	
4	1874335.86	6490509.72	179.82'	
5	1874253.40	6490260.15	195.16'	
6	1874520.55	6490299.43	174.50'	
7	1874765.44	6490339.82	171.82'	

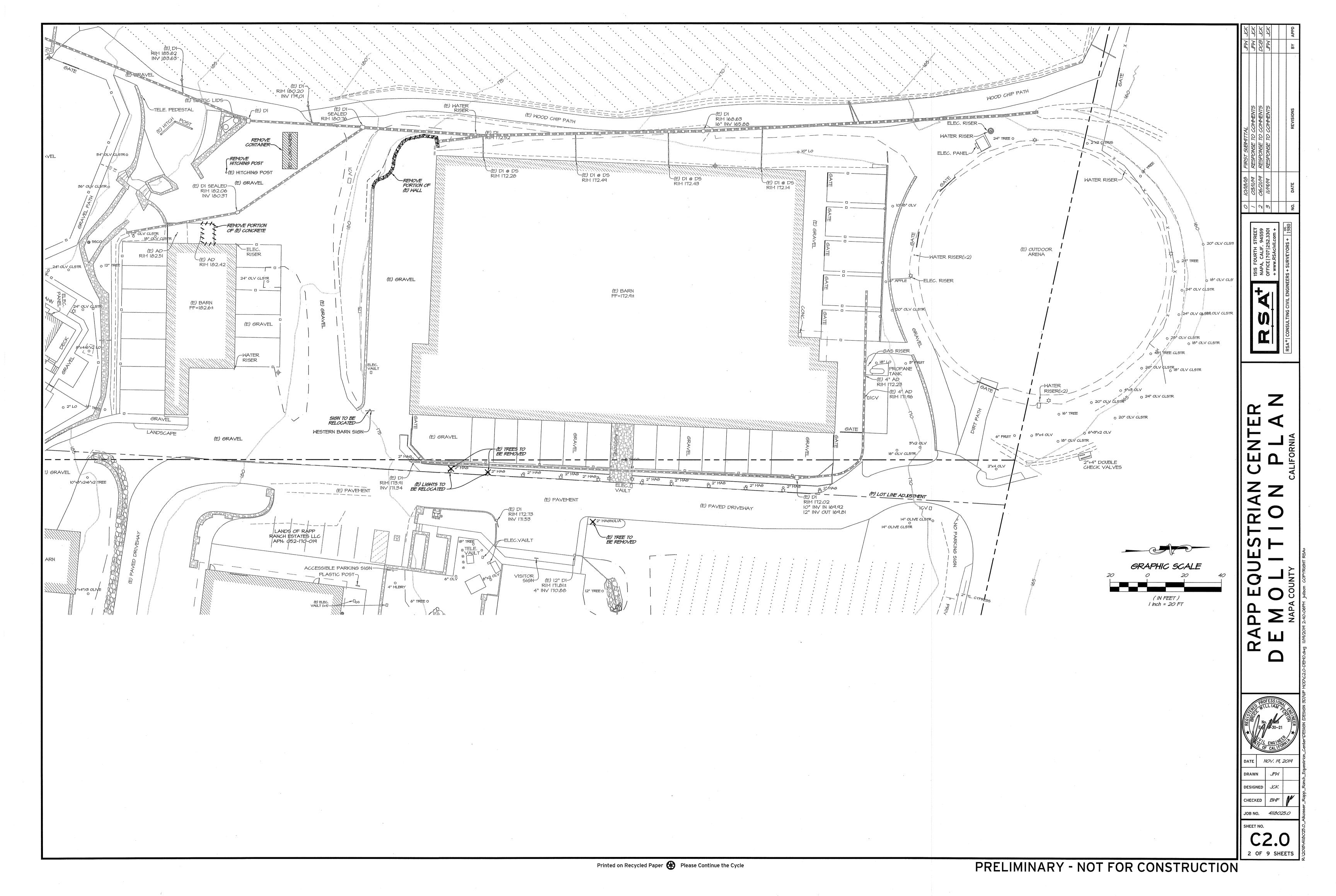
SHEET INDEX			
C1.0	COVER SHEET		
<i>C2.0</i>	DEMOLITION PLAN		
C2.1	LAYOUT PLAN		
C2.2	PARCELS INGRESS & EGRESS		
C2.3	GATE ELEVATION PLAN		
<i>C3.0</i>	GRADING PLAN		
C4.0	UTILITY PLAN		
A-2	ROOF PLAN		
A-3	FLOOR PLAN & ELEVATION		

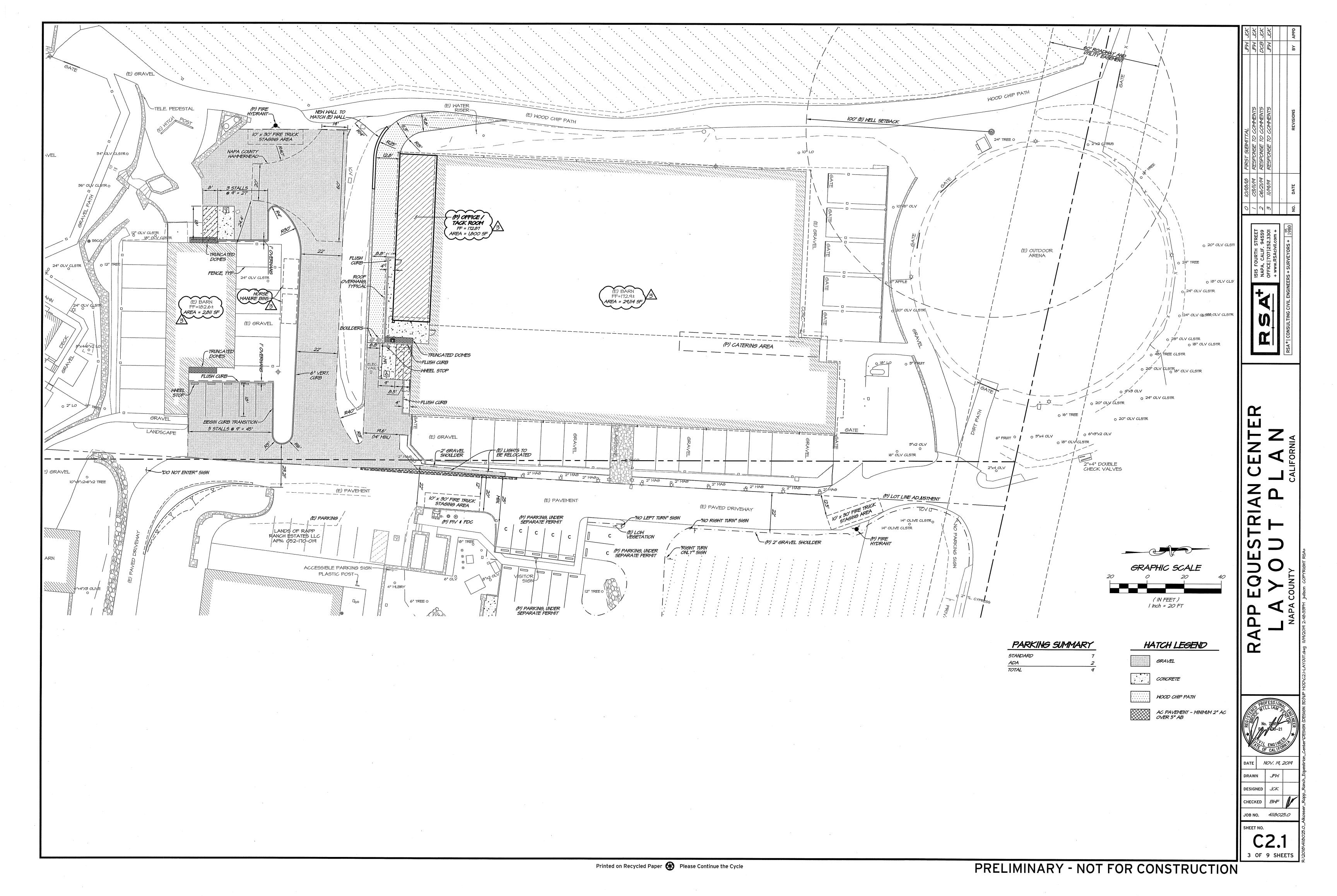


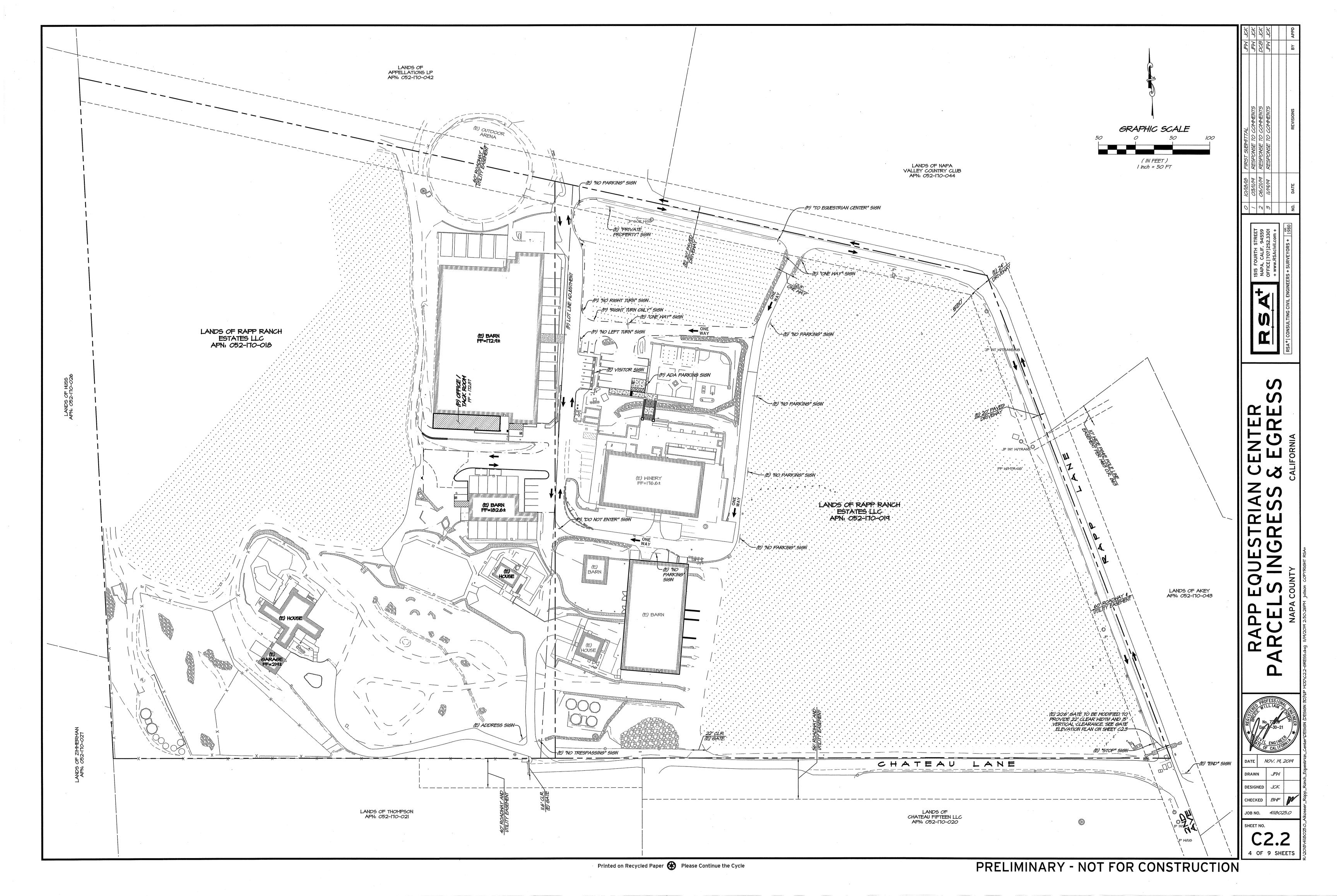
O

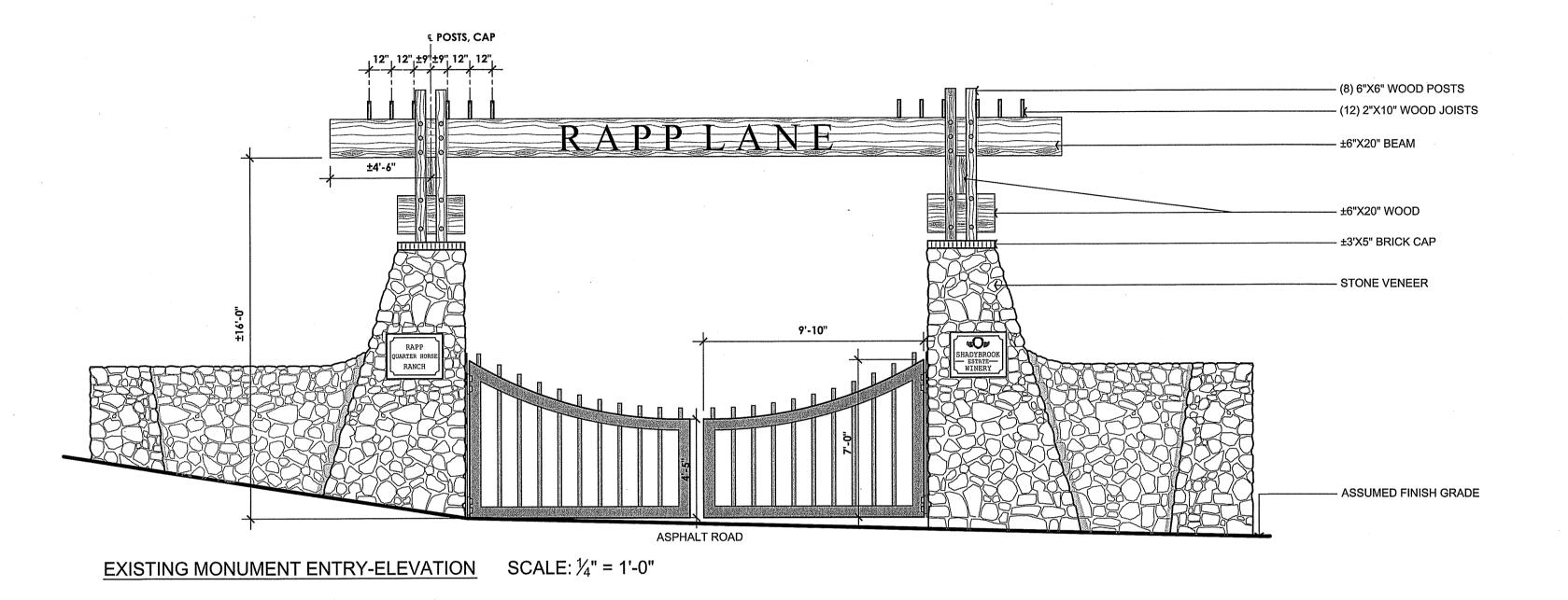
DESIGNED CHECKED JOB NO. 4118025.0 SHEET NO.

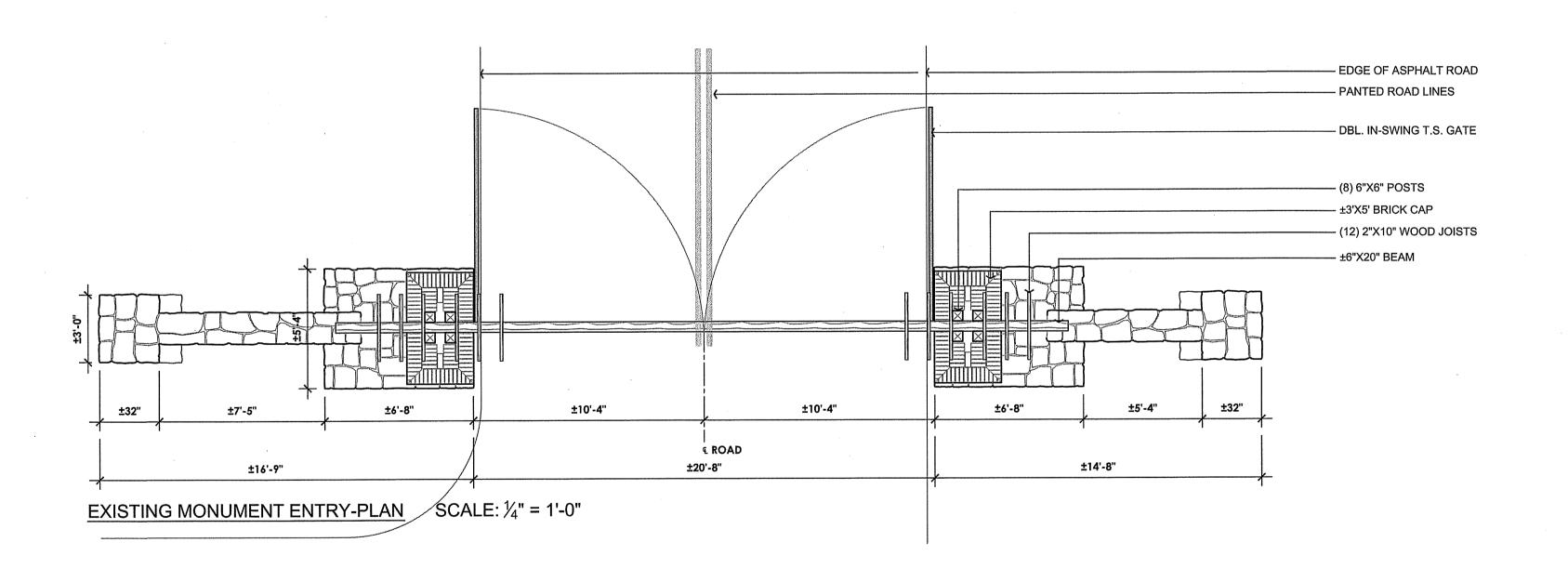
OF 9 SHEETS











NOTES:

I. GATE ELEVATION AND PLAN PROVIDED BY OWNER.

 O
 IO/IB/IB
 FIRST SUBMITTAL
 JFW
 JC

 I
 O3/II/I9
 RESPONSE TO COMMENTS
 JFW
 JC

 2
 O6/2I/I9
 RESPONSE TO COMMENTS
 DCB
 JC

 3
 II/I9/I9
 RESPONSE TO COMMENTS
 JFW
 JC

 In India
 RESPONSE TO COMMENTS
 JFW
 JC

 In India
 RESPONSE TO COMMENTS
 JFW
 JC

ISIS FOURTH STREET
NAPA, CALIF. 94559
OFFICE|707|252.3301
+ www.RSAcivil.com +
RSA⁺| CONSULTING CIVIL ENGINEERS + SURVEYORS + 1980

EQUESTRIAN CENTER

ELEVATION PLAN

No. 7859

No. 7859

ENG. MEER

ENG. MEER

ENG. MEER

ENG. MEER

ENG. MEER

ENG. MEER

ENG. ME

DATE NOV. 19, 2019

DRAWN JFW

DESIGNED JCK

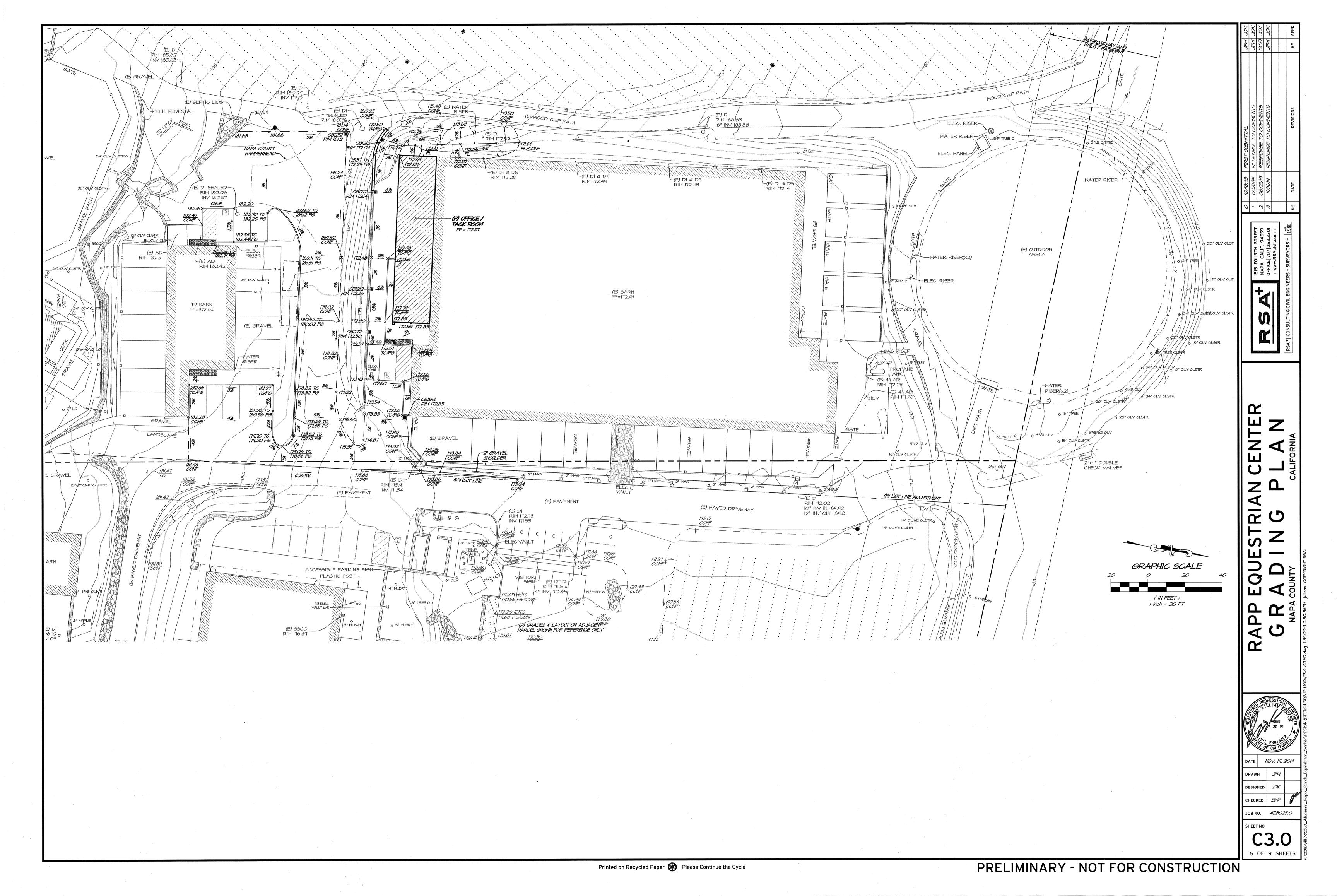
CHECKED BWF

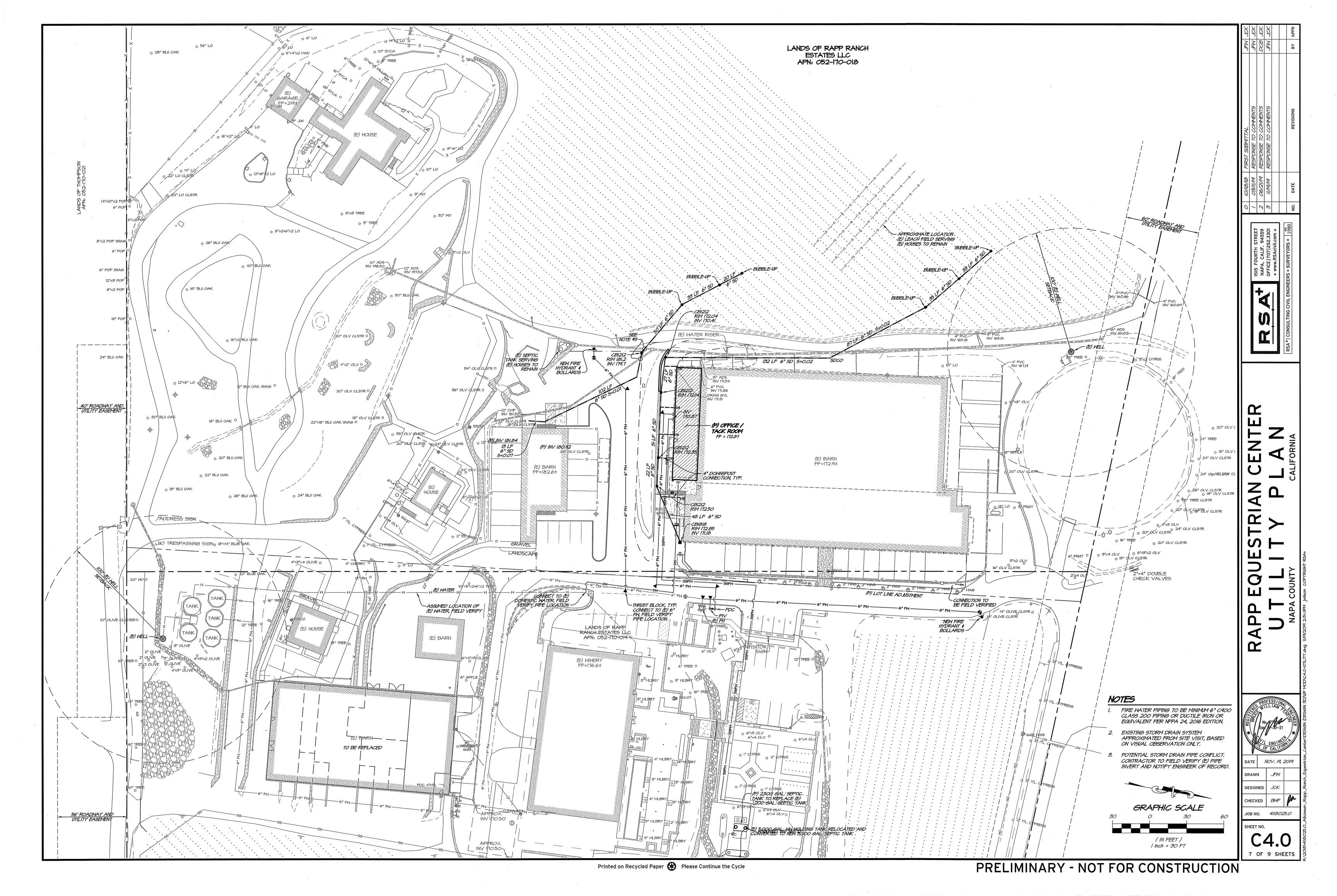
JOB NO. 4118025.0

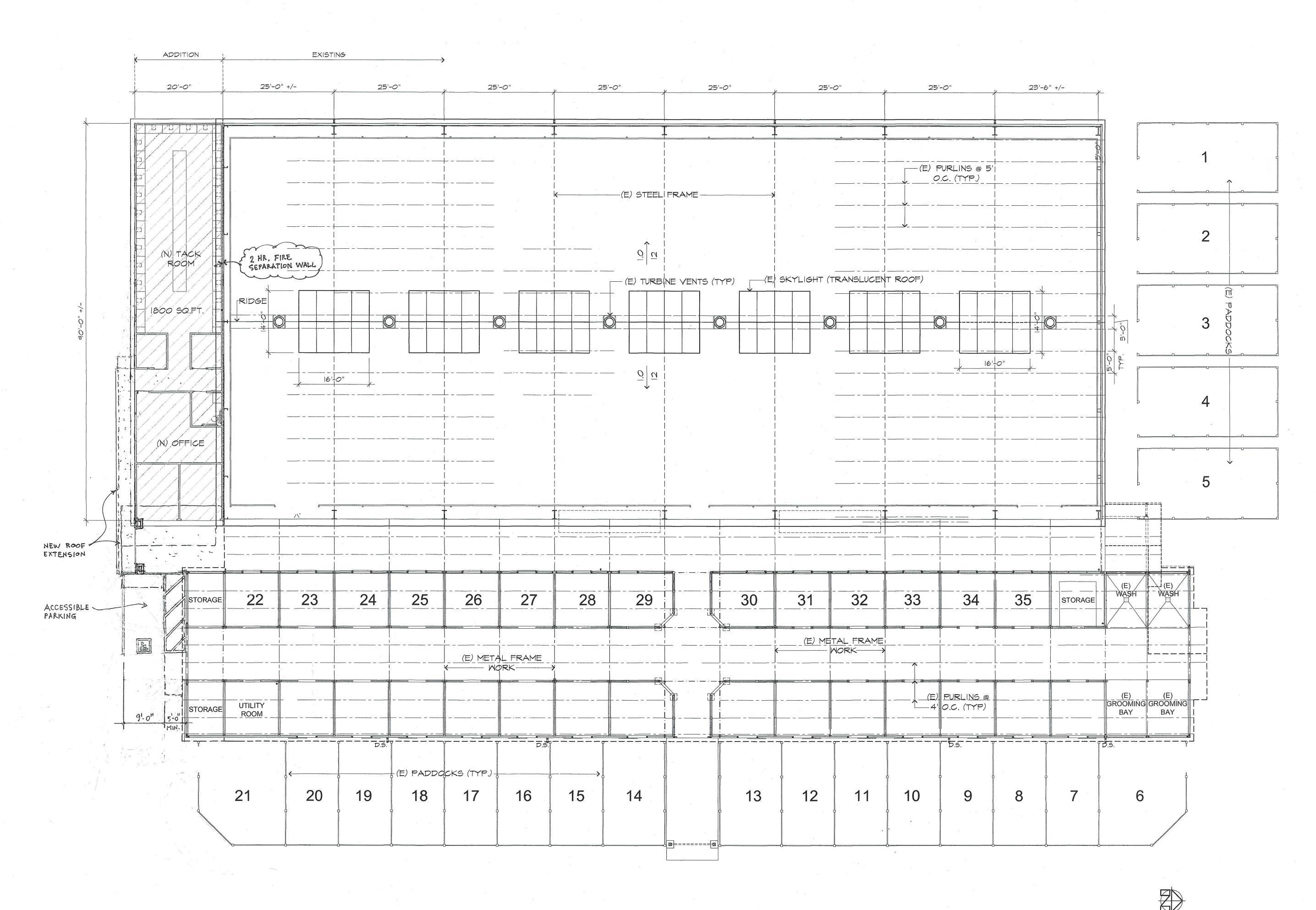
SHEET NO.

C2.3

^{2.} EXISTING 20.6' GATE TO BE MODIFIED TO PROVIDE 22' CLEAR WIDTH AND 15' VERTICAL CLEARANCE. SEE GATE LOCATION ON SHEET C2.2.








REVISIONS



NAPA, CALIFORNIA 94558

EQUESTRI RAPP LANE N



ROOF PLAN

JAN-26-2018

ENGLISH BARN-EQUESTRIAN ARENA / STABLE WITH OFFICE TACK ROOM ADDITION

1"=10"

