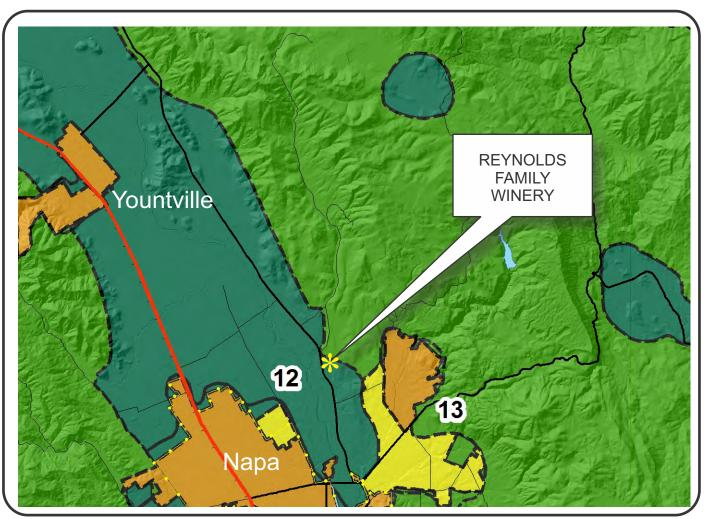


Graphics

NAPA COUNTY LAND USE PLAN 2008 - 2030





LEGEND



URBANIZED OR NON-AGRICULTURAL



Cities

Urban Residential*

Rural Residential*

Industrial

Public-Institutional

Napa Pipe Mixed Use

OPEN SPACE

Agriculture, Watershed & Open Space

Agricultural Resource

APN 039-610-002 11-02-2015 5C MOD

TRANSPORTATION

Mineral Resource

Limited Access Highway

—— Major Road

American Canyon ULL

City of Napa RUL

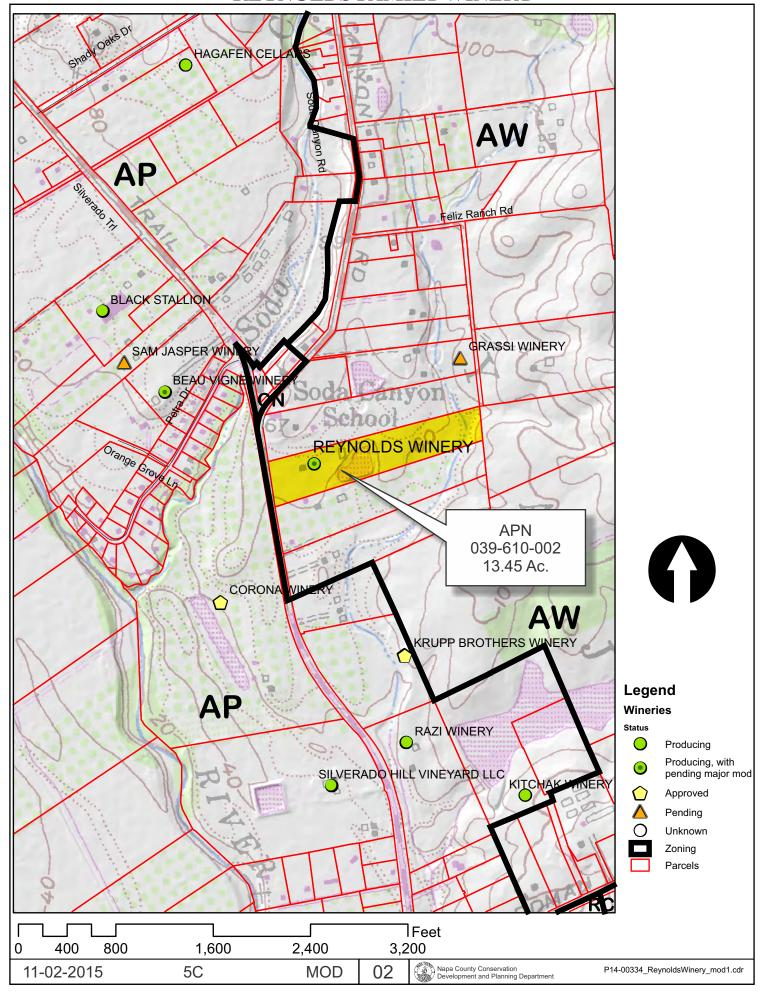
Landfill - General Plan

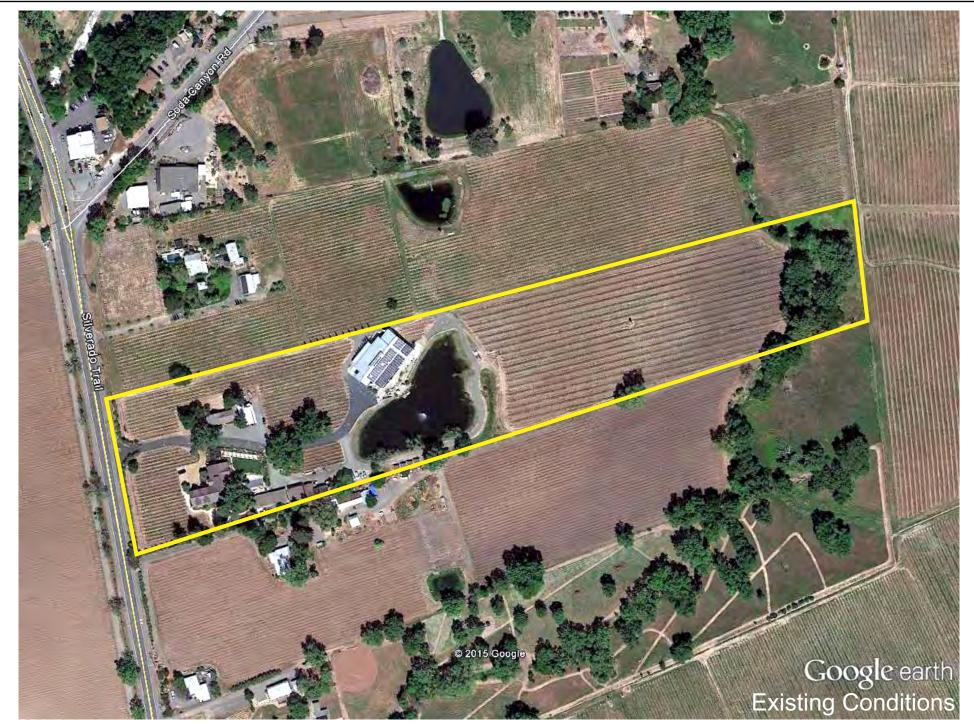
—— Secondary Road

—— Airport

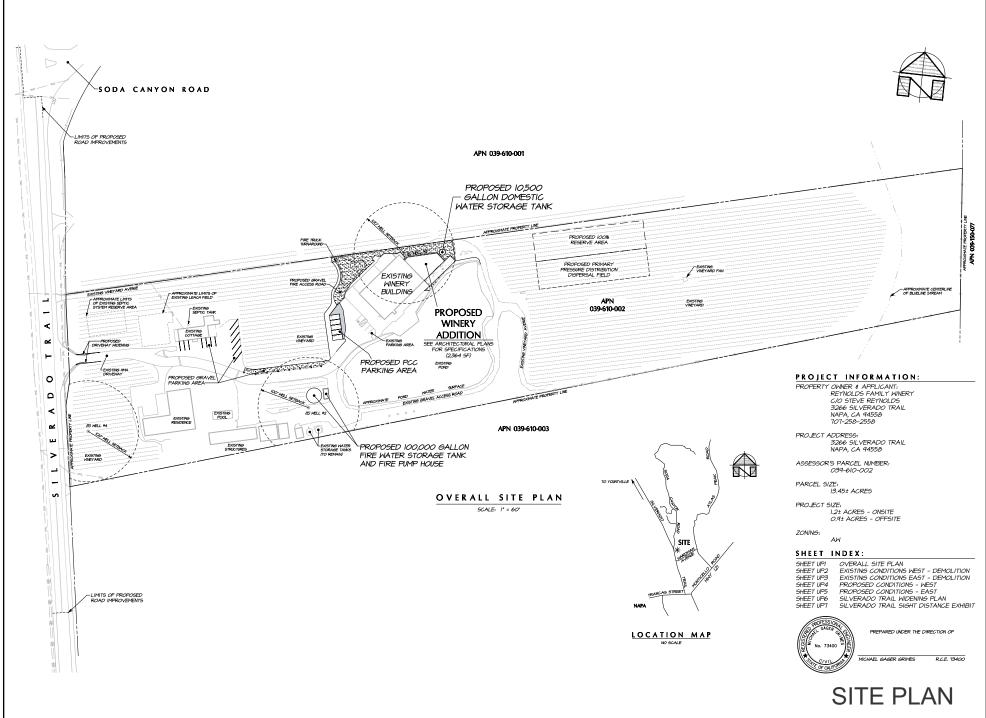
----- Railroad

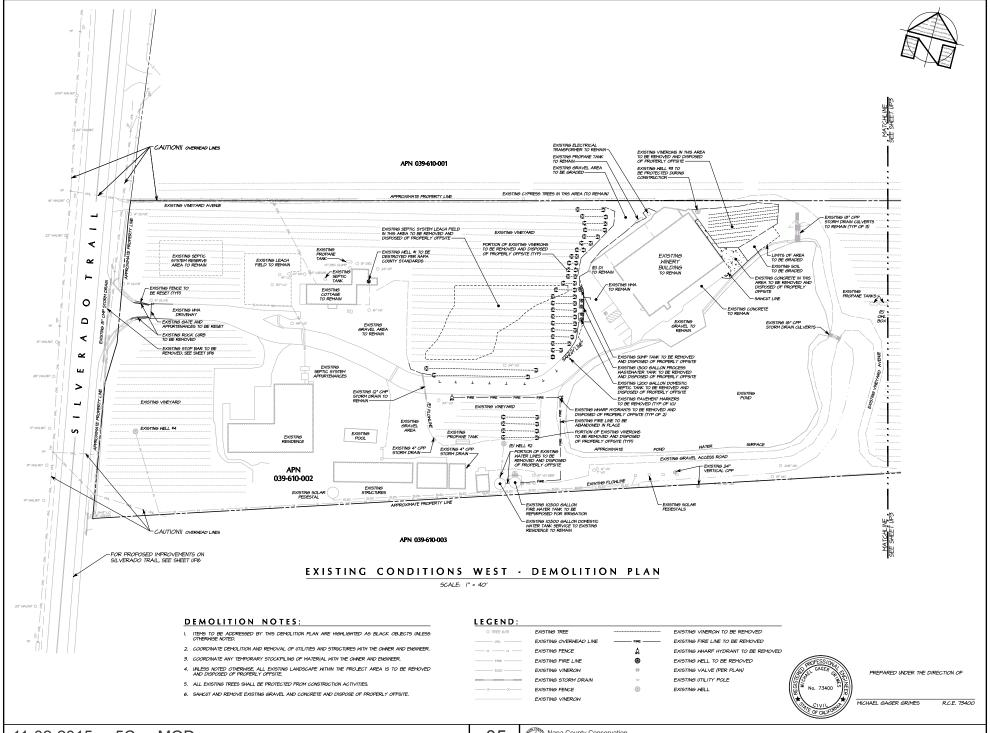
Airport Clear Zone

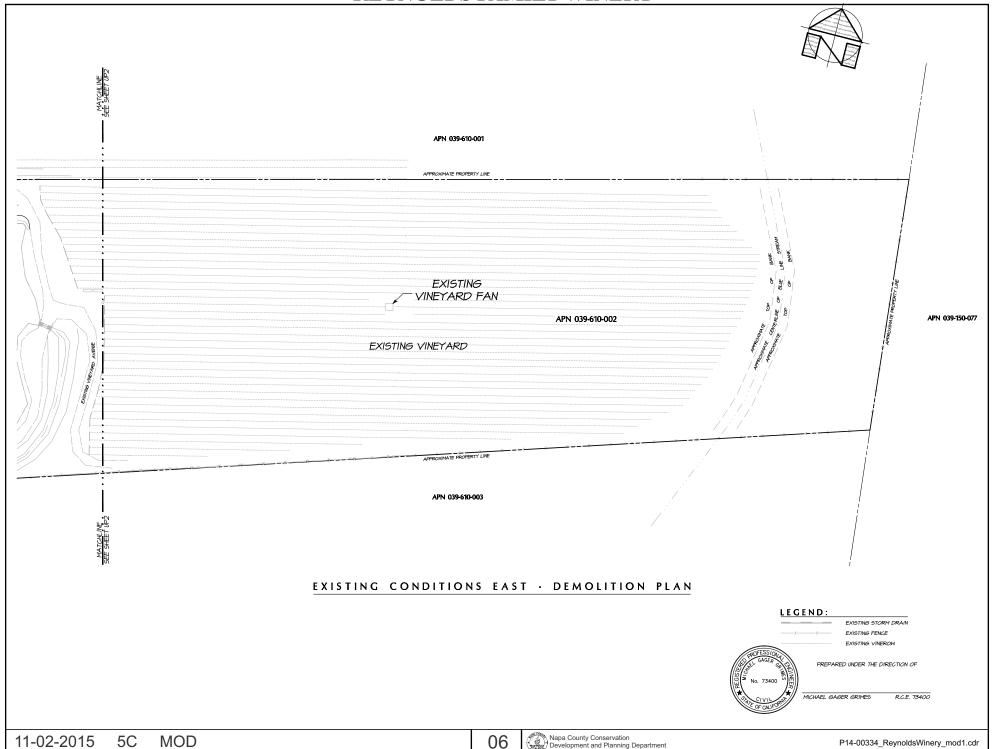


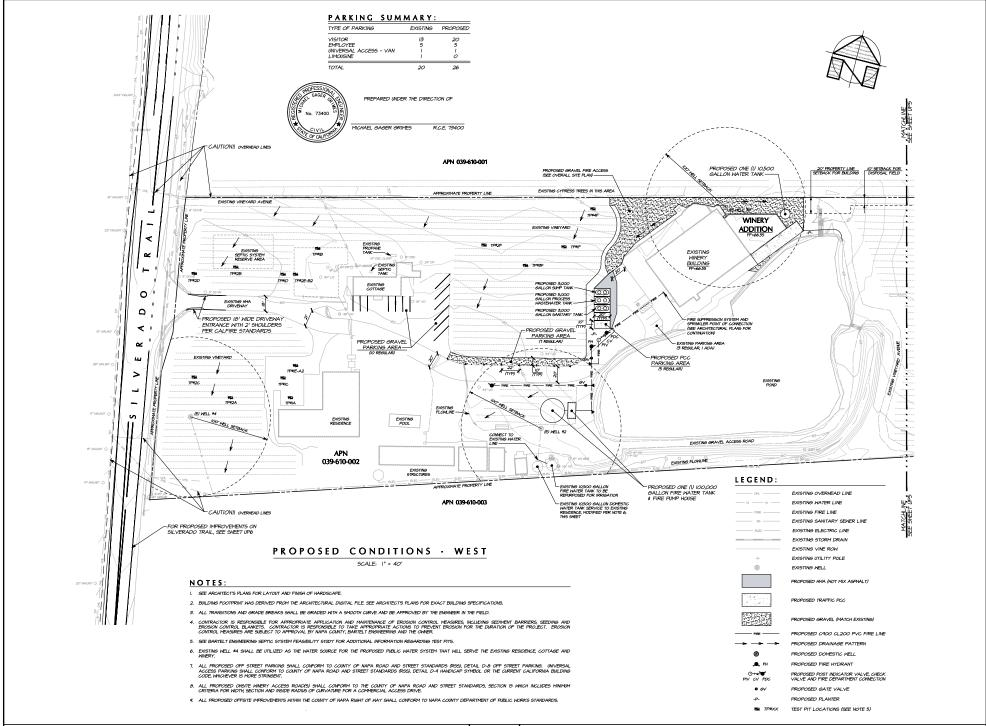


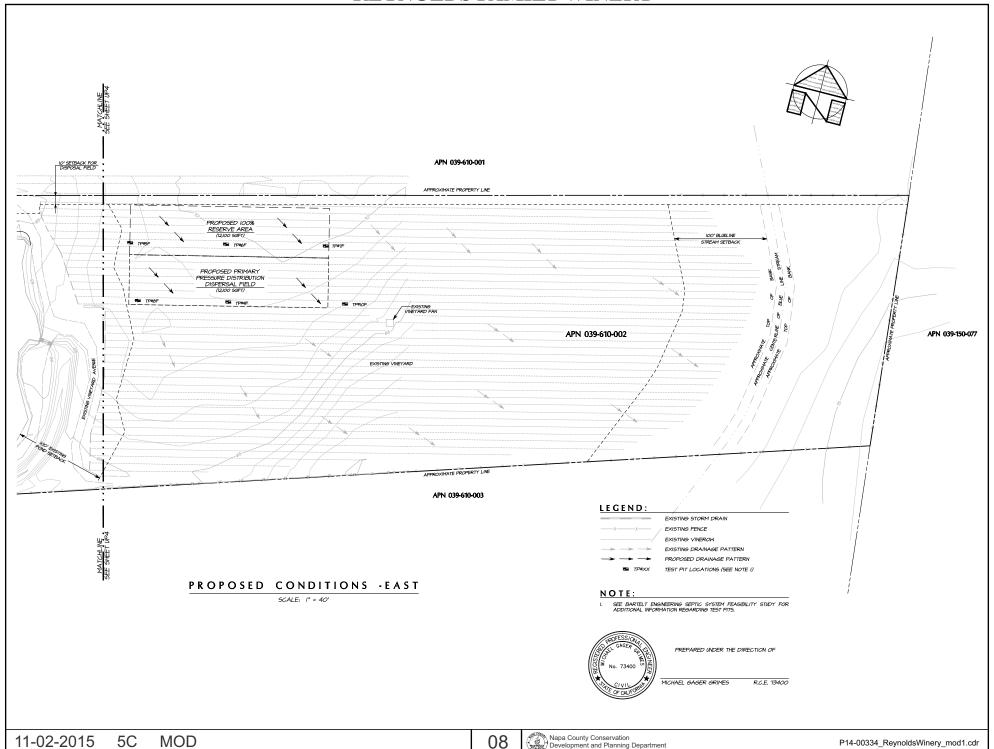
03

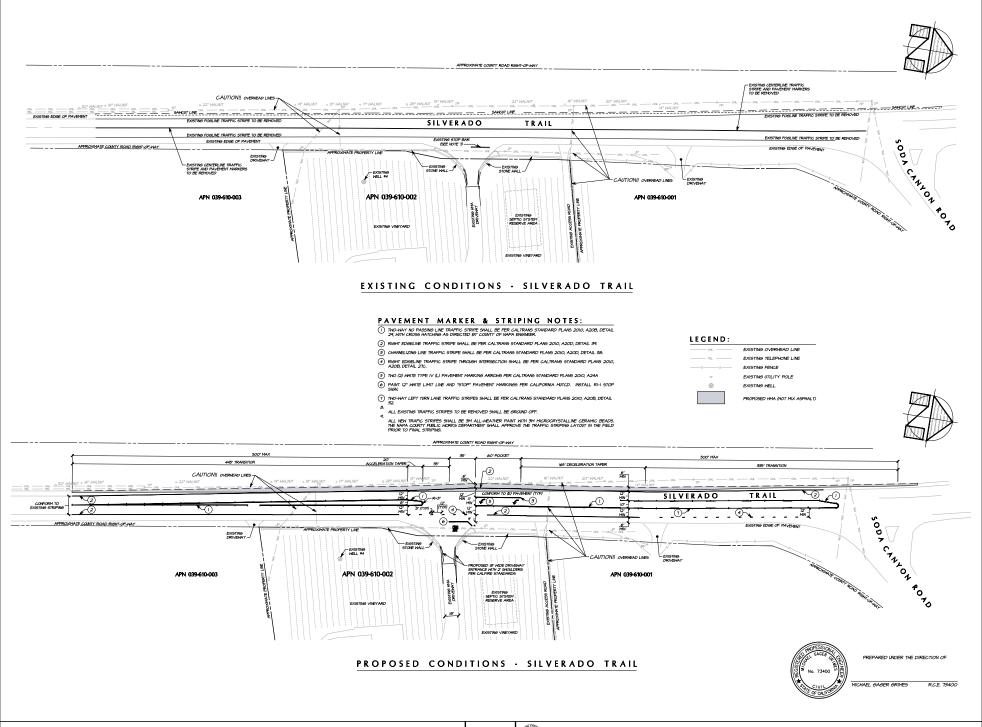












GENERAL ARCHITECTURAL NOTES

- 1. ALL WORK SHALL BE IN CONFORMANCE WITH THE CALIFORNIA RESIDENTIAL CODE, 2013 CRC AND ALL APPLICABLE LOCAL ORDINANCES
- 2. THE CONTRACTOR SHALL NOTIFY THE PROJECT DESIGNER OF ANY DISCREPANCIES ON THE DRAWINGS REQUIRING CLARIFICATION OF REVISION BEFORE COMMENCING WITH WORK.
- 3. DRAWINGS SHALL NOT BE SCALED. ALL DIMENSIONS RELATED TO EXISTING CONDITIONS SHALL BE VERIFIED BY THE CONTRACTOR DETAILS NOT SPECIFICALLY SHOWN SHALL BE OF SAME NATURE AS OTHER SIMILAR CONDITIONS
- 4. NOTES AND DETAILS ON OTHER DRAWINGS SHALL TAKE PRECEDENCE
- OVER THESE GENERAL NOTES AND TYPICAL DETAILS IF CONFLICT.

 5. RESOLVE ANY CONFLICTS ON THE DRAWINGS WITH THE DESIGNER BEFORE PROCEEDING WITH CONSTRUCTION.
- 6. THE CONTRACTOR SHALL DETERMINE THE LOCATION OF LITTLITY SERVICES IN THE AREA TO BE EXCAVATED PRIOR TO BEGINNING OF EXCAVATION

System Leads field

Septro

7. GRADE SLOPES TO DRAIN AWAY FROM THE BUILDING.

NEW SUN SHADE & RETAINING WALL

REYNOLDS FAMILY WINERY 3266 SILVERADO TRAIL NAPA, CALIFORNIA 94558 APN 039-610-002

EXISTG WINERT

EXISTING POND

> PLOT/SITE PLAN SCALE: 1" = 20'

F9514

CONG. PLATFORT

RETAING WALL TO REMAIN

PROJECT INFORMATION

PARCEL NUMBER: JOB SITE ADDRESS: 039-610-002 3266 SILVERADO TRAIL

NAPA, CA 94558 REYNOLDS FAMILY PROPERTY OWNER:

SCOPE OF WORK:

- 1. REPLACE DAMAGED EXISTING RETAINING WALL
- AT THE EXISTING POND. 2. NEW TRELLIS/ CANOPY.

CONSTRUCTION TYPE: USE & OCCUPANCY:

A-2

STORIES:

ONE

THIS PROJECT SHALL COMPLY WITH THE 2013 CRC & CEC

SHEETS INDEX

- PLOT/ SITE PLAN PROJECT INFORMATION A 1 GENERAL ARCHITECTURAL NOTES
- A 2 SUN SHADE FLOOR PLAN EXTERIOR ELEVATIONS
- NOTES AND SPECIFICATIONS
- S2.1 DETAILS
- S2.2 DETAILS
- FOUNDATION PLAN 8.3 84 ROOF FRAMING PLAN

PROJECT CONSULTANTS

PROJECT ENGINEER

JESSYCA V. COCHRAN JVC ENGINEERING P. O. BOX 11087

PROJECT DESIGNER WILLIAM J. GUIRGUIS

WJG DESIGN STUDIO P. O. BOX 3248 (707) 257-7705



NAPA, CA 94581 (805)801-9915

11-02-2015 5C MOD

LINE

(E) WELL

EMST'S RETAINING WALL + RALG

TO REMOVE & REPLACE

PROPOSED 25×45

NEW PROPOSED RETAINING WALL

