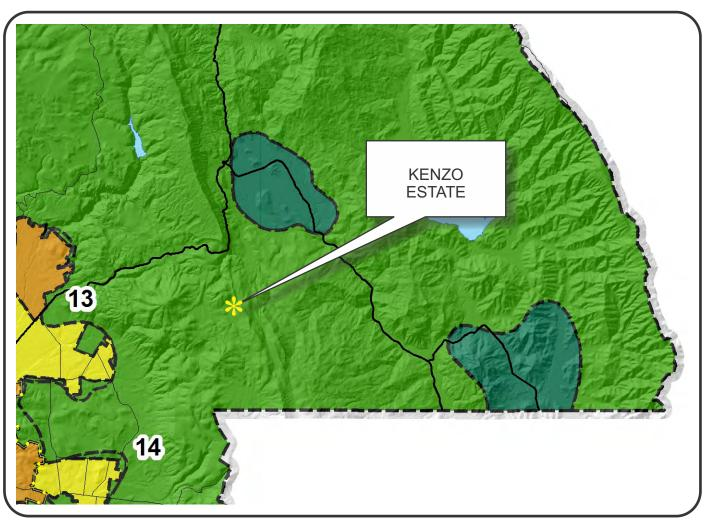


Graphics

NAPA COUNTY LAND USE PLAN 2008 - 2030





LEGEND



URBANIZED OR NON-AGRICULTURAL



Cities

Urban Residential*

Rural Residential*

Industrial

Public-Institutional

Napa Pipe Mixed Use

OPEN SPACE

Agriculture, Watershed & Open Space

Agricultural Resource

APN 033-110-075 09-13-2016

TRANSPORTATION

: Mineral Resource

Limited Access Highway

—— Major Road

American Canyon ULL

City of Napa RUL

Landfill - General Plan

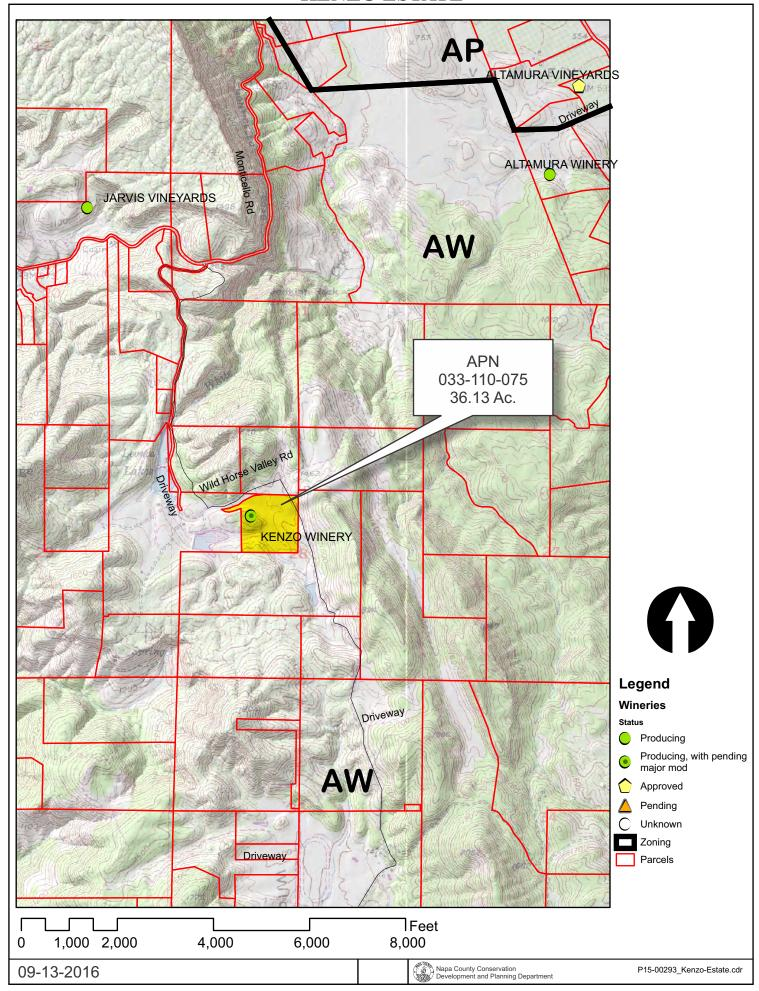
—— Secondary Road

—— Airport

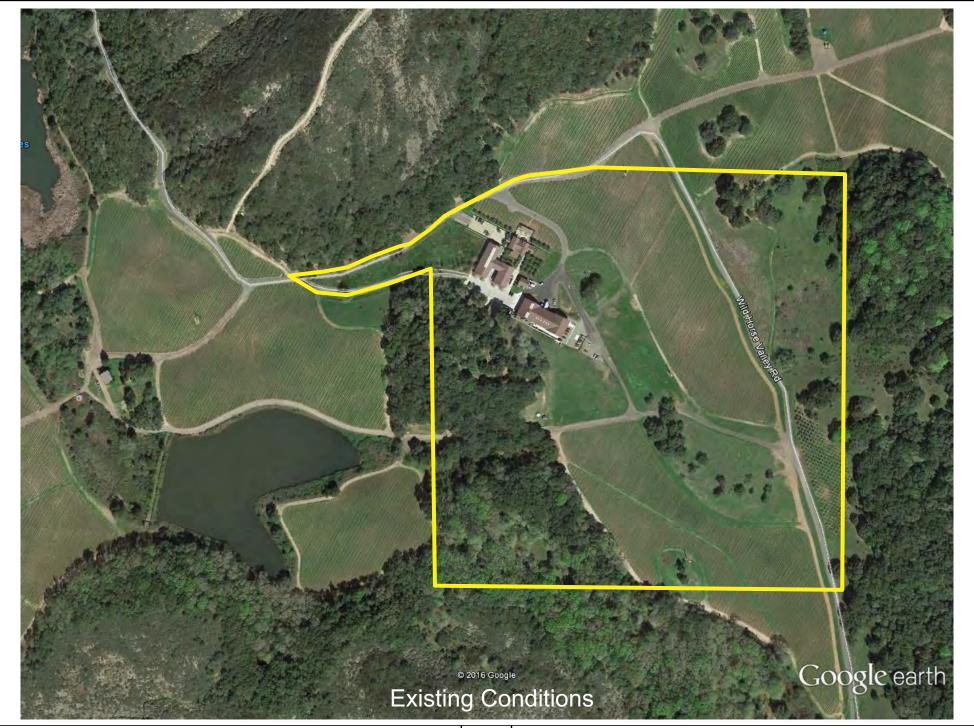
----- Railroad

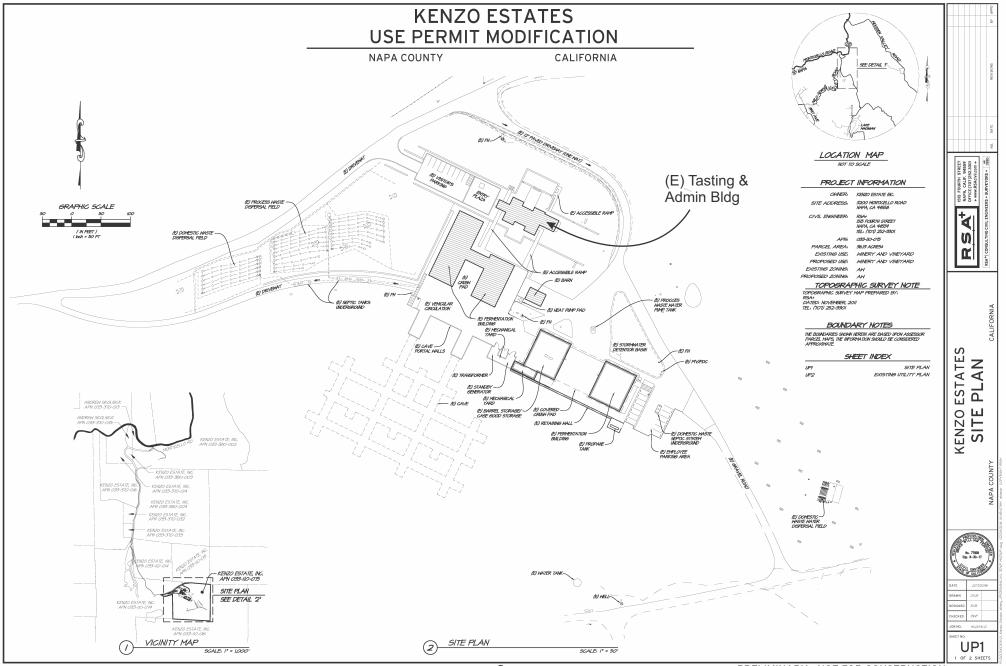
Airport Clear Zone

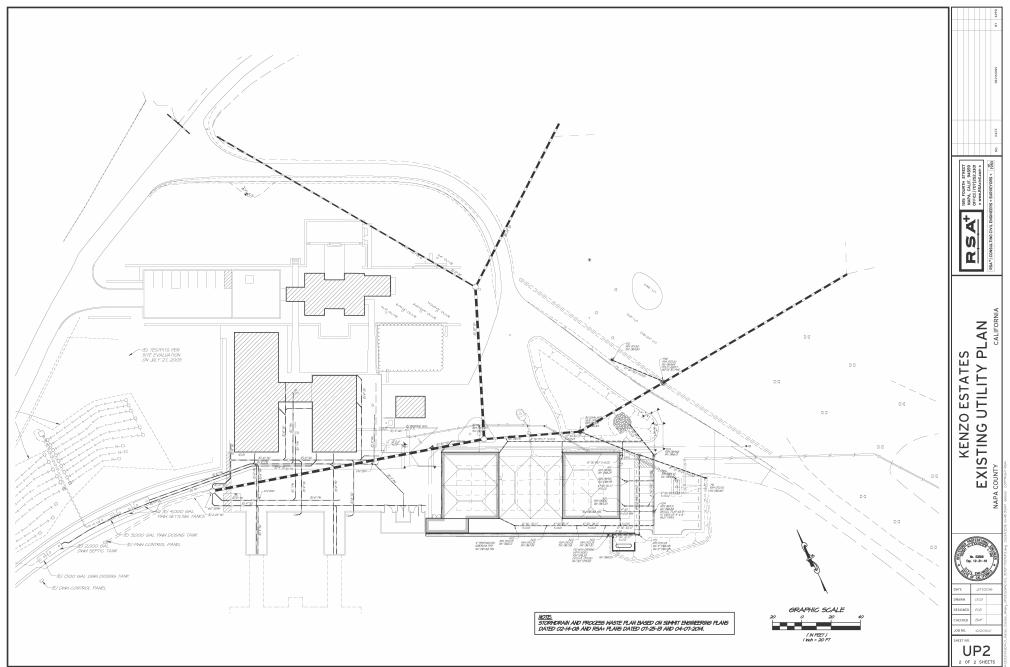
KENZO ESTATE

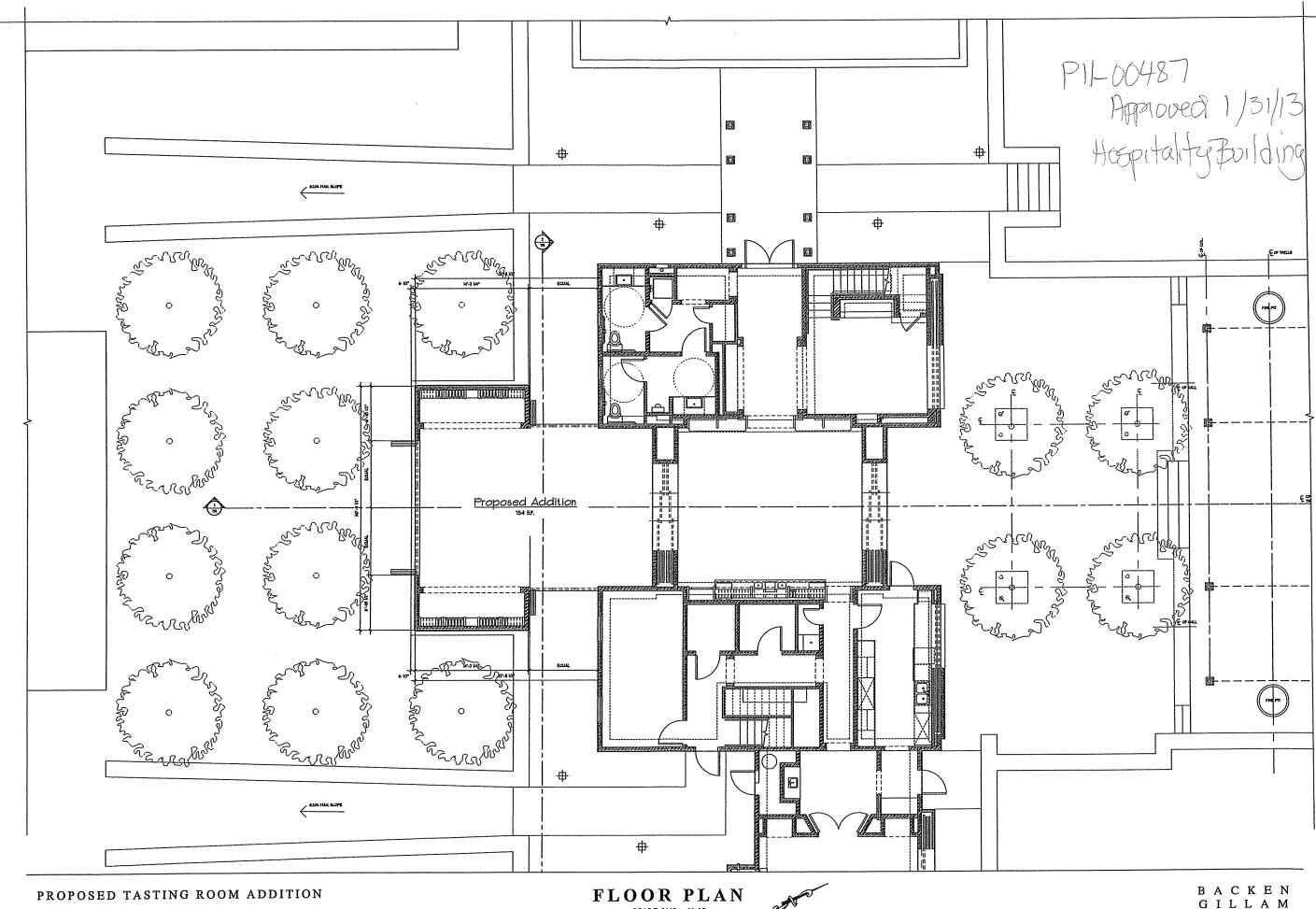


KENZO ESTATE









FLOOR PLAN

