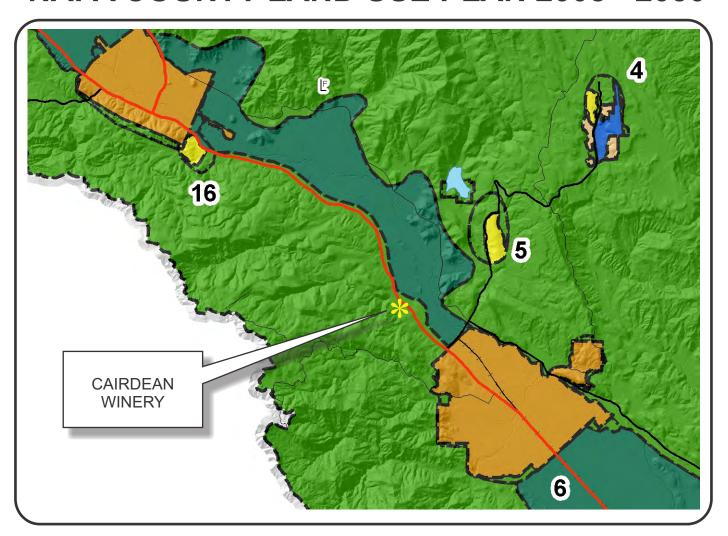
# NAPA COUNTY LAND USE PLAN 2008 - 2030



# **LEGEND**

### **URBANIZED OR NON-AGRICULTURAL**



Urban Residential \*\*

Rural Residential \*\*

Industrial

**Public-Institutional** 

Study Area

#### **OPEN SPACE**

Agriculture, Watershed & Open Space

Agricultural Resource

APN 022-070-028 See Action Item AG/LU-114.1 regarding agriculturally zoned areas within these land use designations 04-15-2012

#### TRANSPORTATION

Mineral Resource

- Railroad

Limited Access Highway

Major Road

Secondary Road

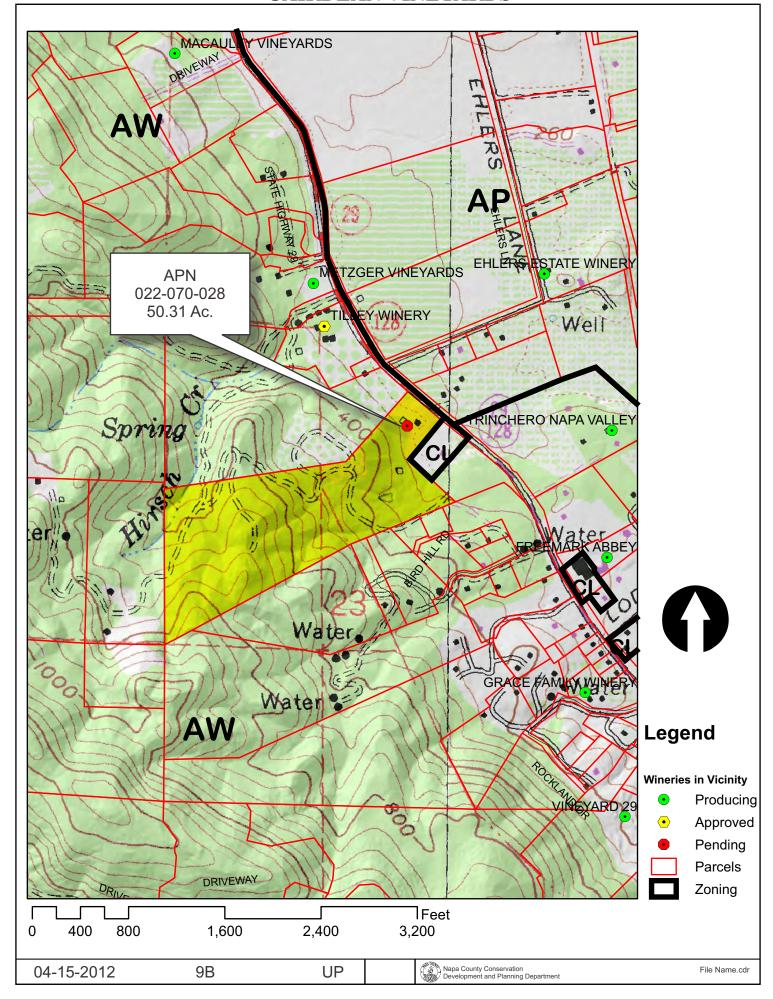
Airport

Airport Clear Zone

Landfill - General Plan

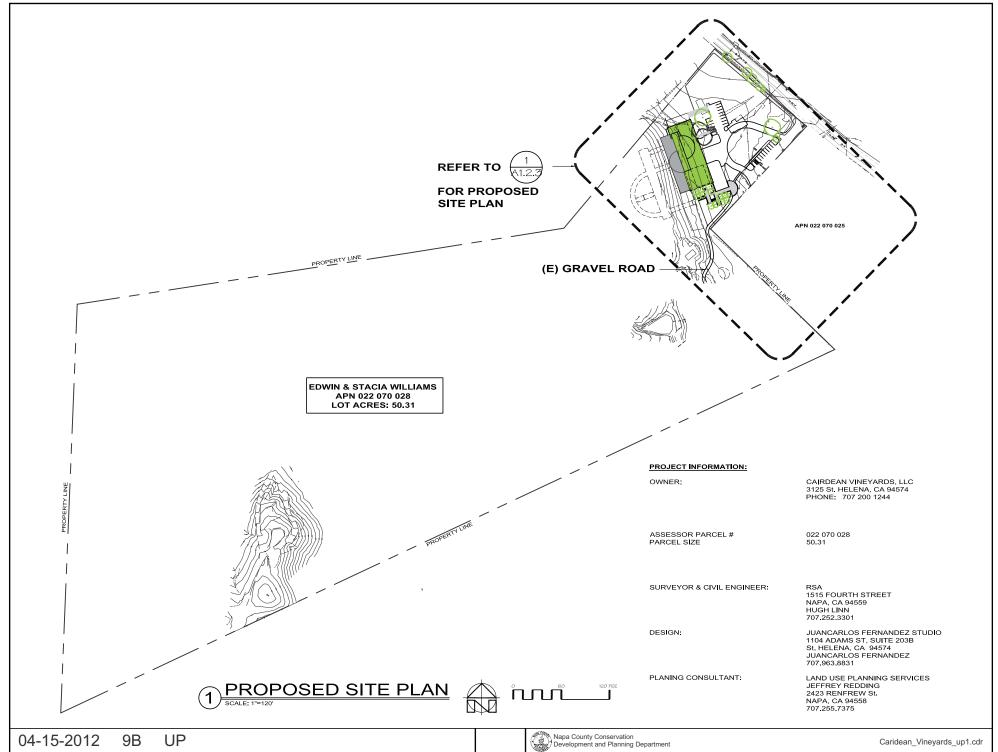


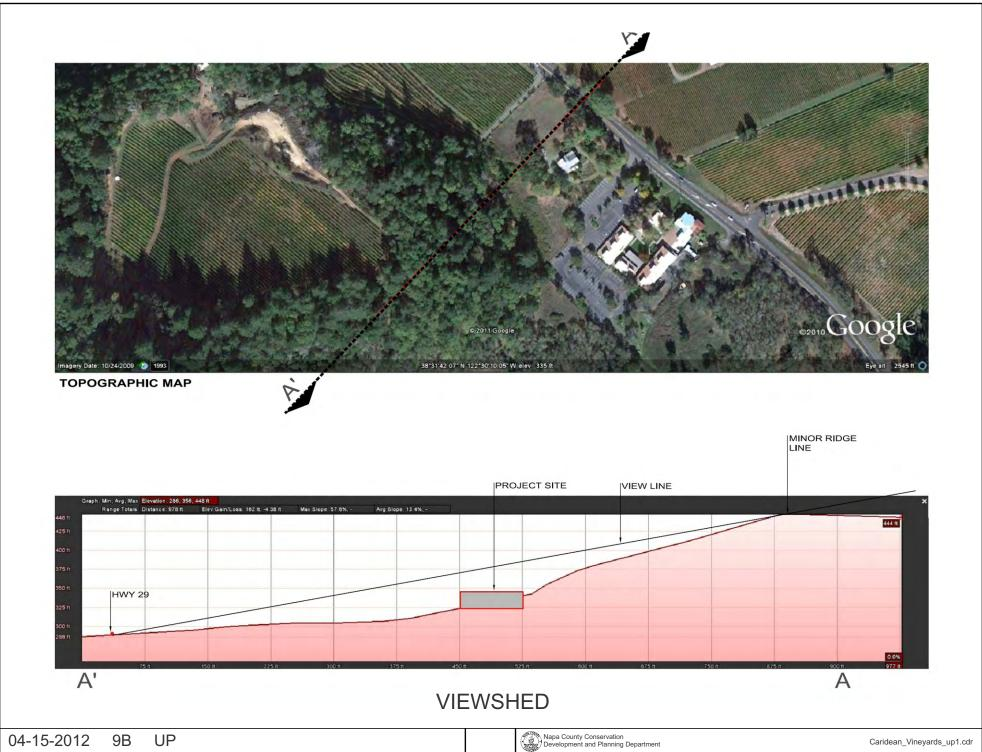




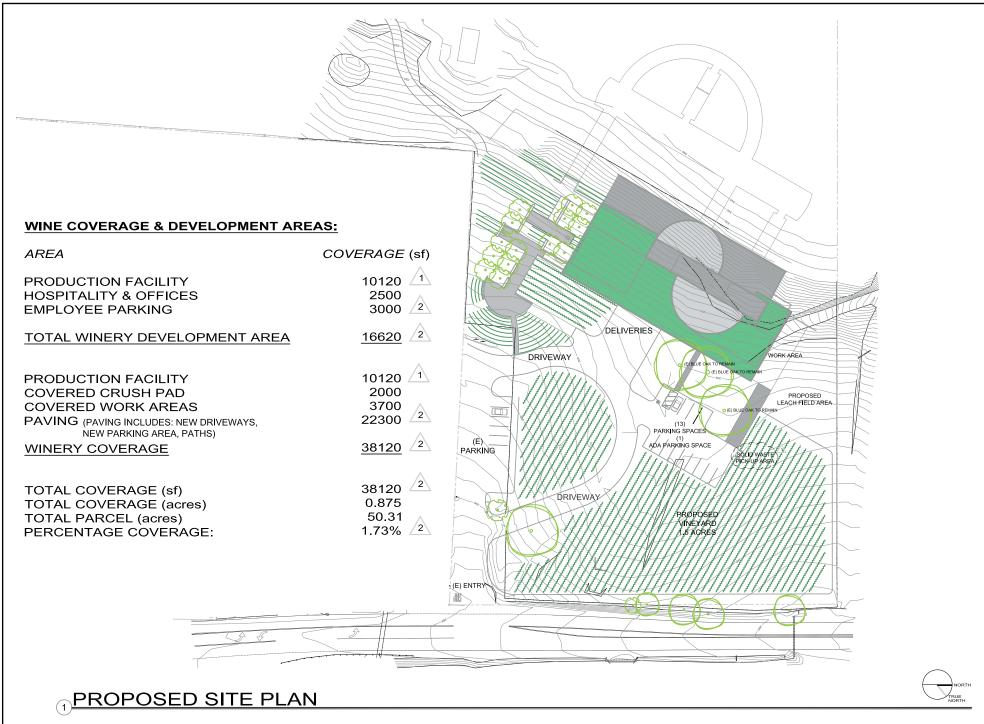


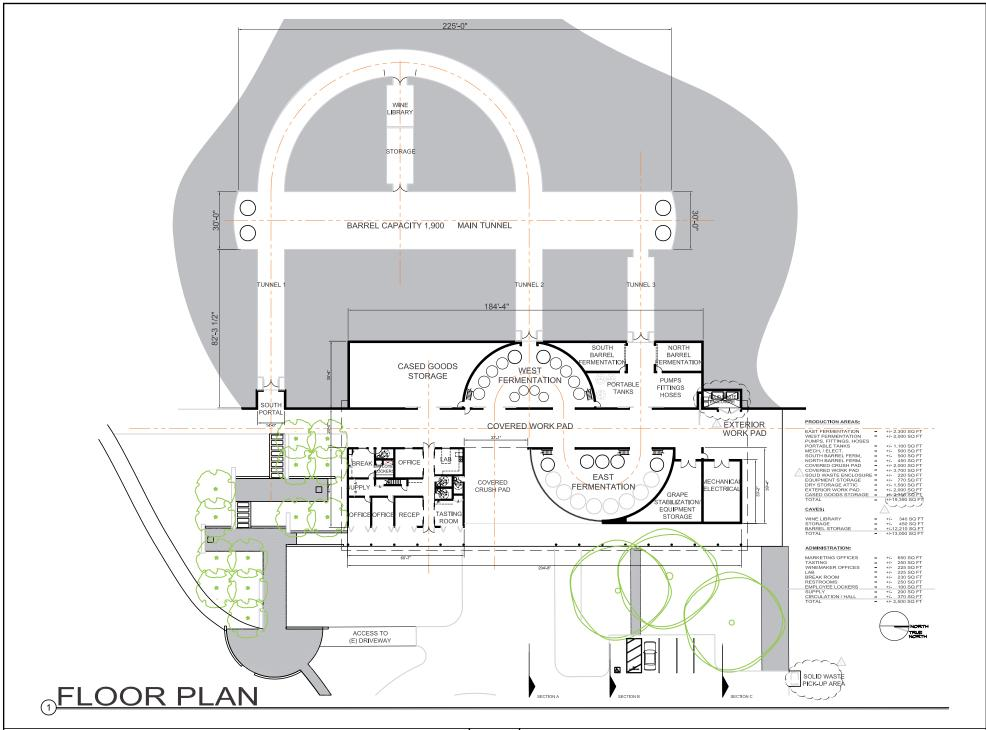


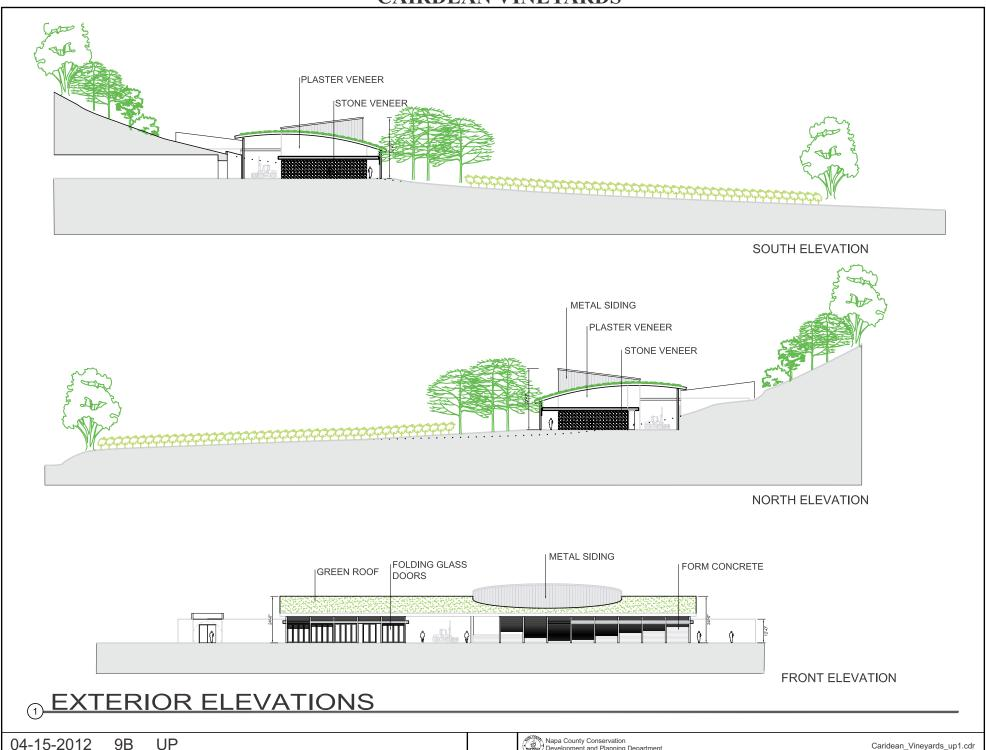


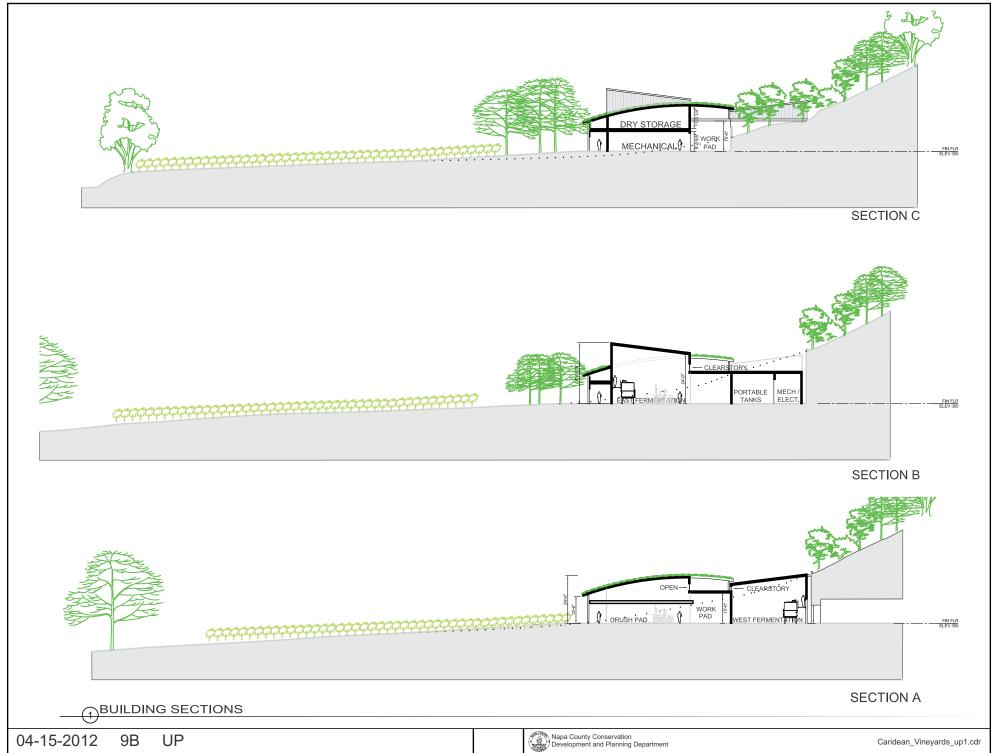














**VIEW FROM VINEYARD** 



**VIEW FROM ENTRY** 



**VIEW FROM GATE** 



**VIEW FROM PARKING** 





VIEW FROM PARKING

**VIEW FROM ENTRY** 



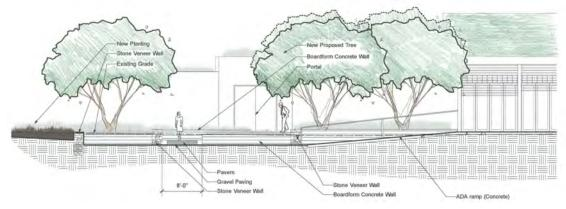
**AERIAL VIEW** 

UP

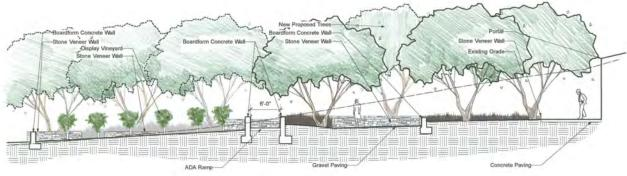




#### CENTRAL AXIS TO PORTAL



#### SECTION AT LOER LANDING



VIEW FROM BUILDING