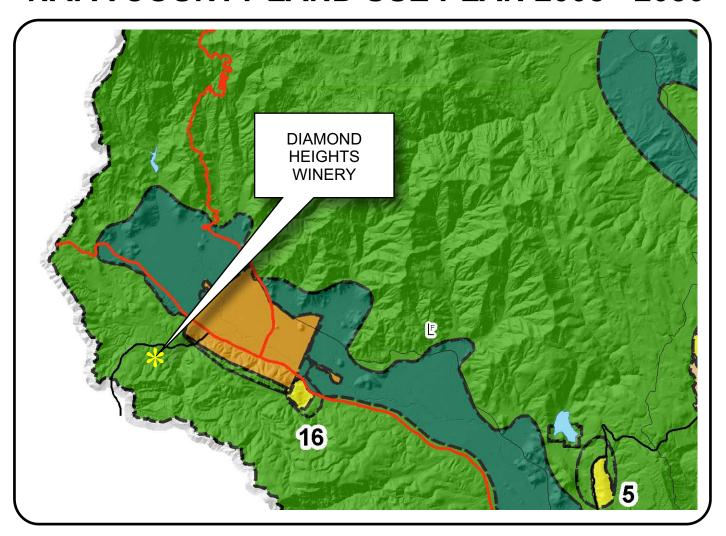
# NAPA COUNTY LAND USE PLAN 2008 - 2030



# **LEGEND**

APN

MOD

## **URBANIZED OR NON-AGRICULTURAL**

Cities

Urban Residential \*\*

Rural Residential \*\*

Industrial

**Public-Institutional** 

Study Area

**OPEN SPACE** 

Agriculture, Watershed & Open Space

Agricultural Resource

020-430-007 \* See Action Item AG/LU-114.1 regarding agriculturally zoned areas within these land use designations 06-09-2011 10A

### TRANSPORTATION

Mineral Resource

- Railroad

Limited Access Highway

Major Road

Secondary Road

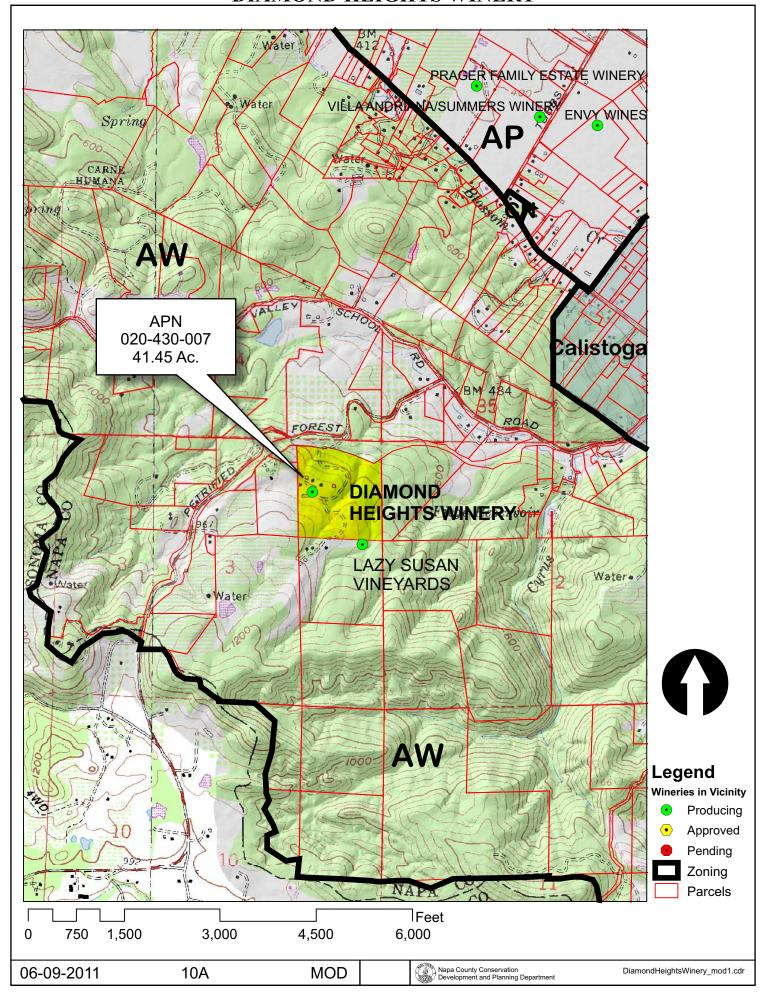
Airport

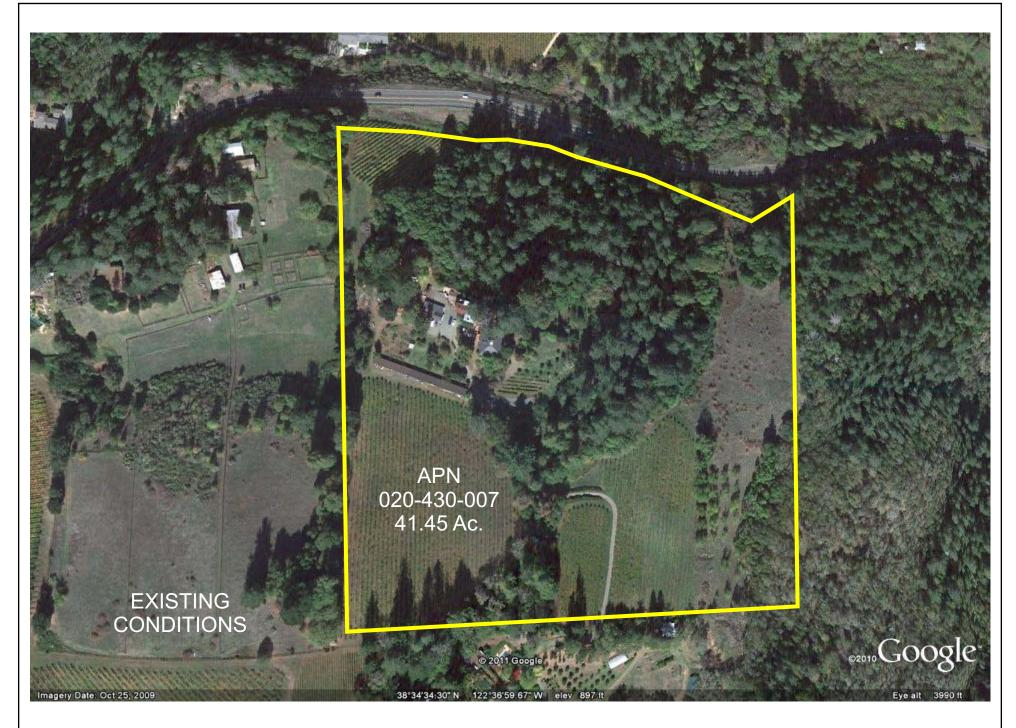
Airport Clear Zone

Landfill - General Plan





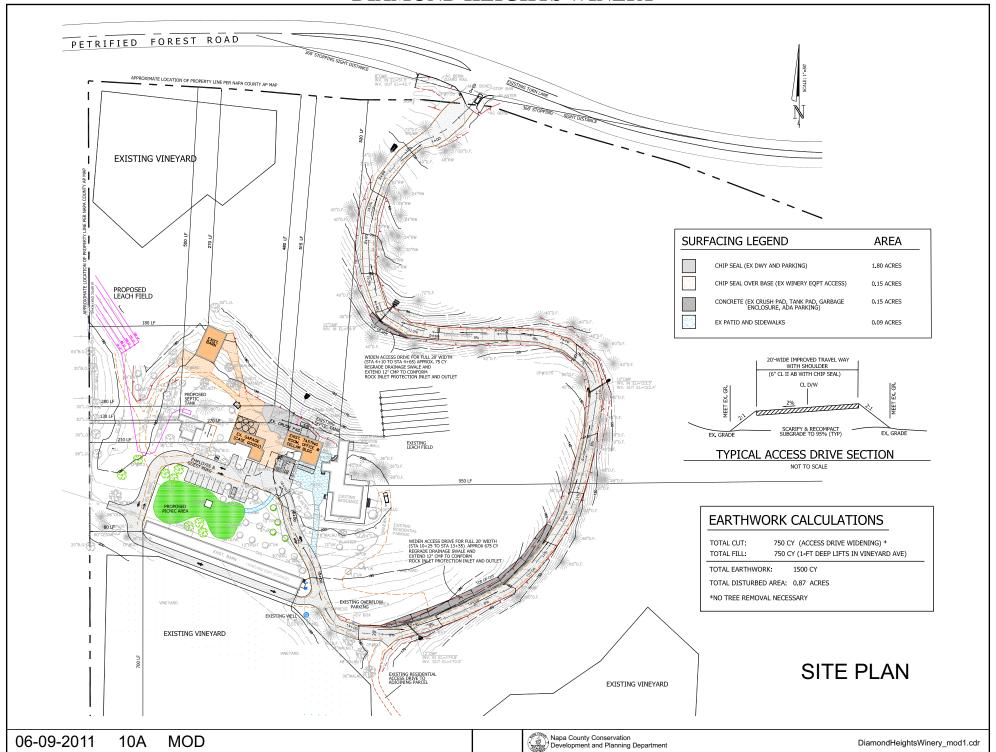


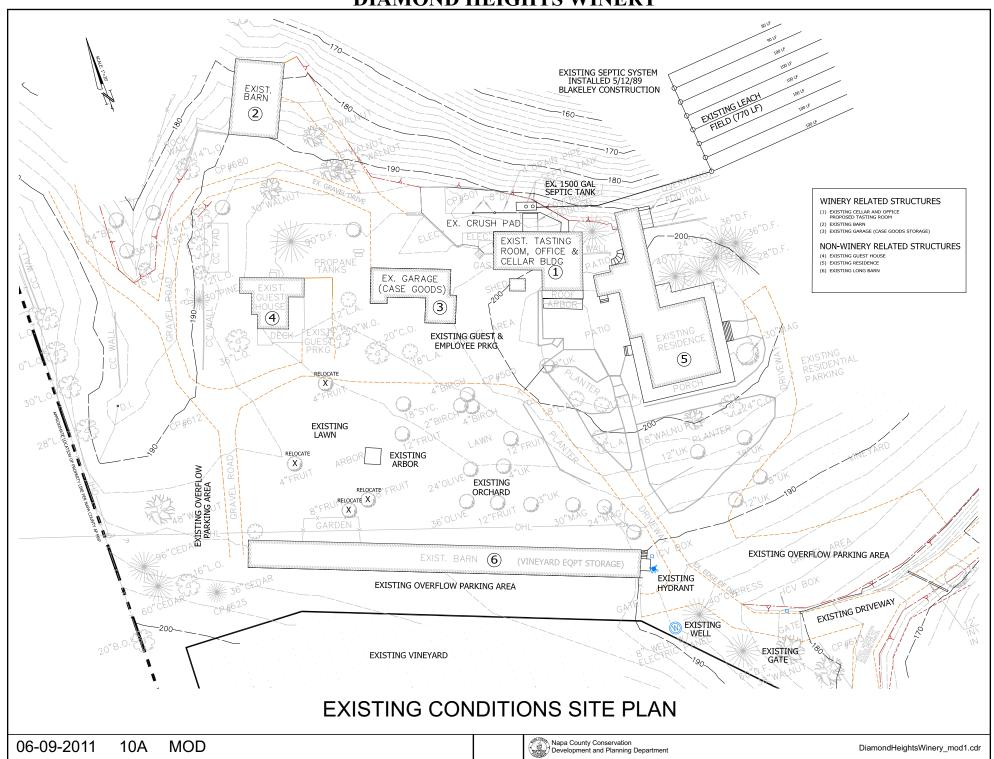


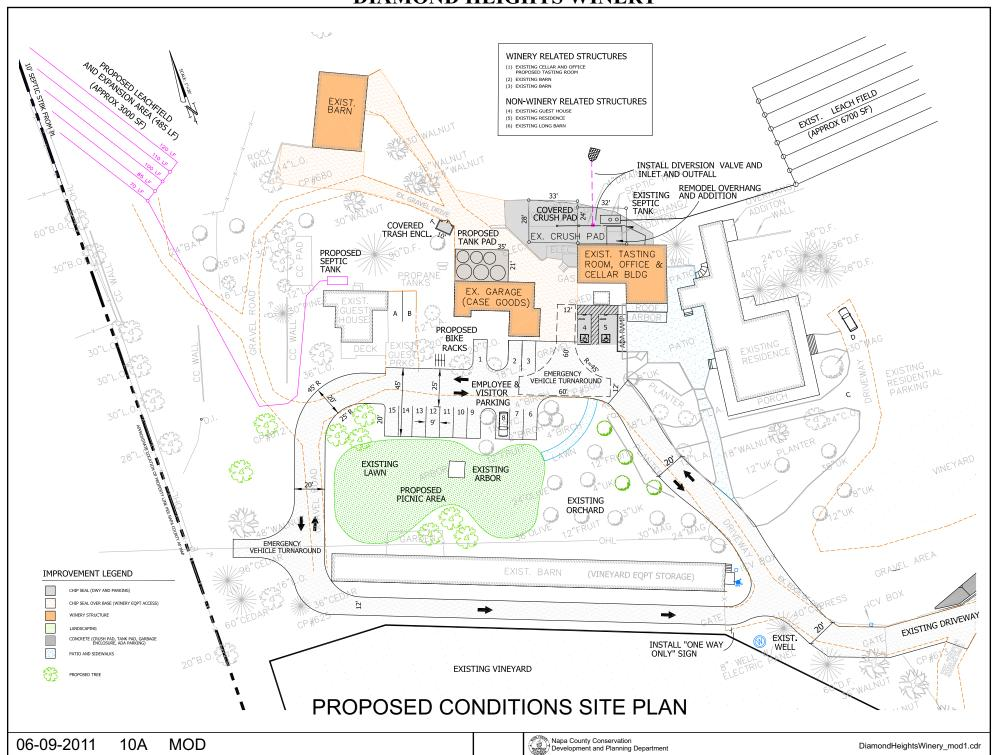
MOD



AERIAL SITE MAP - EXISTING CONDITIONS DETAIL

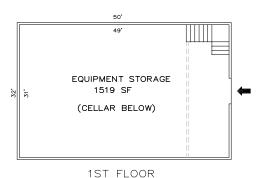


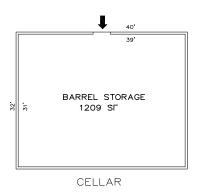




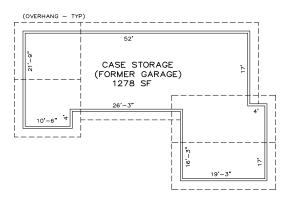
#### **BARN**

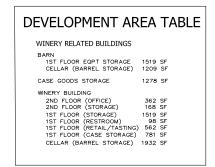
# STORAGE 1600 SF (NOT A PART OF WINERY)





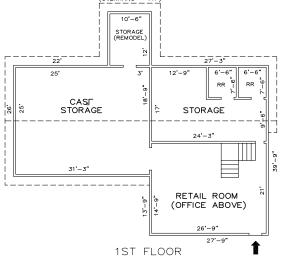
#### PROPOSED CASE STORAGE

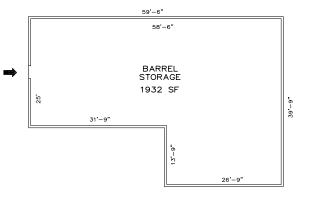




#### WINERY (CELLAR, OFFICE & TASTING ROOM)

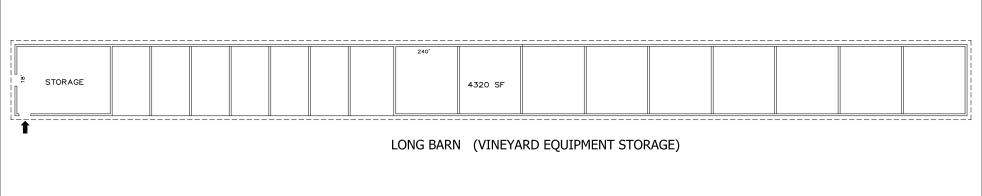


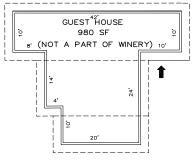




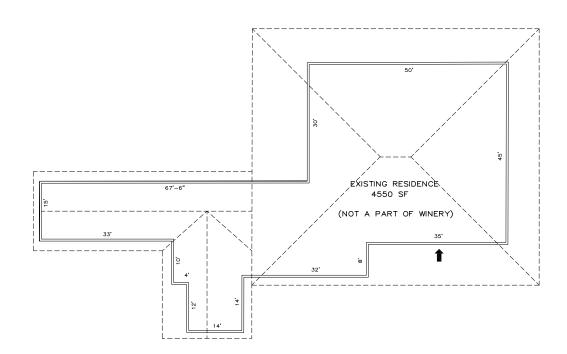
## WINERY STRUCTURES FLOOR PLANS

CELLAR



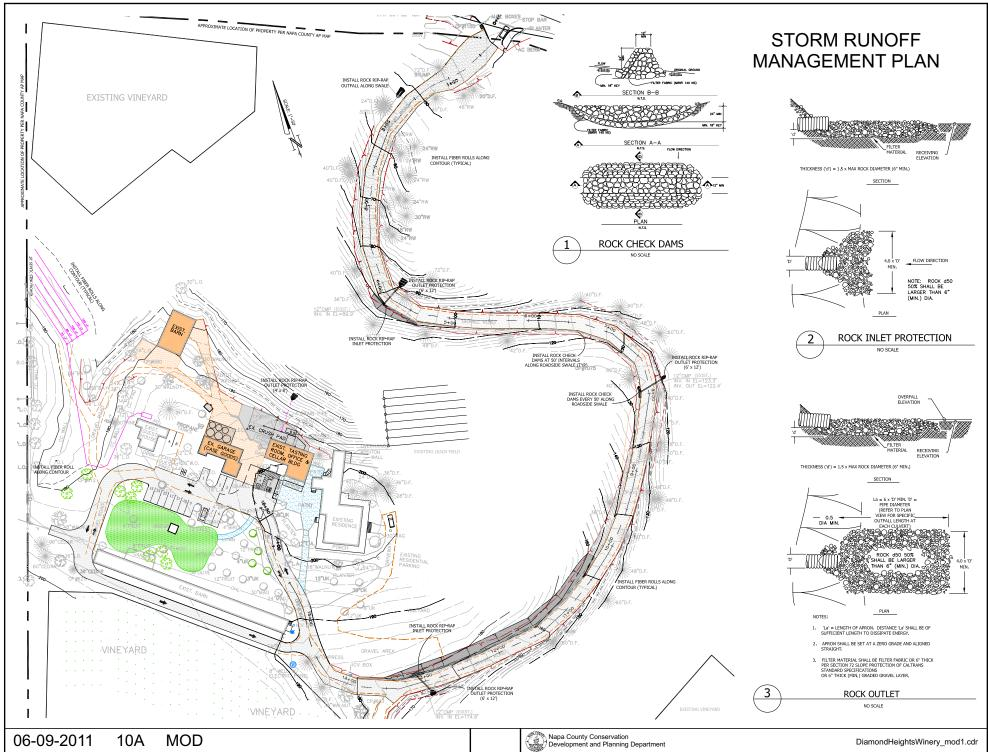


**GUEST HOUSE** 



MAIN RESIDENCE

# NON - WINERY STRUCTURE FLOOR PLANS











 $Diamond Heights Winery\_mod 1.cdr$ 





