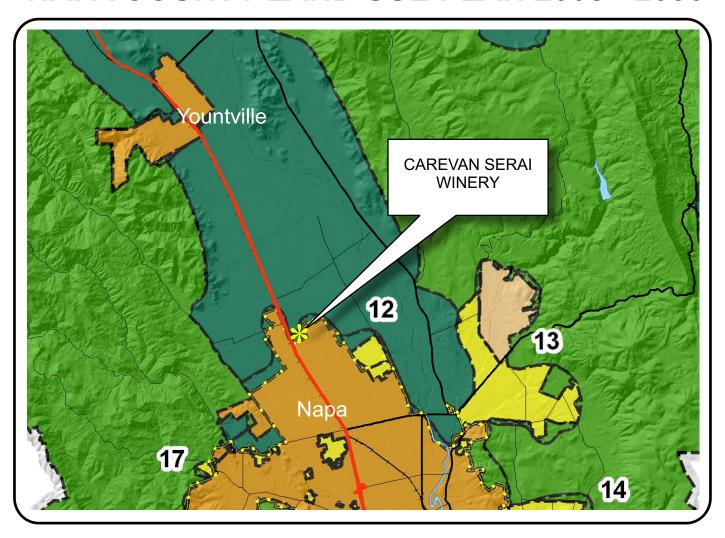
NAPA COUNTY LAND USE PLAN 2008 - 2030



LEGEND

URBANIZED OR NON-AGRICULTURAL

Cities

Urban Residential 🚜

Rural Residential *

Industrial

Public-Institutional

Study Area

OPEN SPACE

Agriculture, Watershed & Open Space

Agricultural Resource

See Action Item AG/LU-114.1 regarding agriculturally zoned areas within these land use designations

APN
036-180-041
04-11-2011
5C MOI

TRANSPORTATION

Mineral Resource

---- Railroad

Limited Access Highway

Major Road

—— Secondary Road

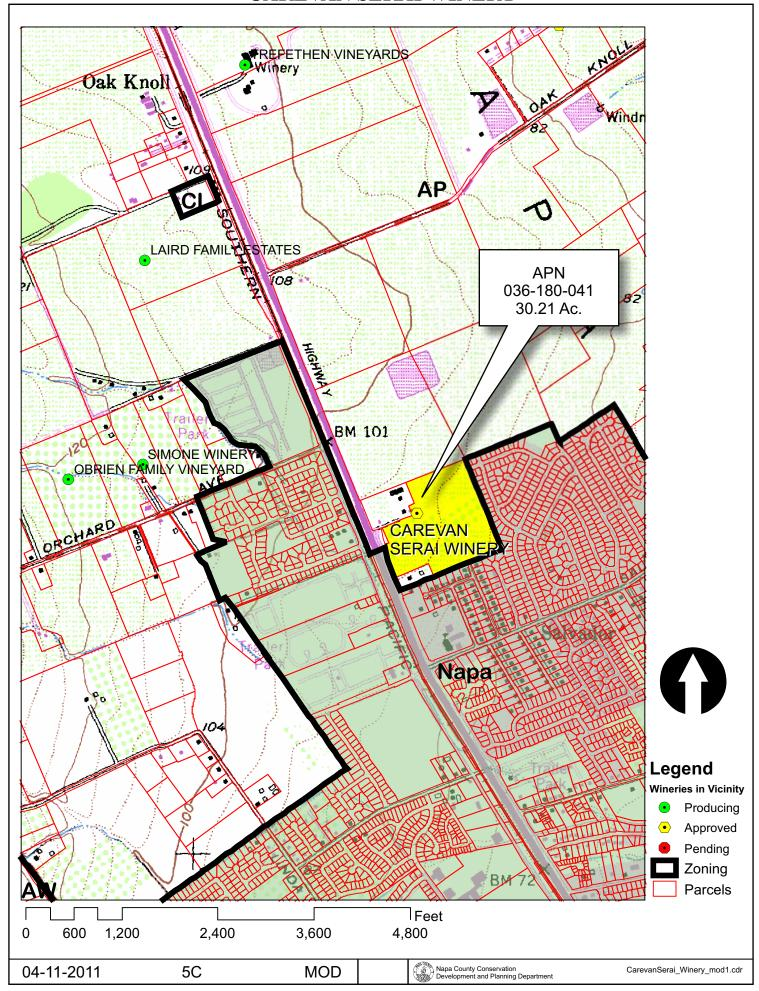
—— Airport

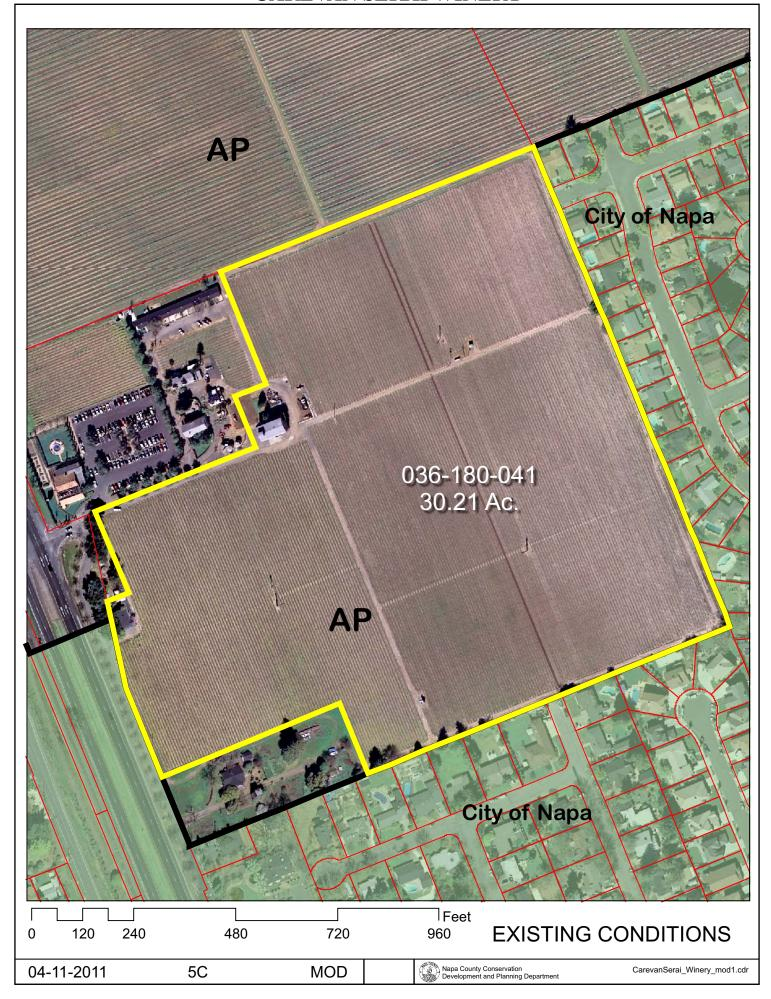
Airport Clear Zone

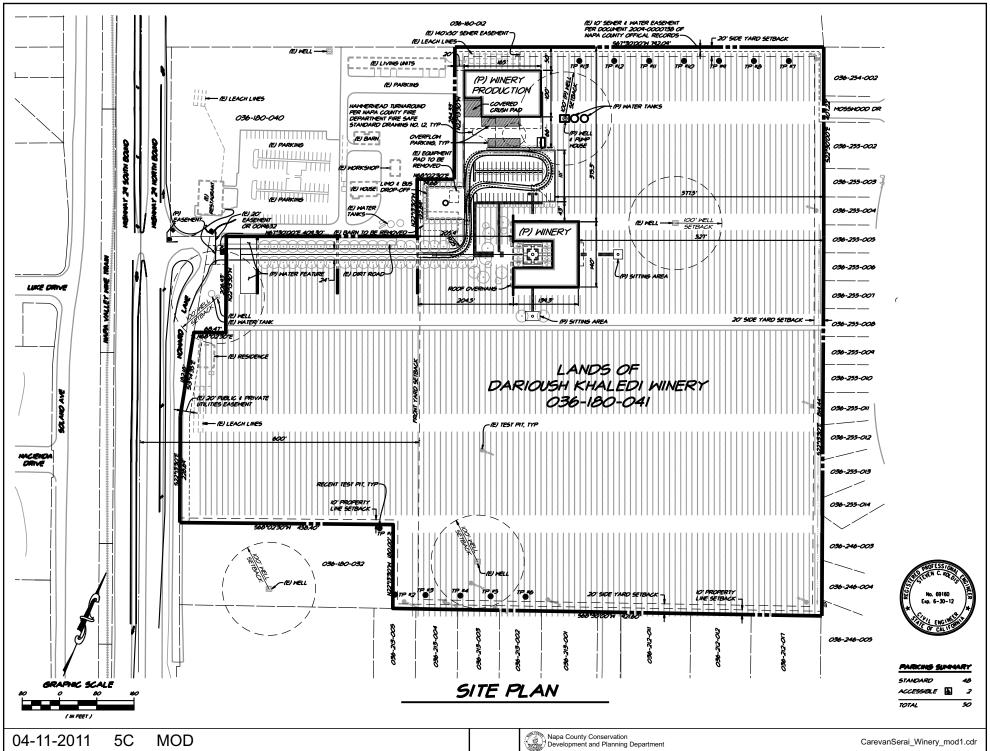
Landfill - General Plan

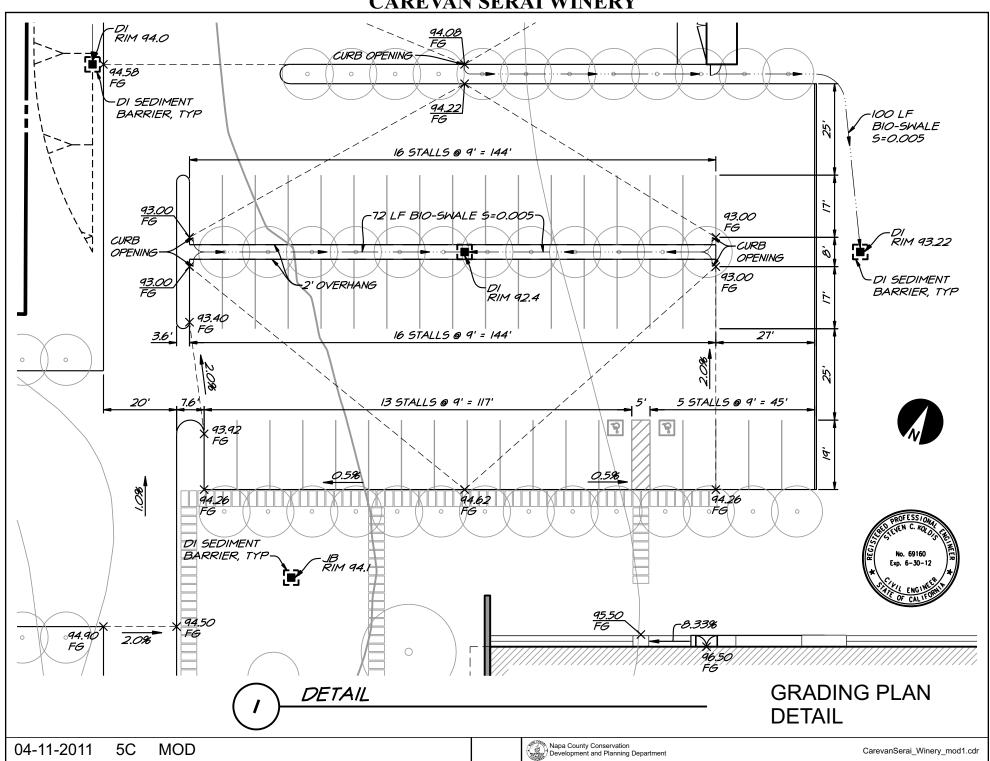


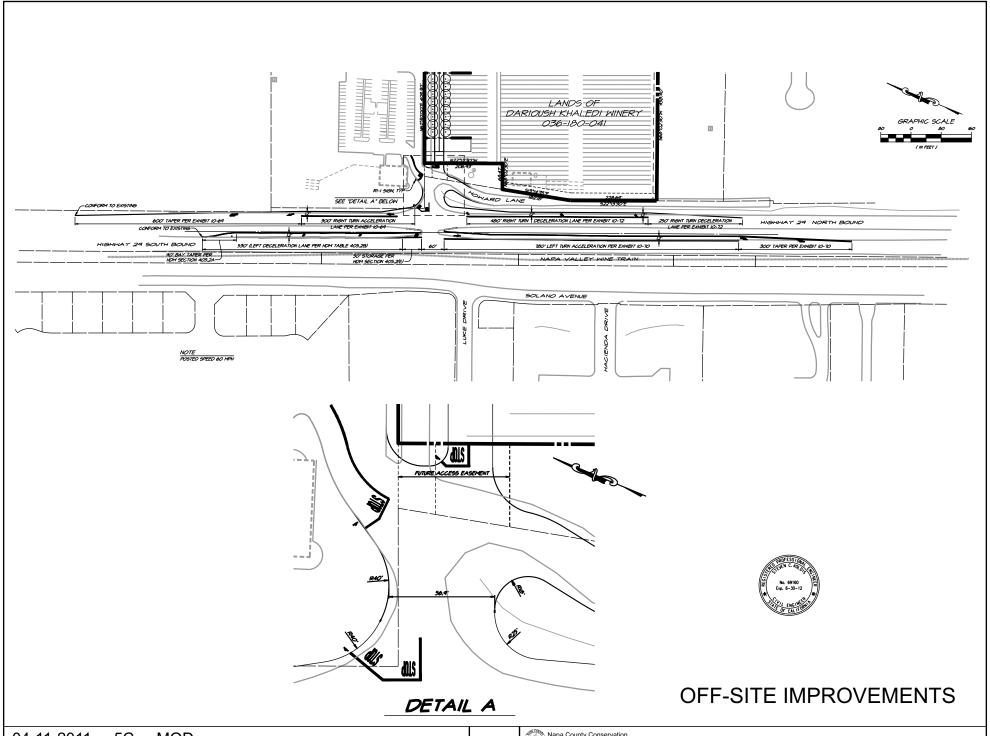


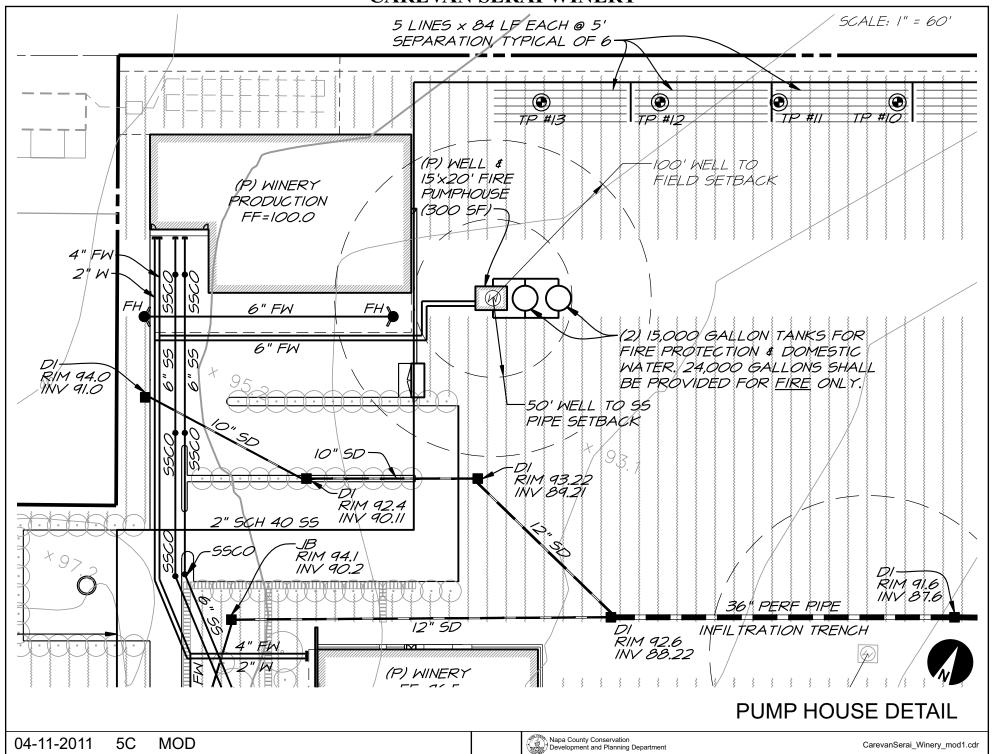


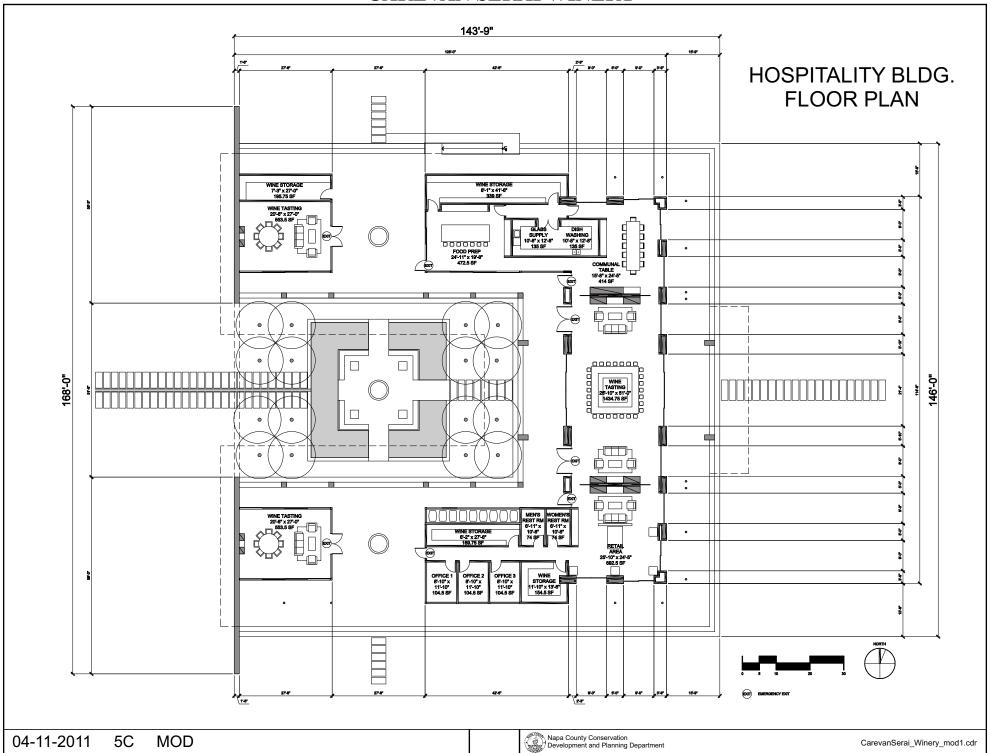


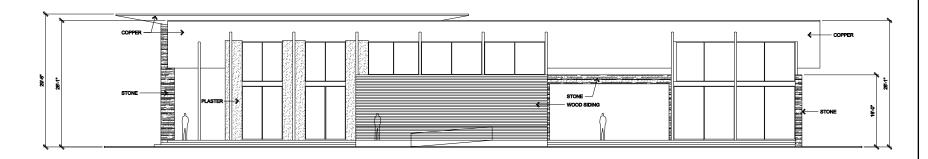




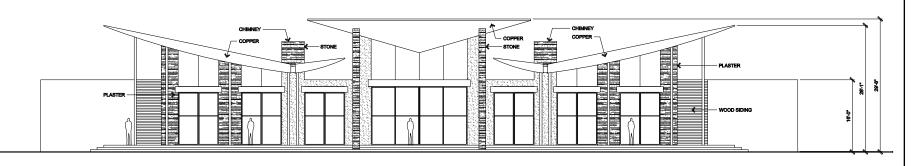






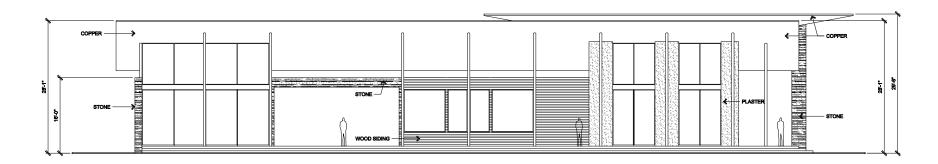


HOSPITALITY BUILDING - NORTH ELEVATION

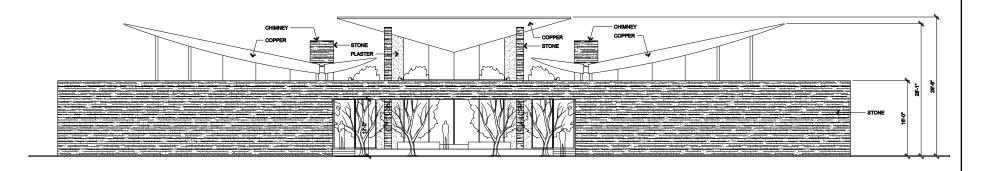


HOSPITALITY BUIDLING - EAST ELEVATION



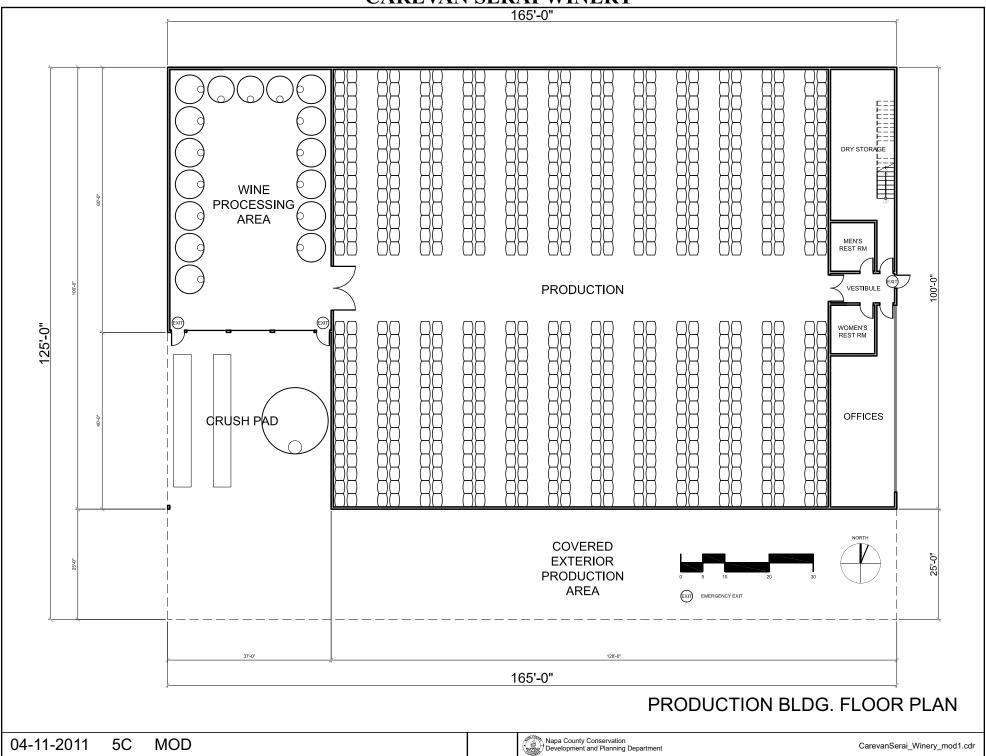


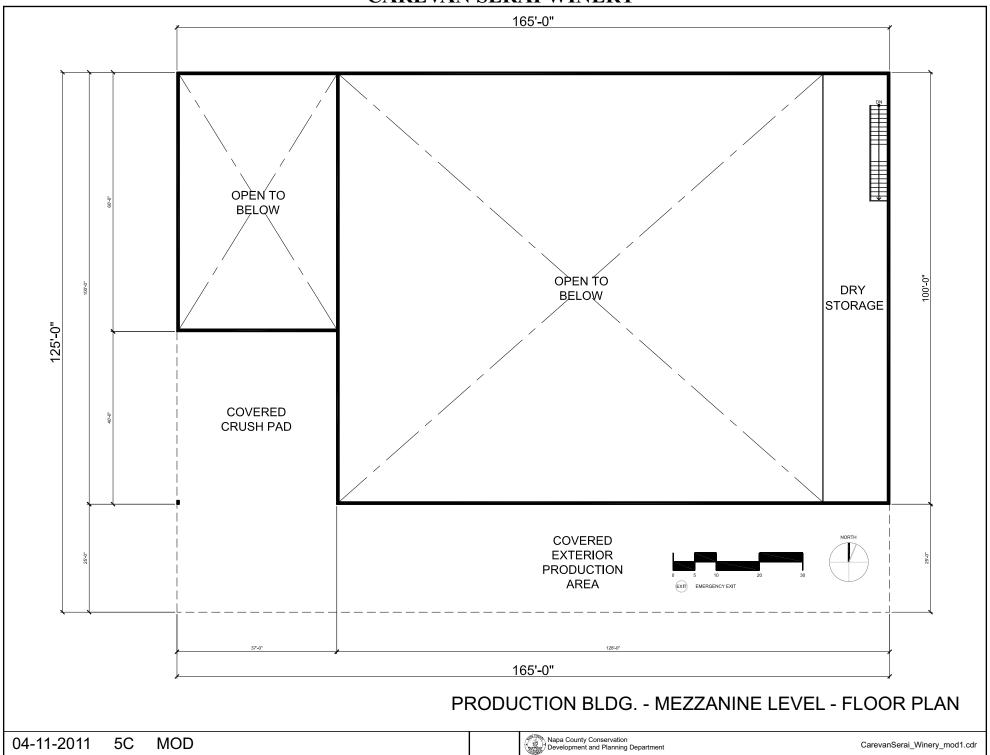
HOSPITALITY BUILDING - SOUTH ELEVATION

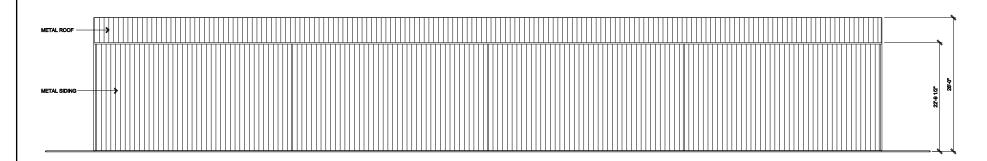


HOSPITALITY BUILDING - WEST ELEVATION

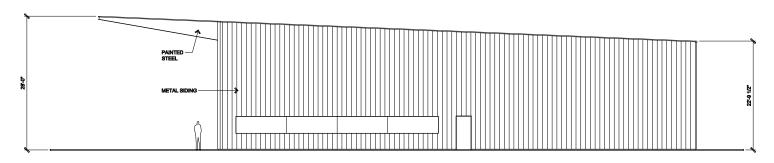








WINERY PRODUCTION - NORTH ELEVATION

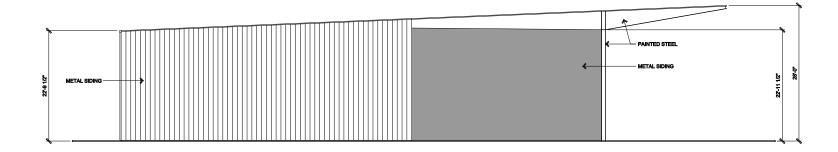


WINERY PRODUCTION - EAST ELEVATION





WINERY PRODUCTION - SOUTH ELEVATION



WINERY PRODUCTION - WEST ELEVATION



