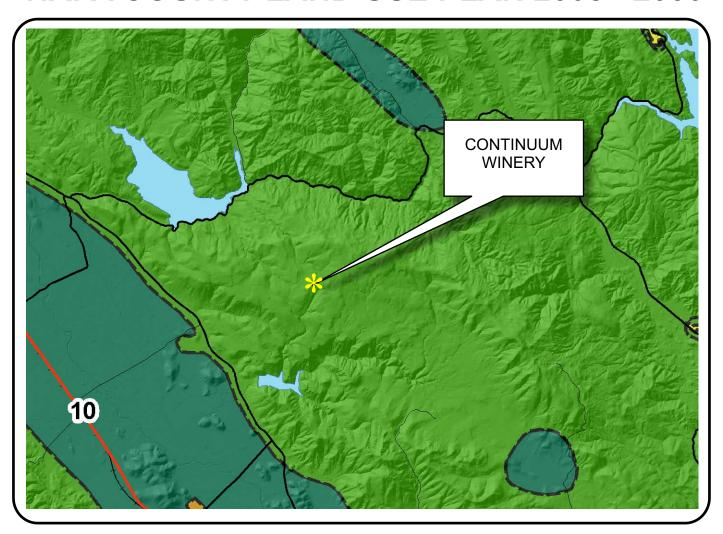
NAPA COUNTY LAND USE PLAN 2008 - 2030



LEGEND

APN

032-010-060

02-22-2011

MOD

URBANIZED OR NON-AGRICULTURAL

Cities

Urban Residential 🐅

Rural Residential *

Industrial

Public-Institutional

Study Area

OPEN SPACE

Agriculture, Watershed & Open Space

Agricultural Resource

See Action Item AG/LU-114.1 regarding agriculturally zoned areas within these land use designations

TRANSPORTATION

Mineral Resource

---- Railroad

Limited Access Highway

Major Road

—— Secondary Road

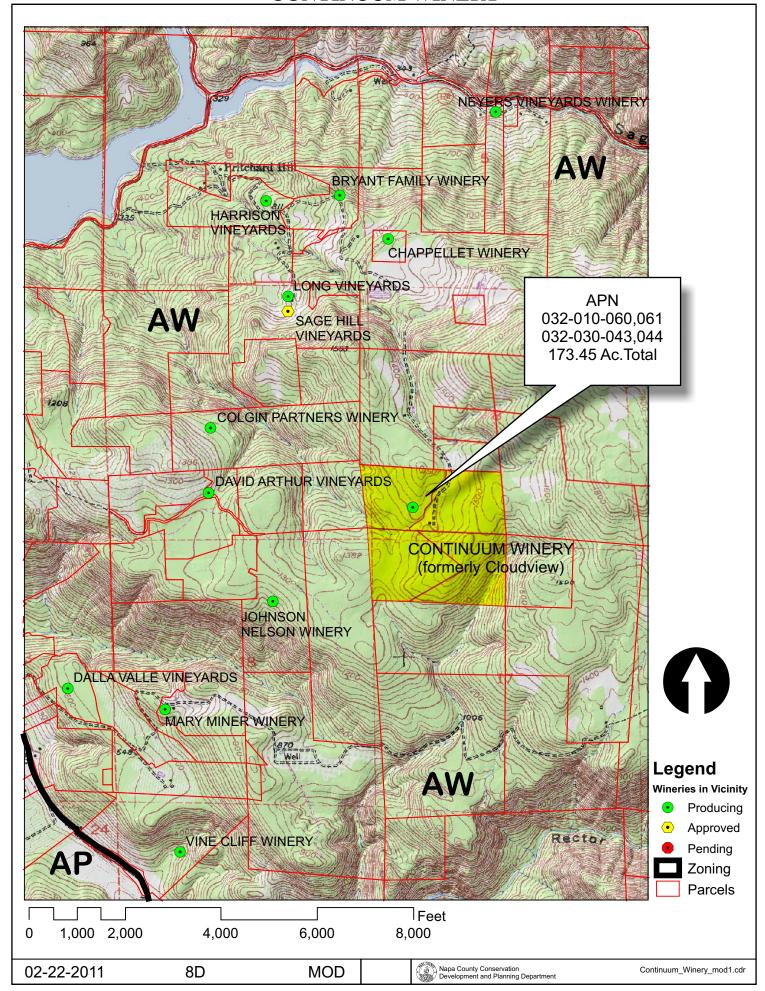
—— Airport

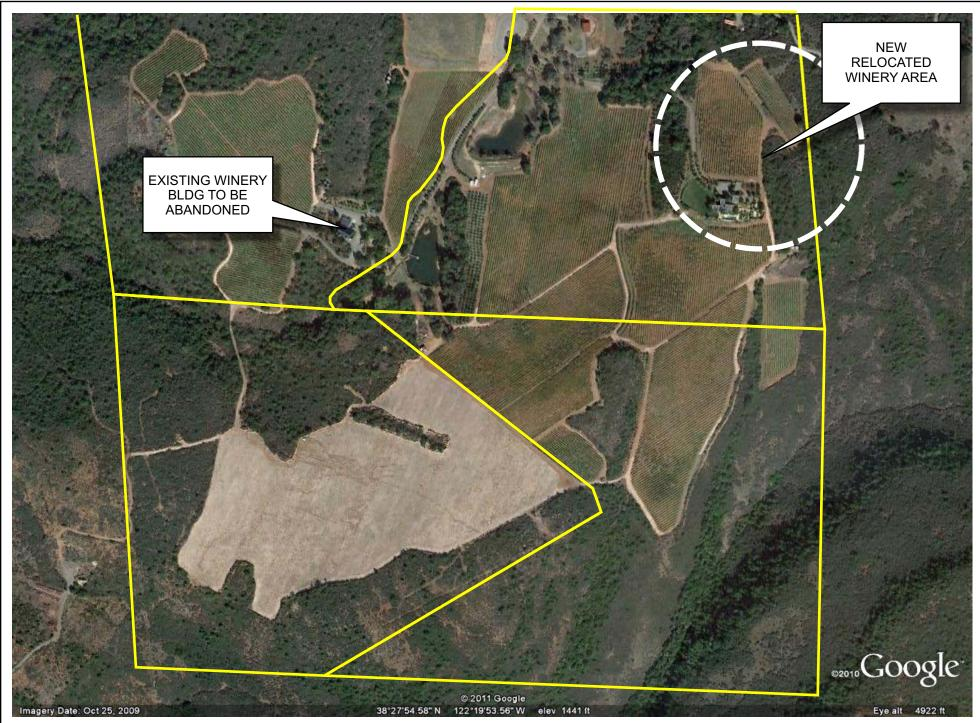
Airport Clear Zone

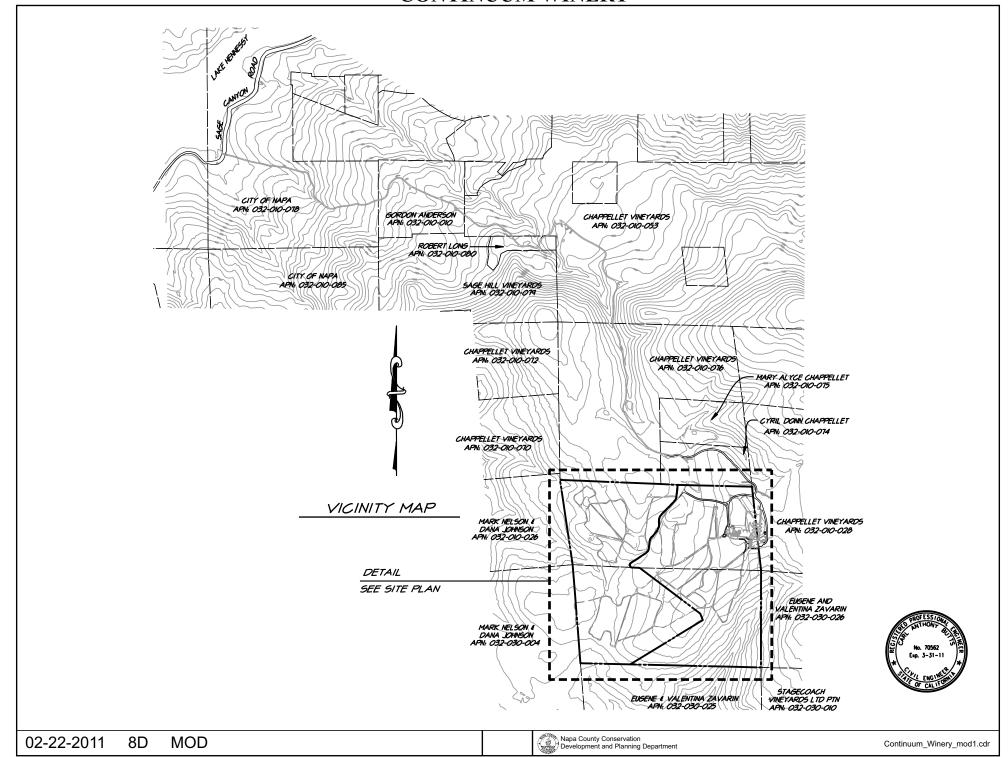
Landfill - General Plan

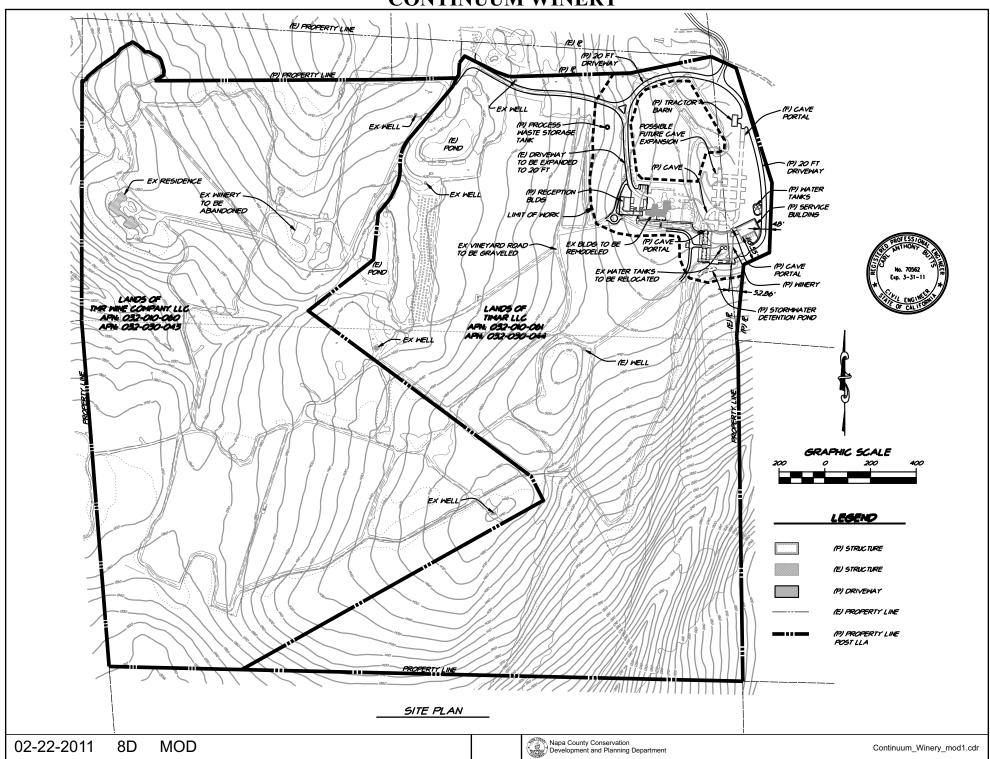


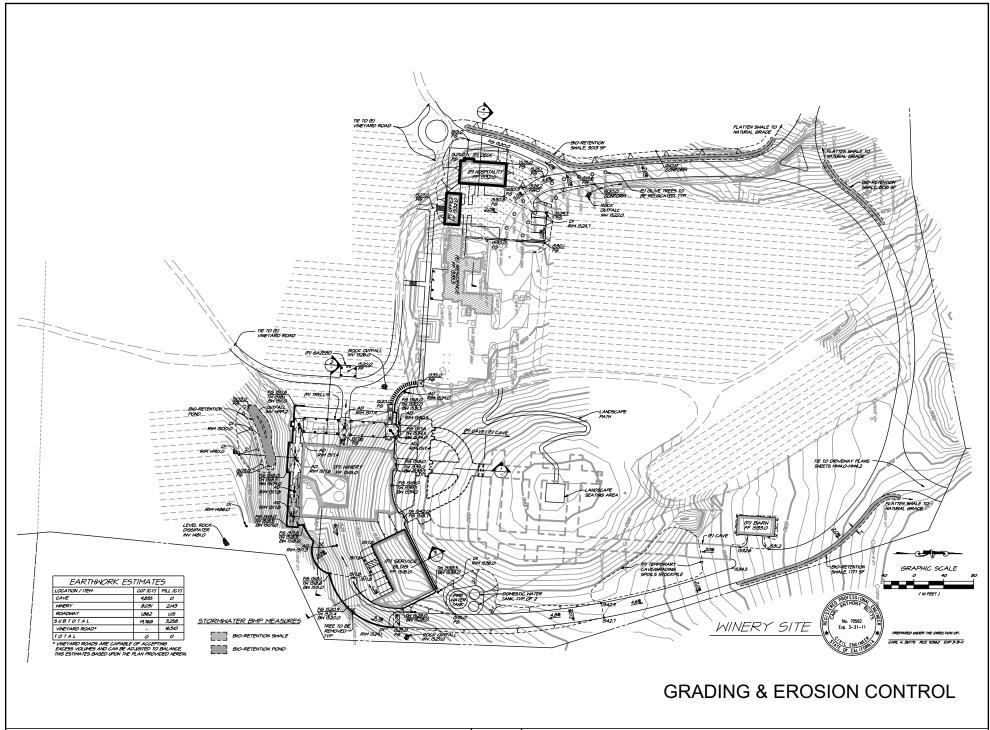


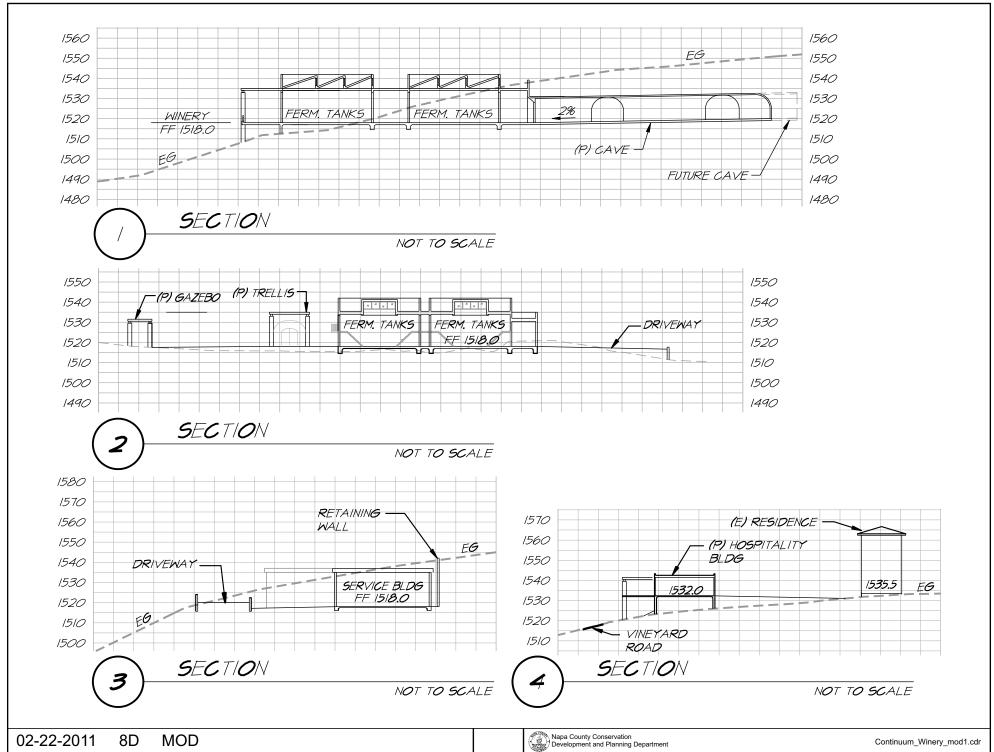


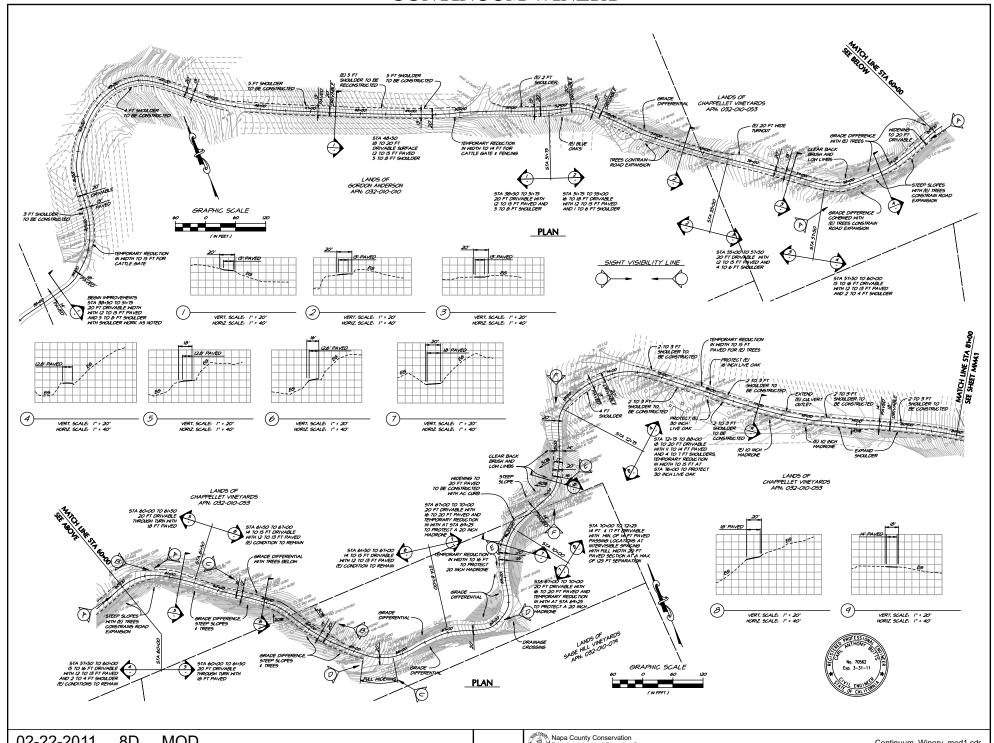


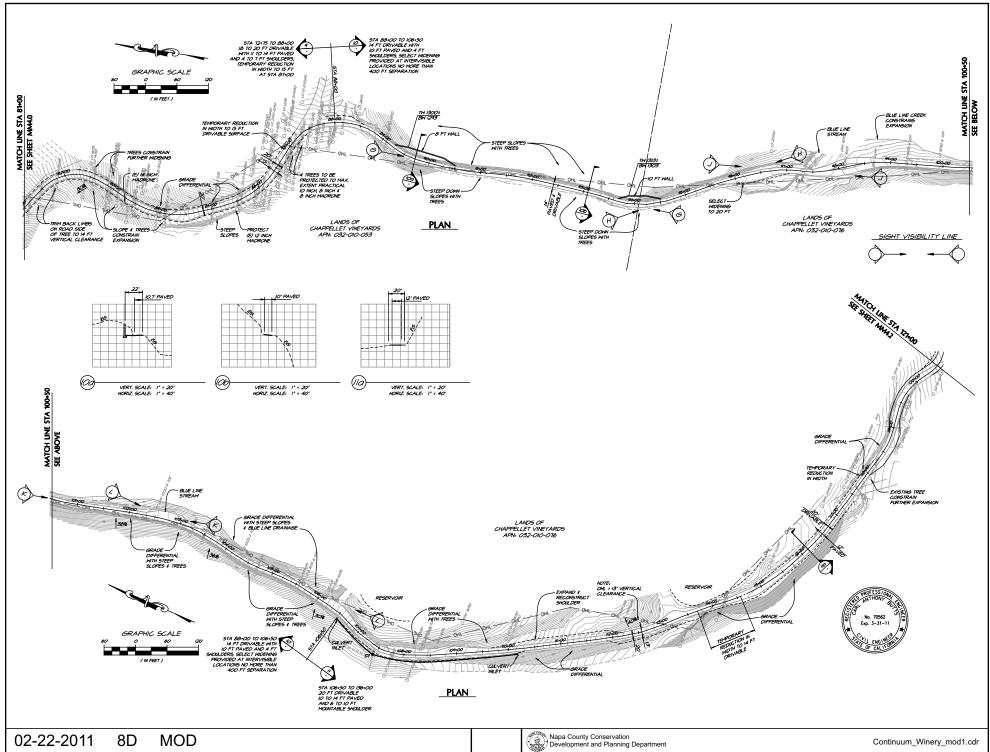


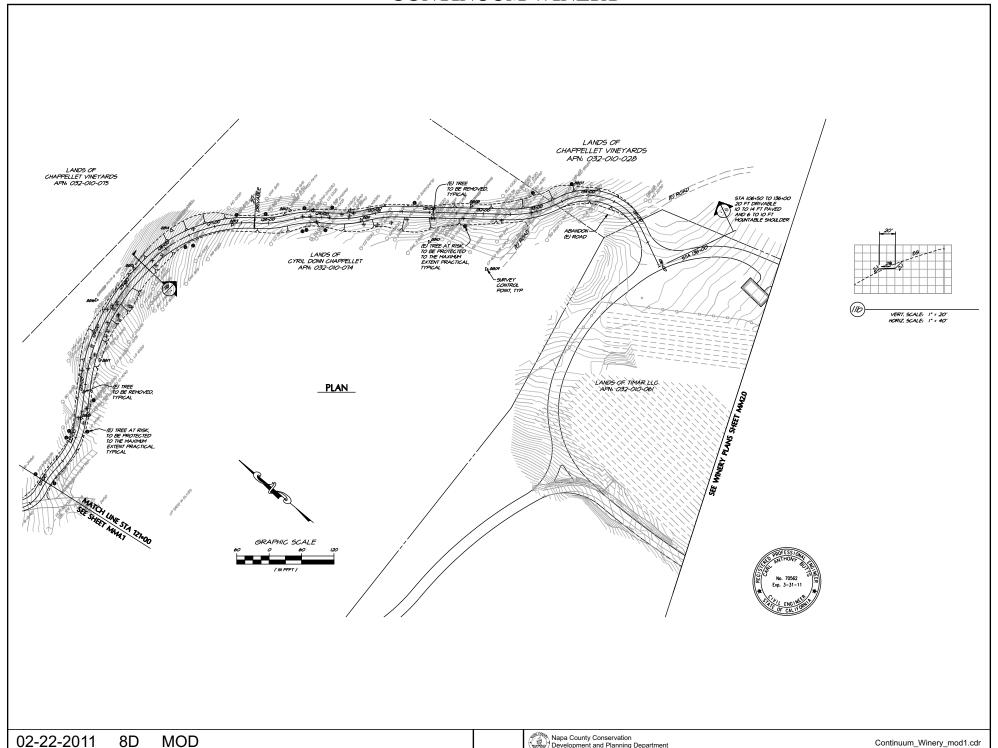


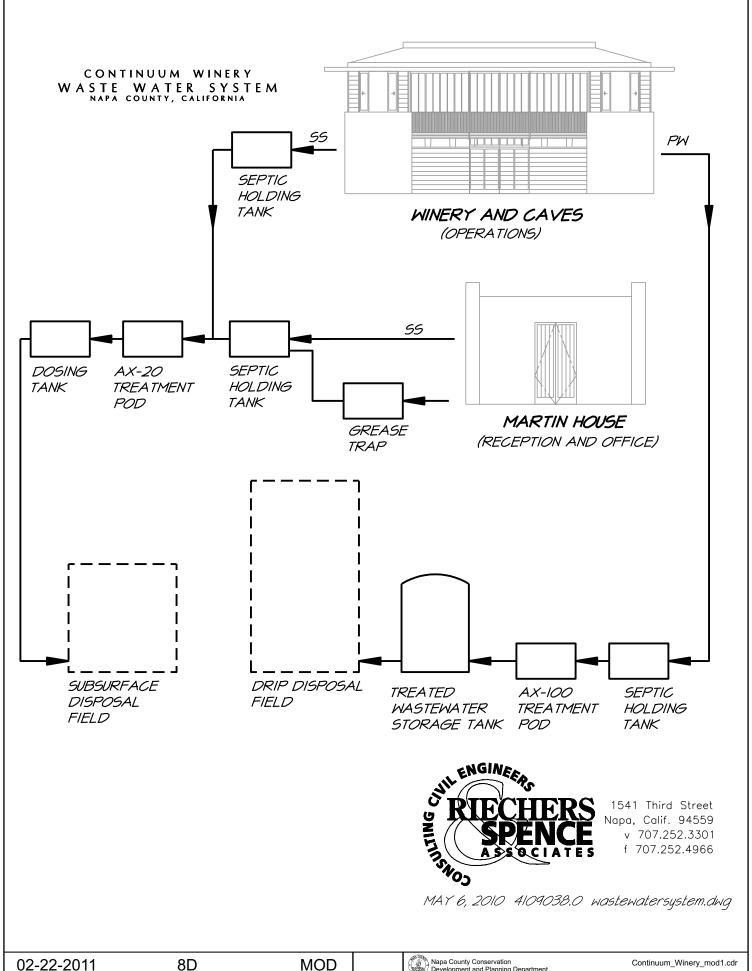




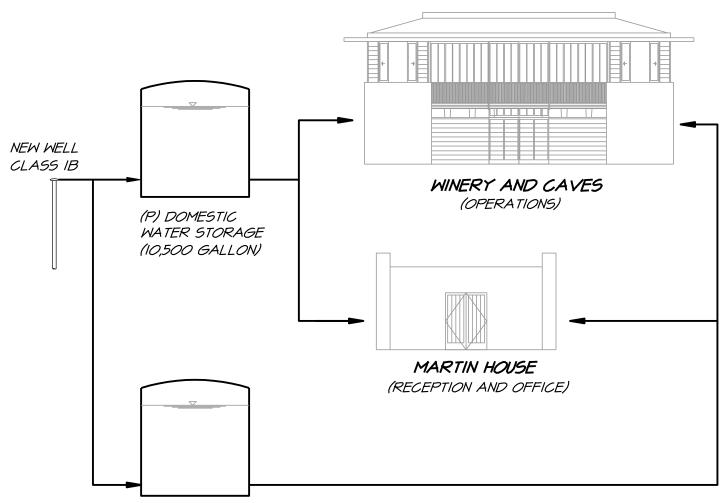








CONTINUUM WINERY WATER SYSTEM NAPA COUNTY, CALIFORNIA



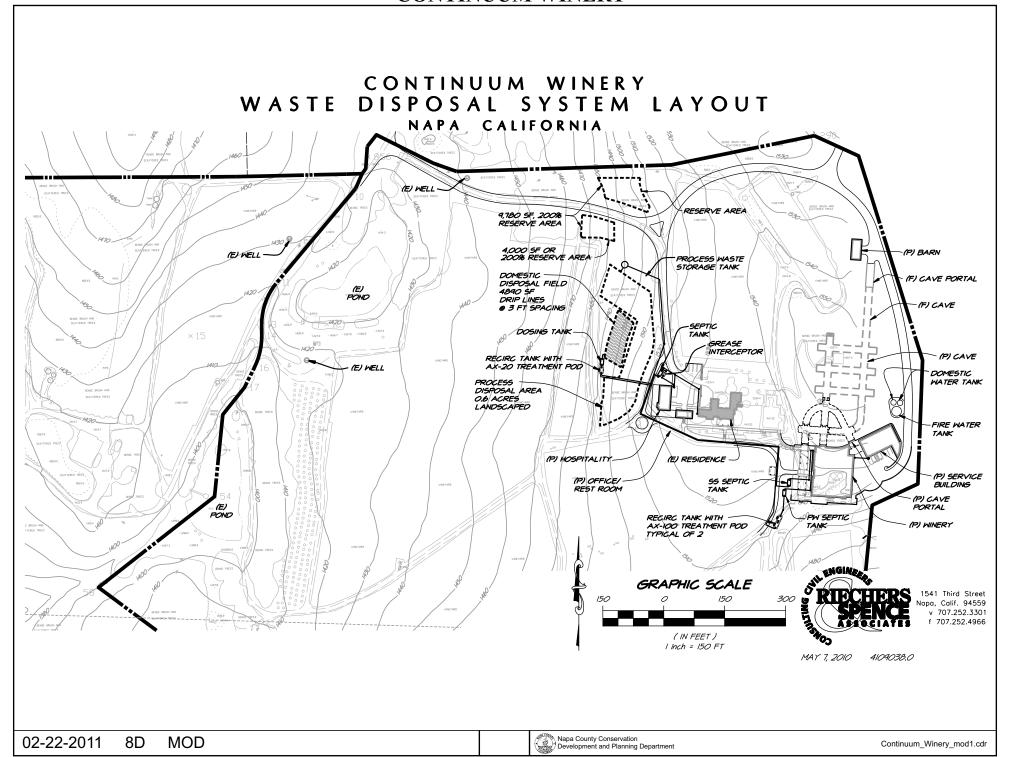
(P) FIRE WATER STORAGE (SIZE AS REQ'D BY CALFIRE)

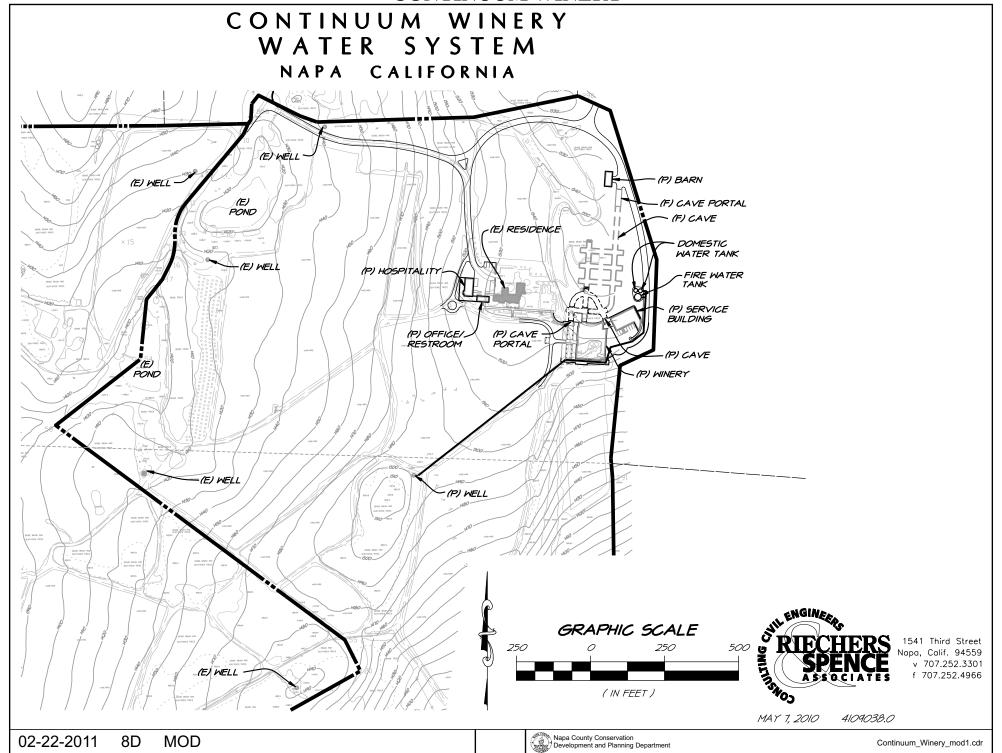


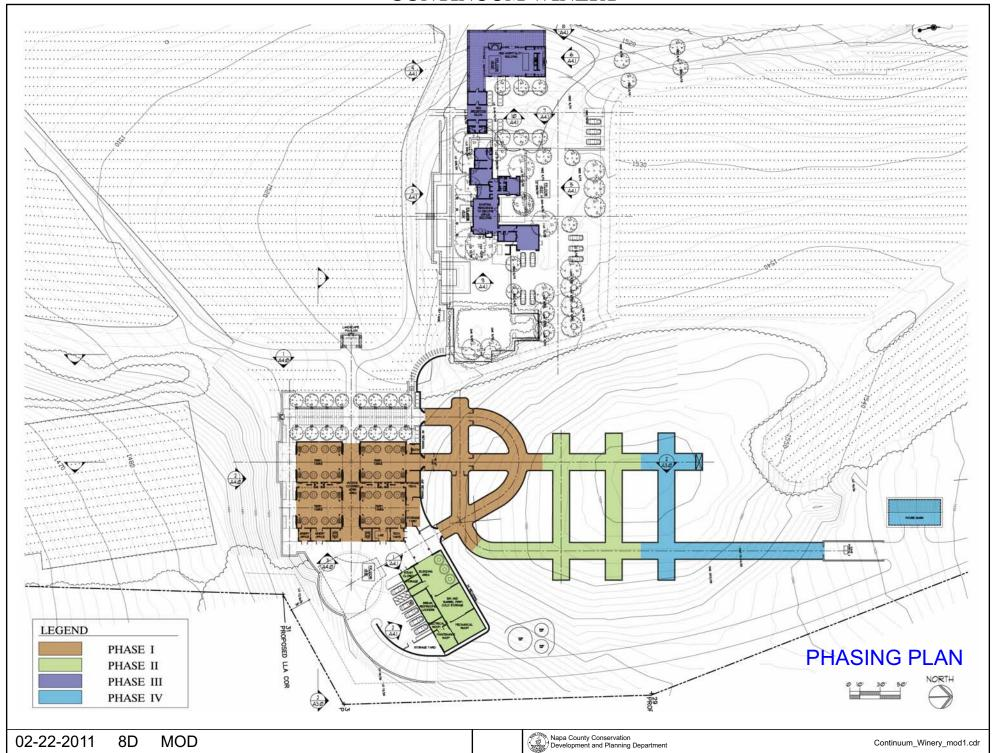
1541 Third Street Napa, Calif. 94559 v 707.252.3301 f 707.252.4966

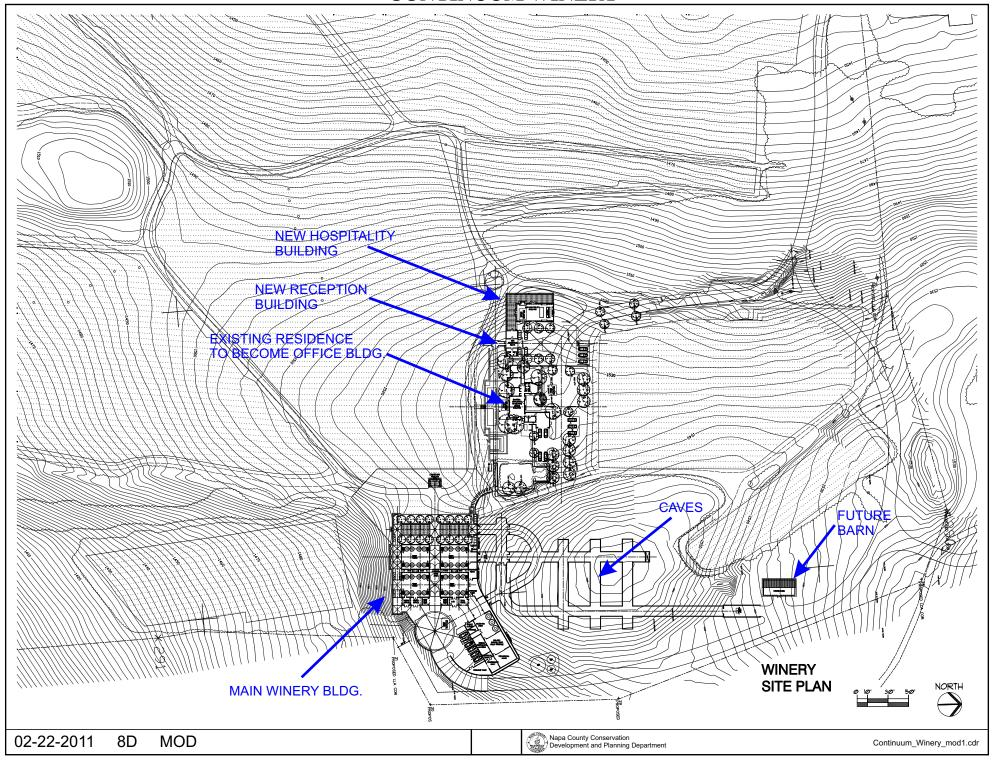
MAY 6, 2010 4109038.0

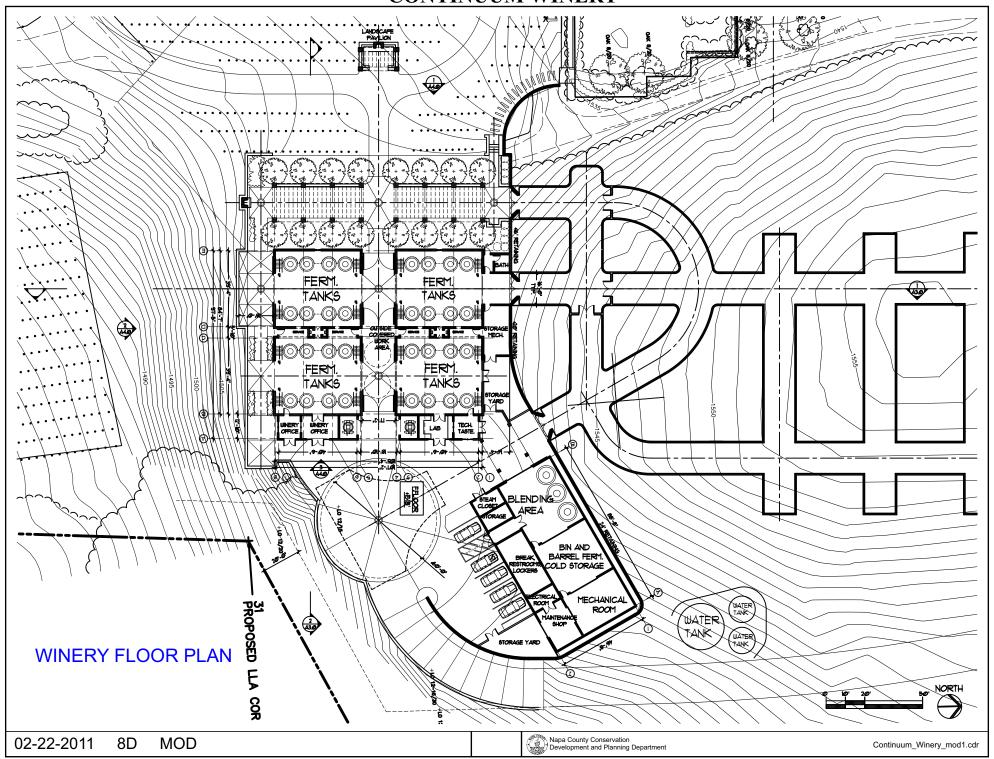
watersystem.dwg

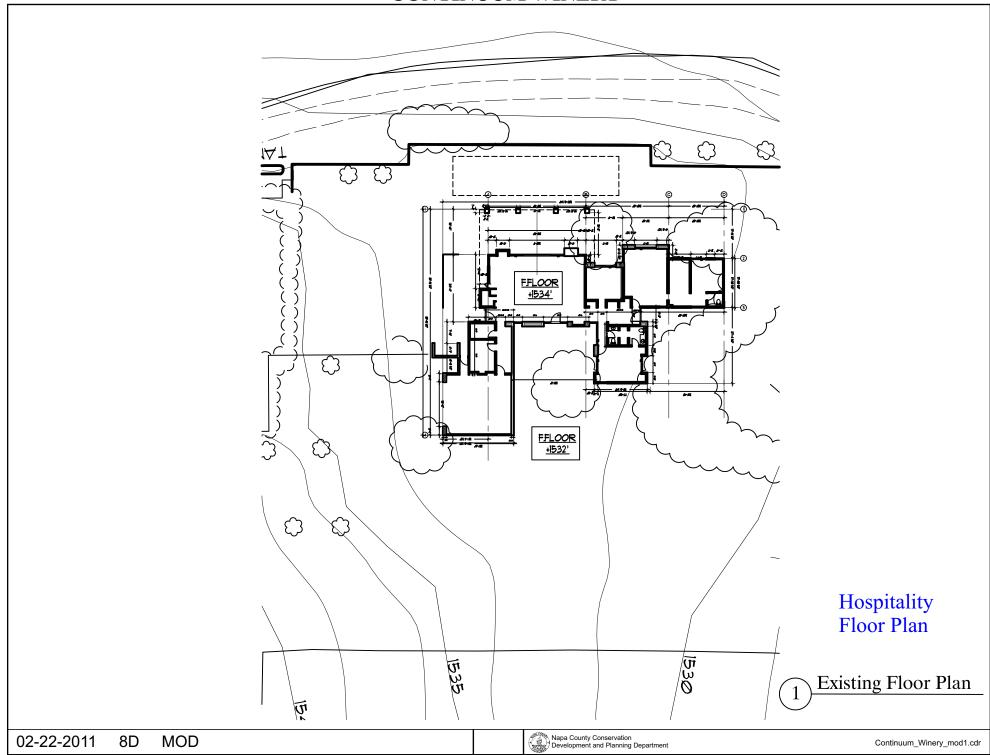


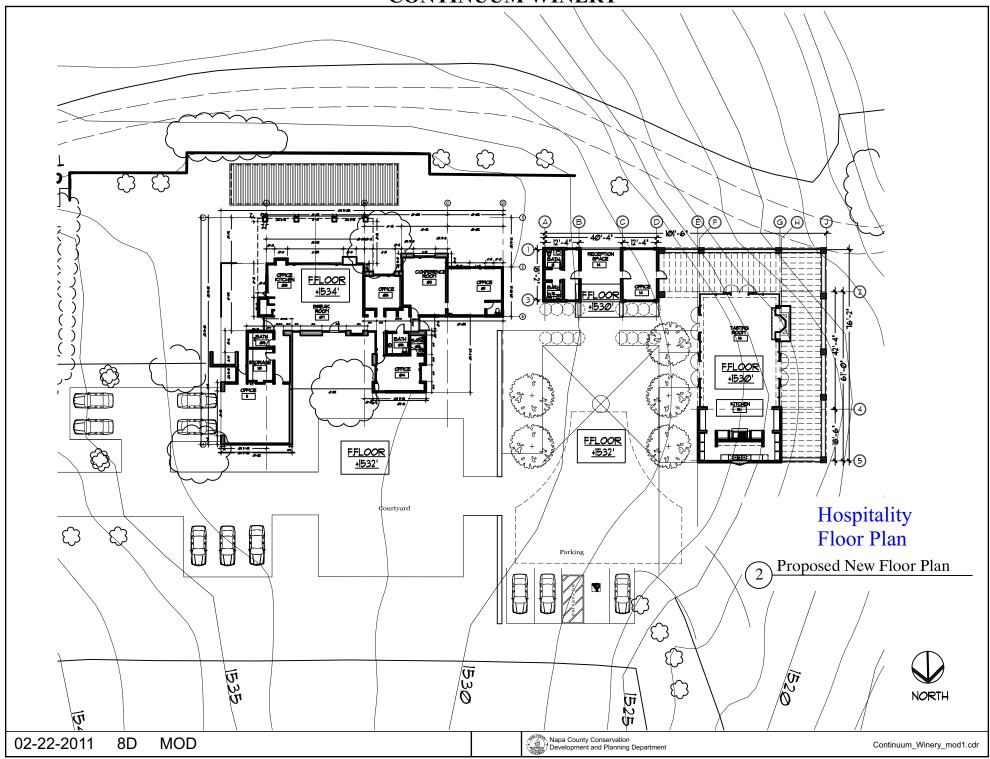


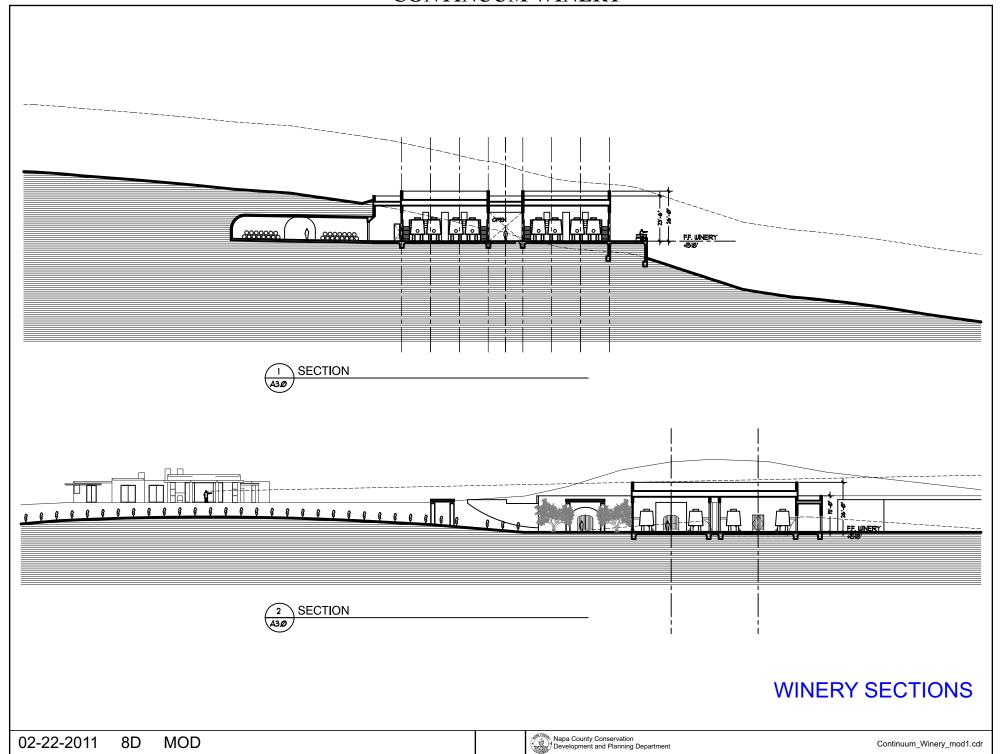


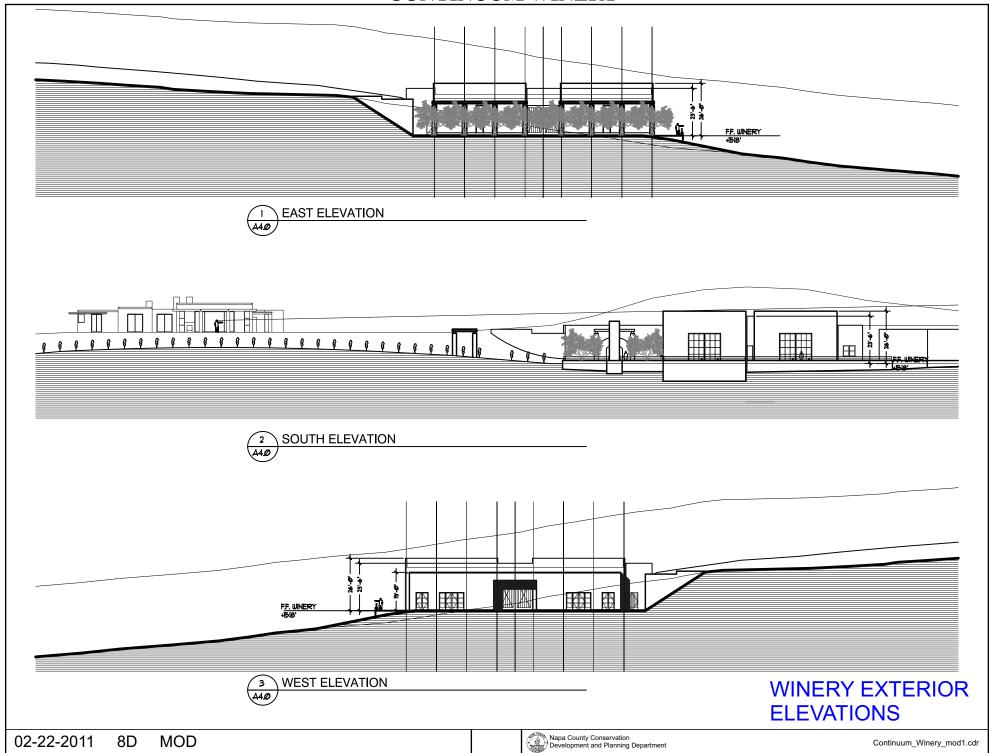


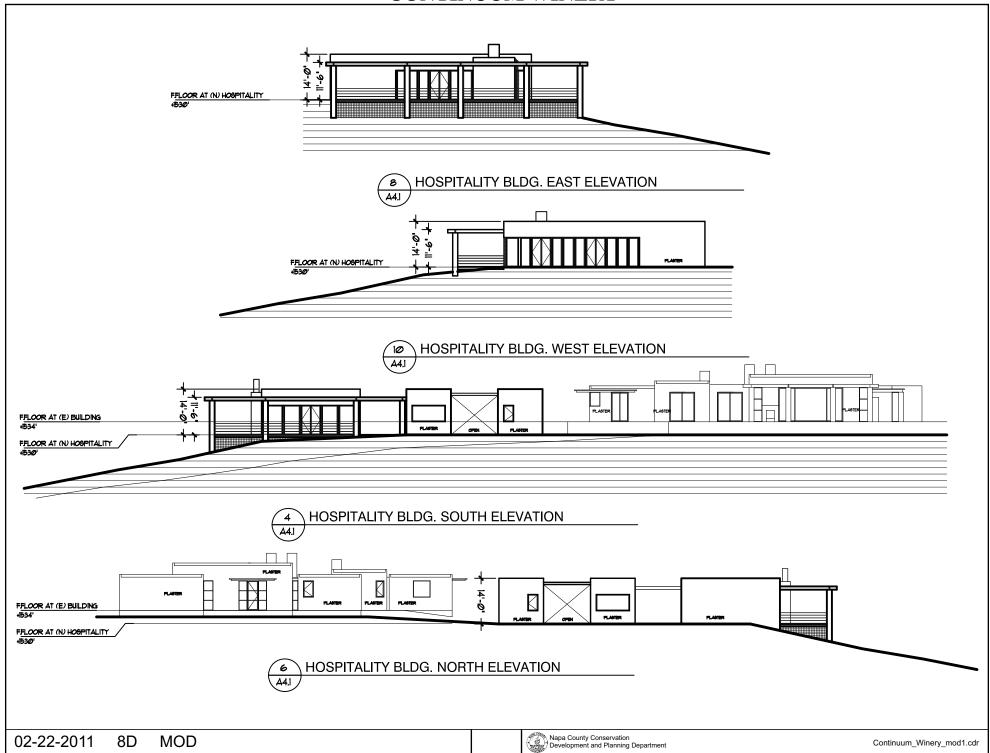


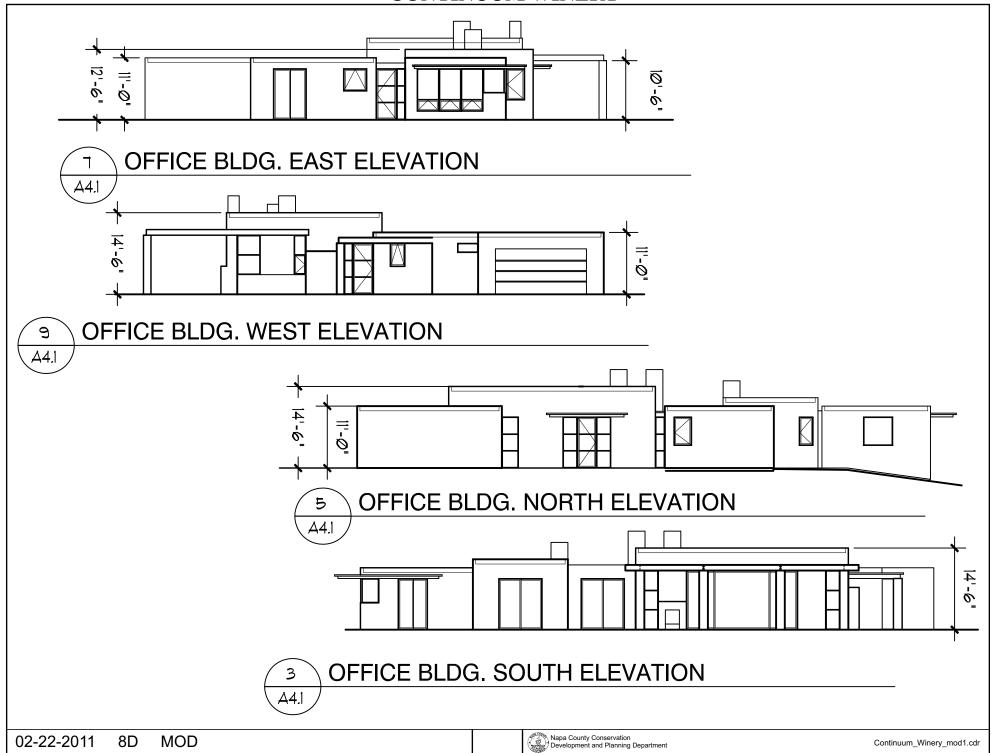


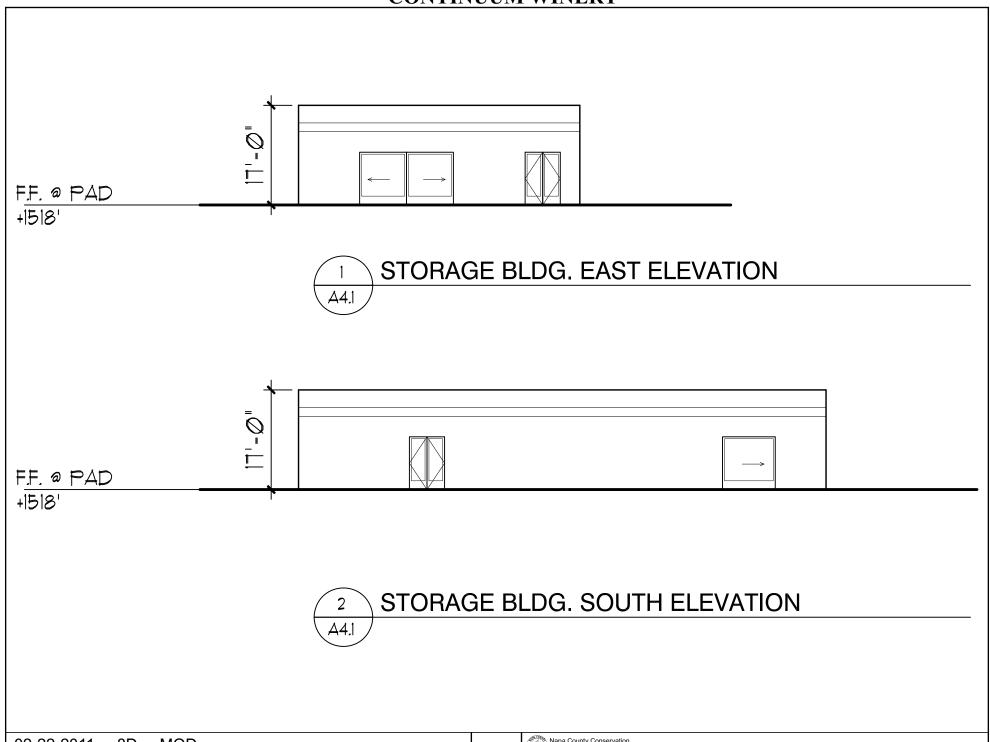
















MOD





MOD

Continuum_Winery_mod1.cdr



MOD



MOD