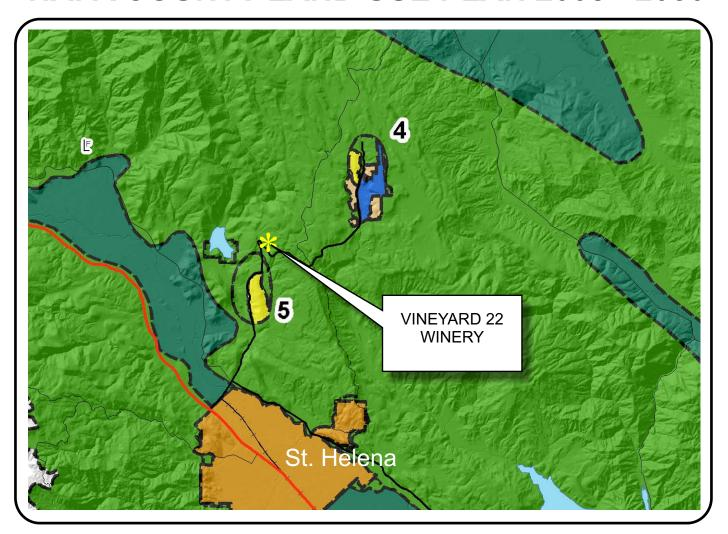
NAPA COUNTY LAND USE PLAN 2008 - 2030



LEGEND

URBANIZED OR NON-AGRICULTURAL

Cities

Urban Residential **

Rural Residential **

Industrial

Public-Institutional

Study Area

OPEN SPACE

Agriculture, Watershed & Open Space

Agricultural Resource

APN 021-420-015 * See Action Item AG/LU-114.1 regarding agriculturally zoned areas within these land use designations 11-08-2010

TRANSPORTATION

Mineral Resource

Railroad

Limited Access Highway

Major Road

Secondary Road

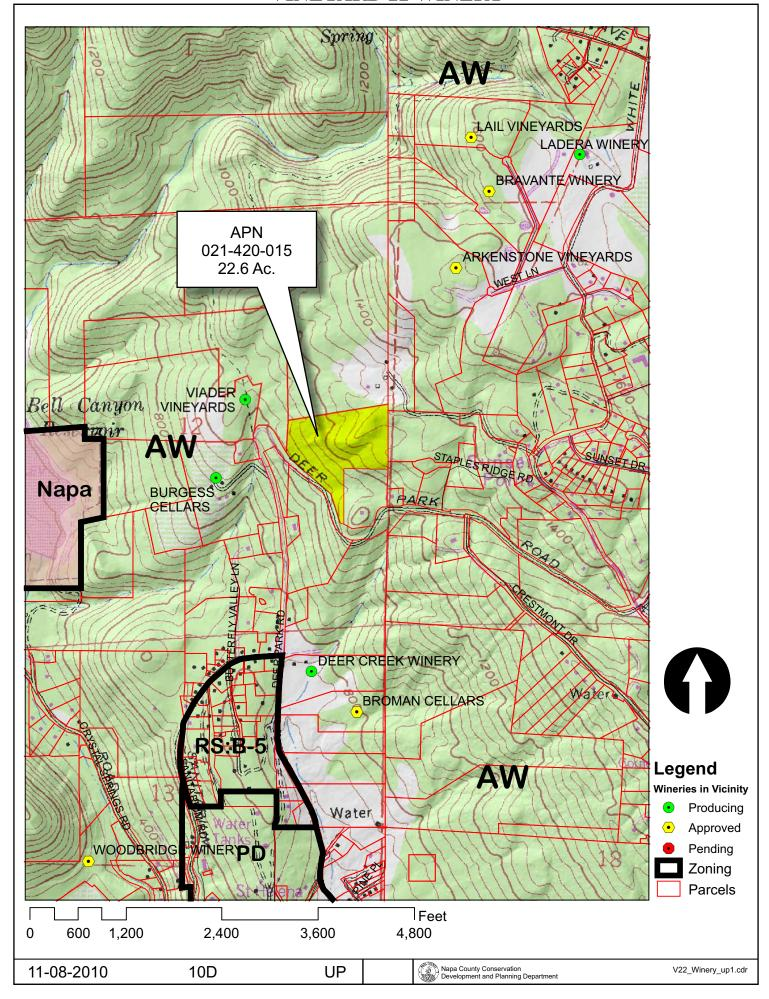
Airport

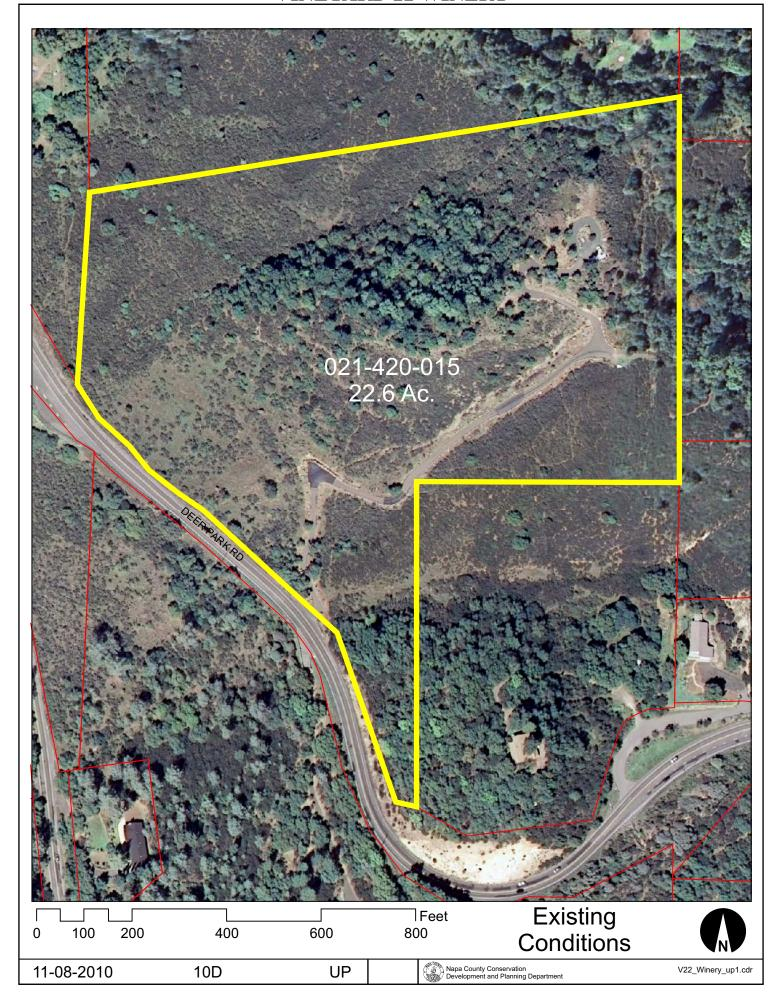
Airport Clear Zone

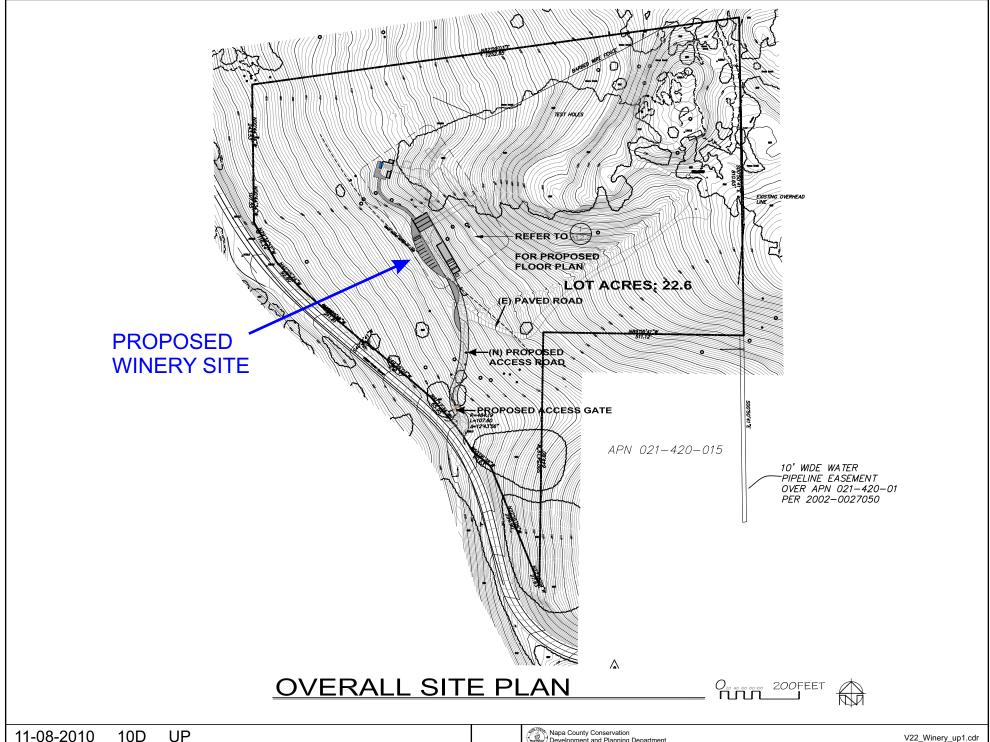
Landfill - General Plan

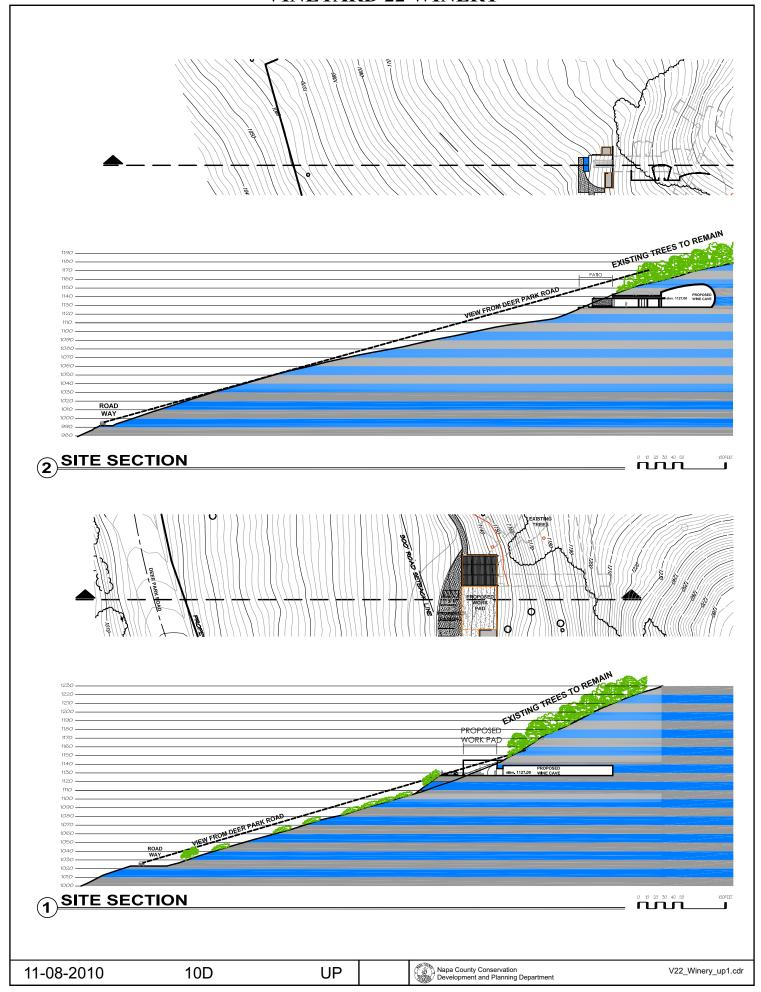


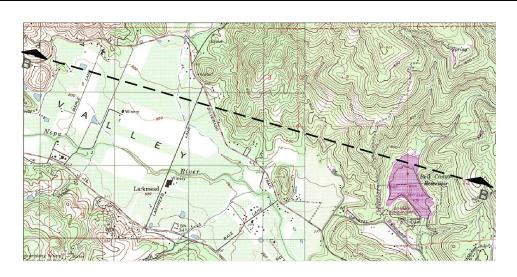








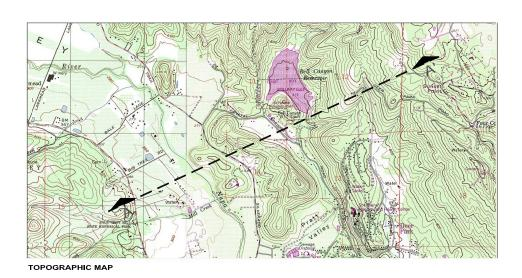







VIEW SHED SCALE: N.T.S.

VSS01

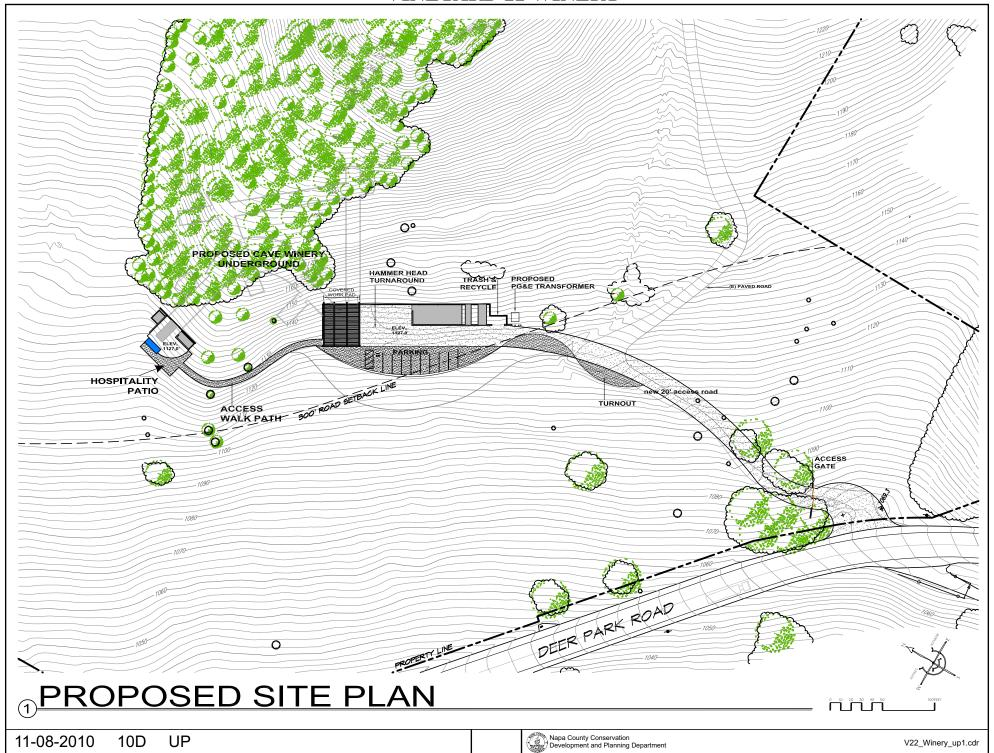


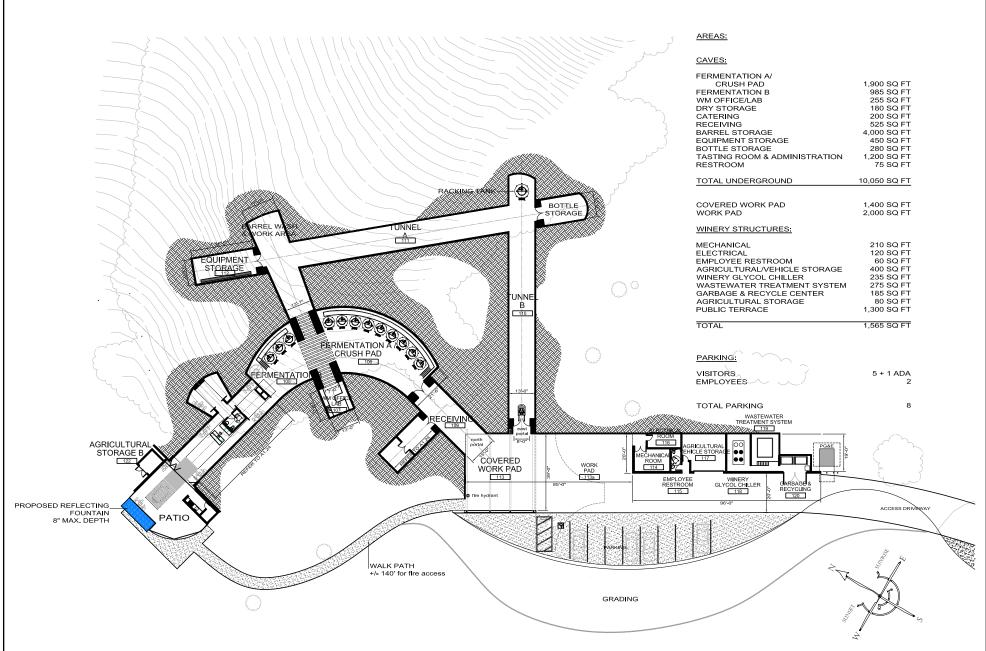


3 VIEW SHED VSS02
SCALE: N.T.S.

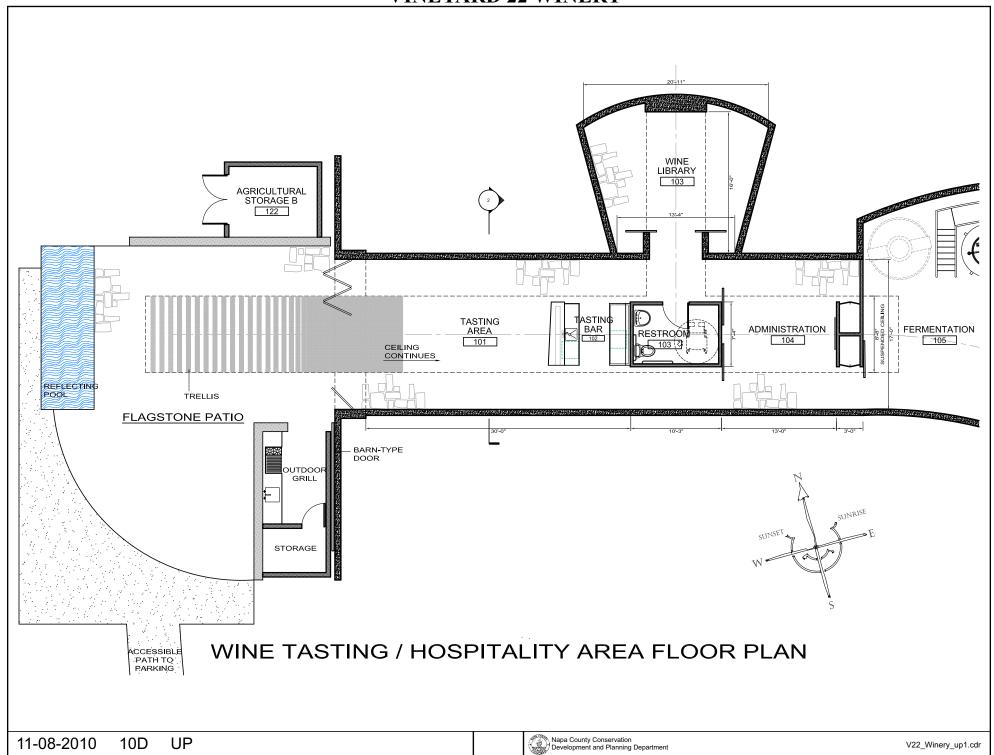
UP

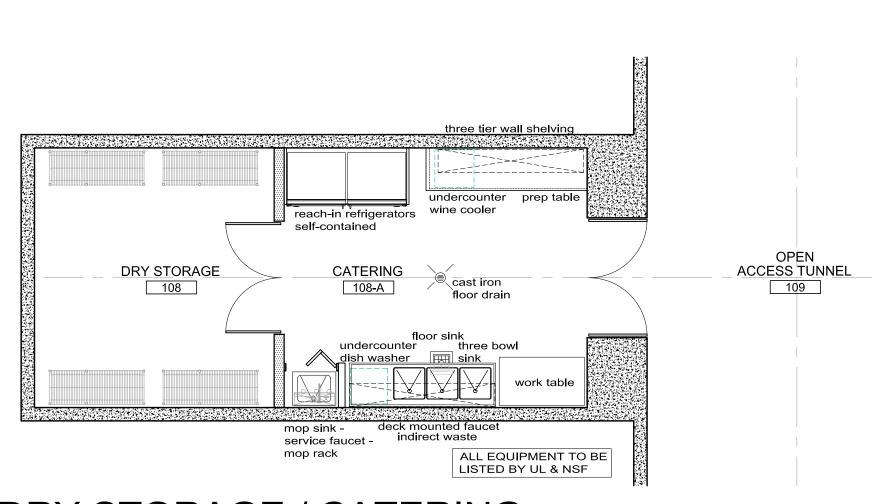
Napa County Conservation Development and Planning Department





PROPOSED CAVE FLOOR PLAN





DRY STORAGE / CATERING





VIEW FROM HOSPITALITY PATIO



VIEW FROM WORK PAD & PARKING

UP



3 VIEW FROM DEER PARK RD

UP

