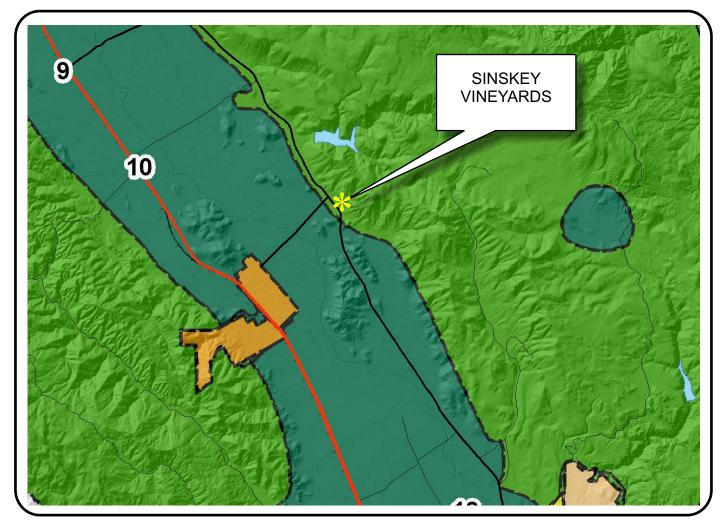
NAPA COUNTY LAND USE PLAN 2008 - 2030



LEGEND

URBANIZED OR NON-AGRICULTURAL

Cities Urban Residential * Rural Residential * Industrial Public-Institutional Study Area OPEN SPACE

Agricultural Resource

See Action Item AG/LU-114.1 regarding agriculturally zoned areas within these land use designations

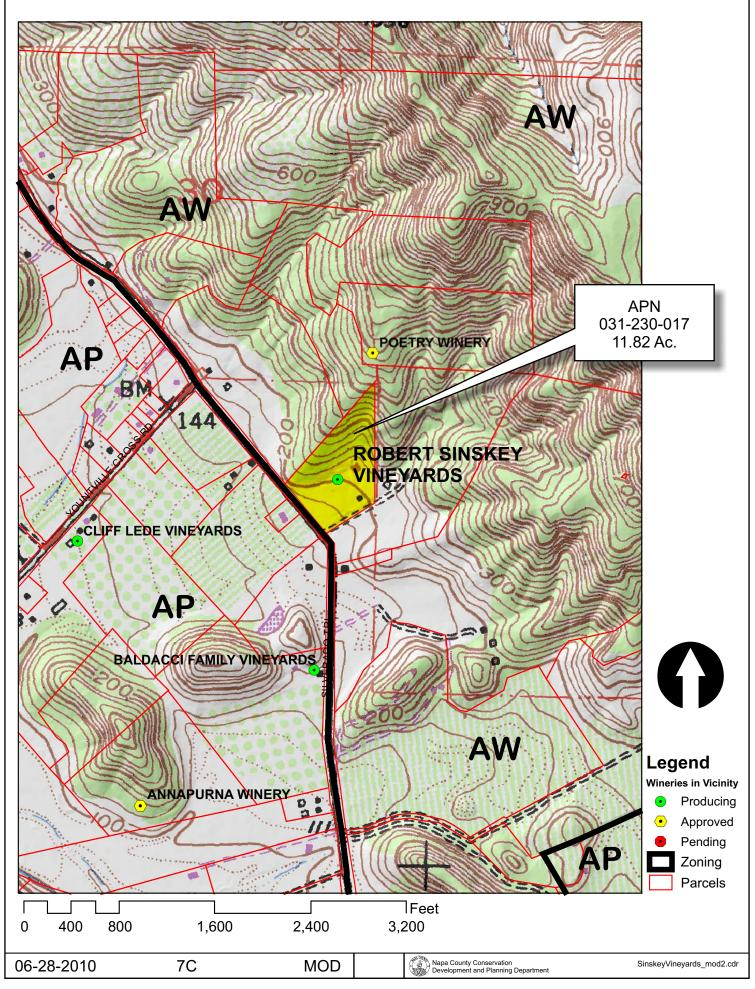
APN 031-230-017 06-28-2010 7C MOD

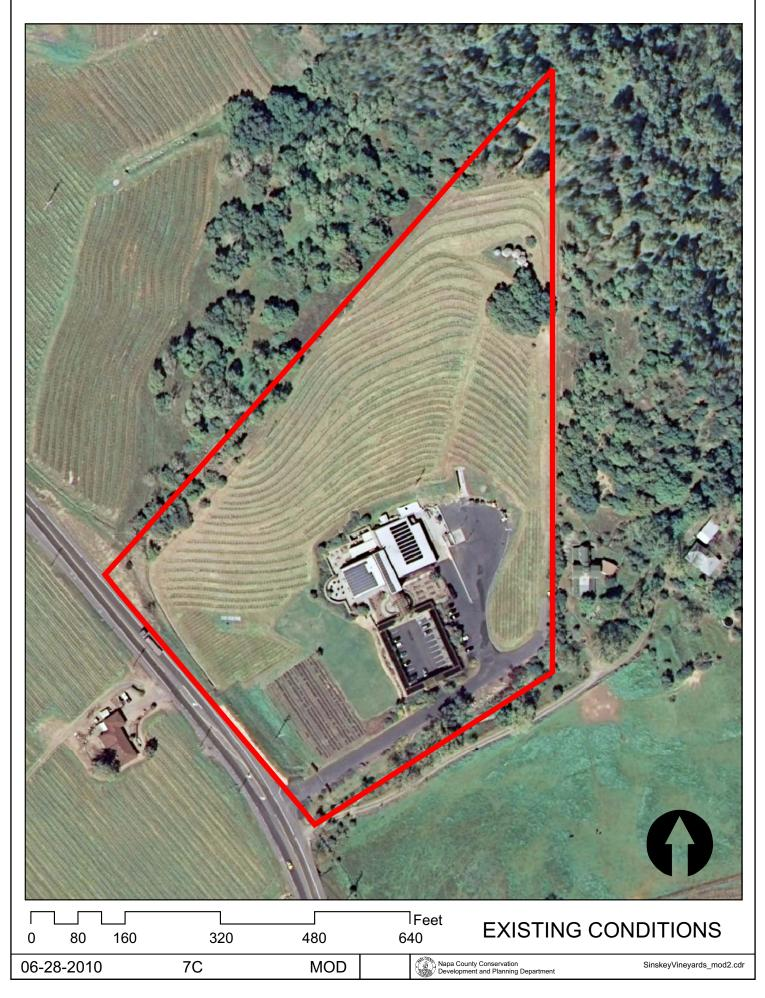
TRANSPORTATION

- Mineral Resource
- ----- Railroad
- Limited Access Highway
- Major Road
- ----- Secondary Road
- Airport
- 🥢 Airport Clear Zone
- Landfill General Plan

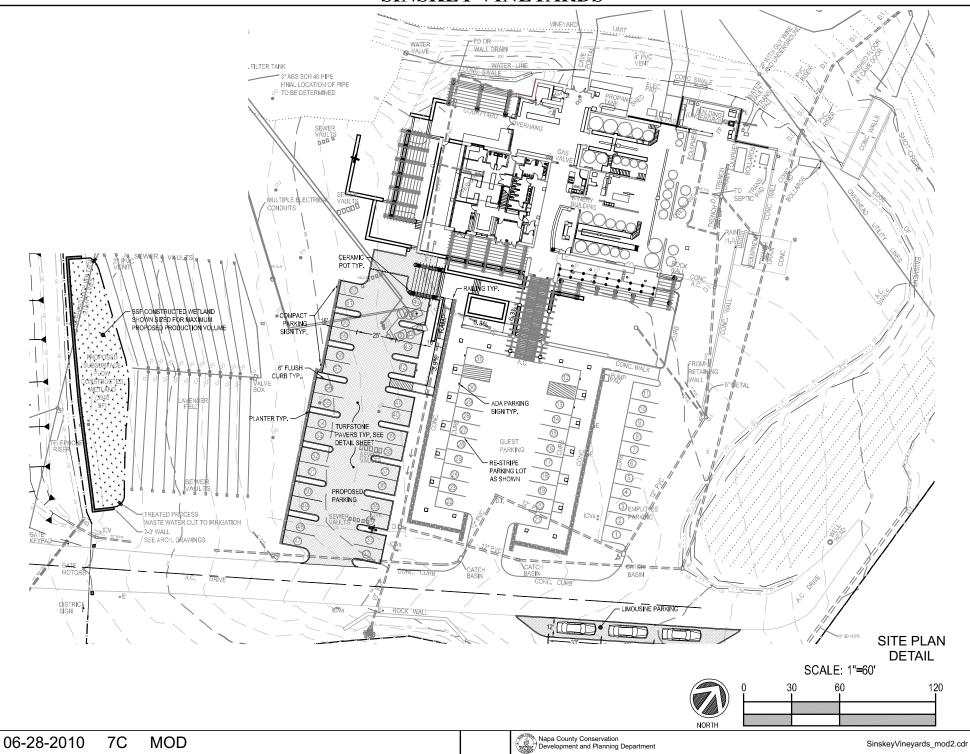






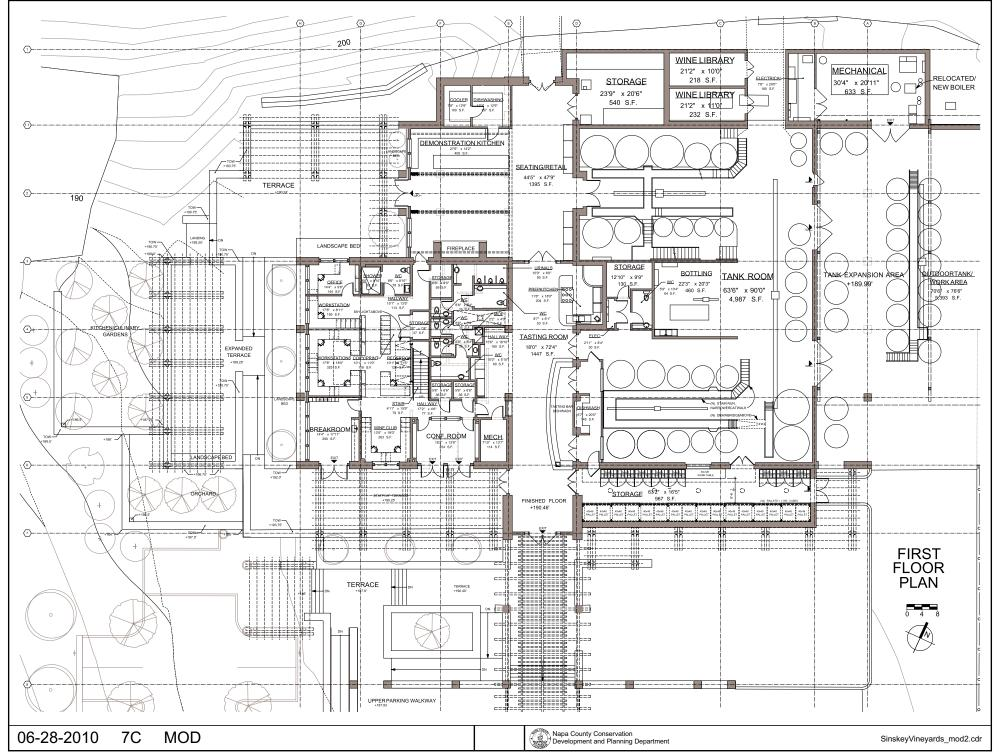


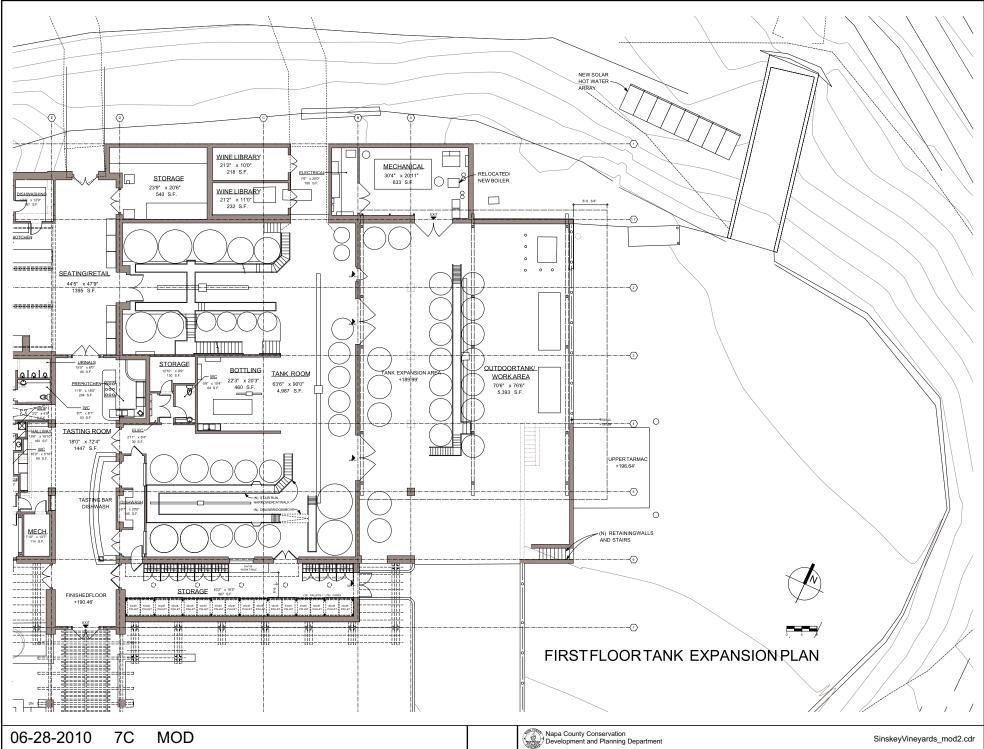


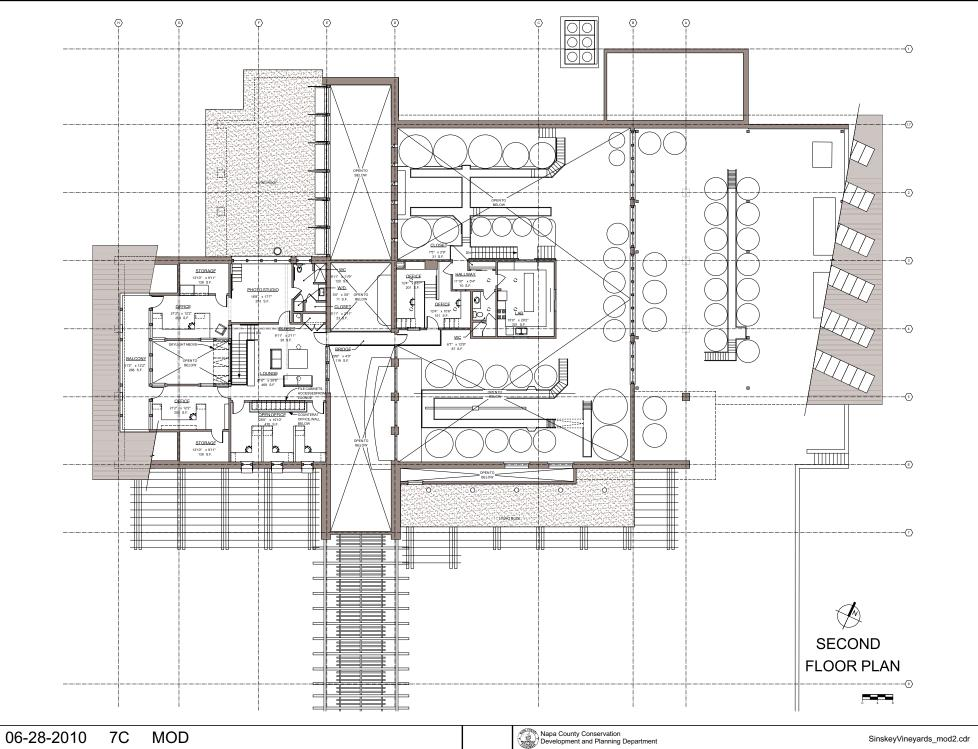


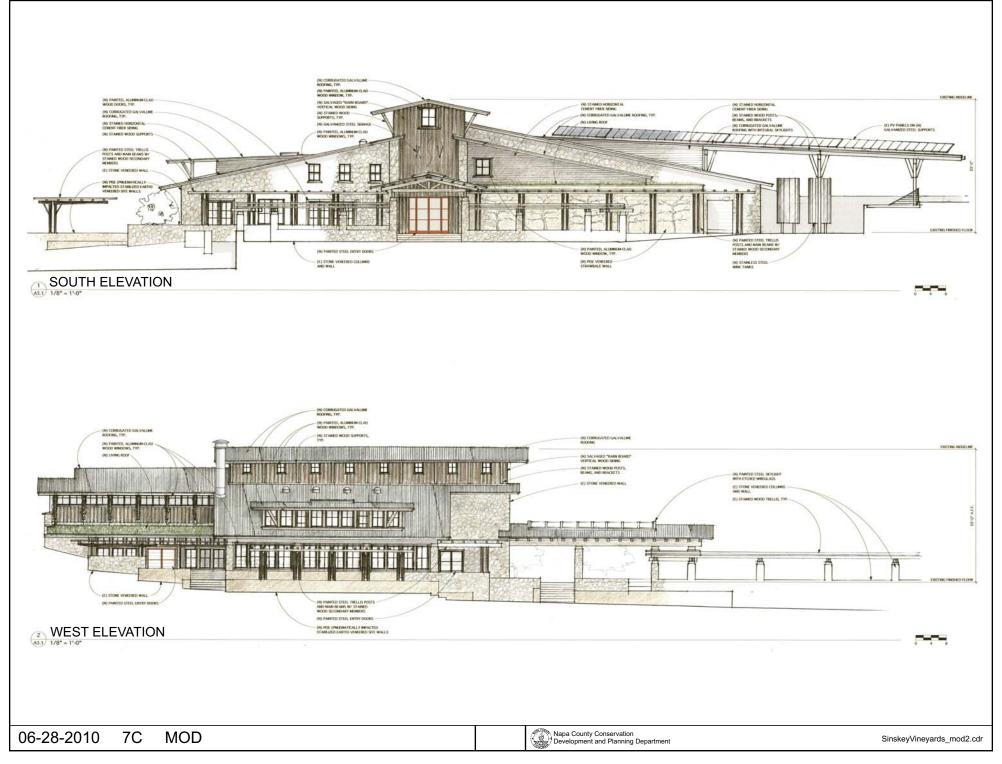


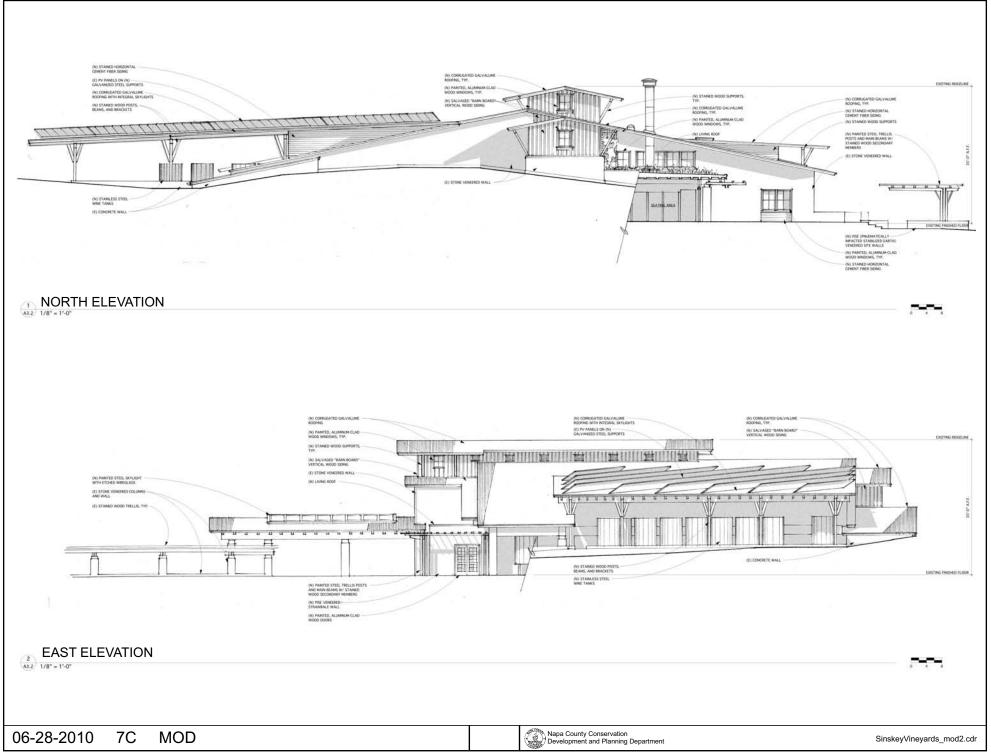











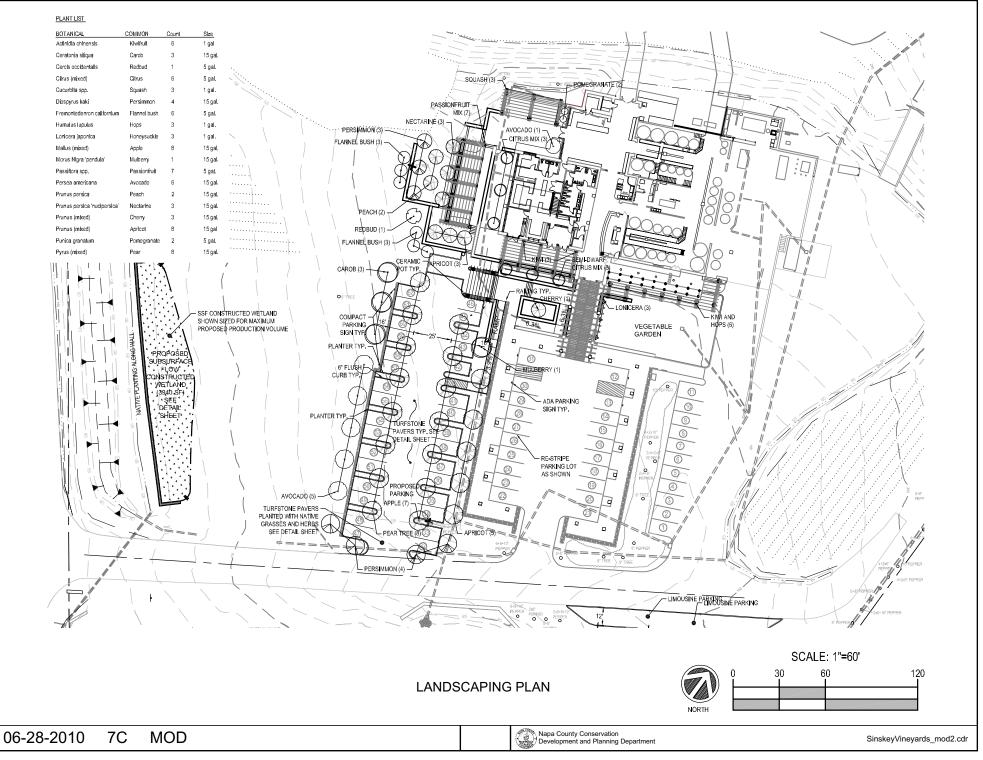




06-28-2010 7C MOD

Napa County Conservation Development and Planning Department

SinskeyVineyards_mod2.cdr





06-28-2010	7C	MOD
00-20-2010	10	





1. View of winery looking Northeast; guest parking at right, guest terraces at left.

7C



3. View of Winery looking Northwest; employee parking at left, production staging area at right.



2. View of Main Entrance looking Northwest; guest parking in foreground, garden at right.

06	20	20	1	2
06-	۰۷O	-20		υ



4. View of Main Entrance looking Northwest; garden in foreground.




5. View of winery looking Southwest; production staging area in foreground, employee parking at left, cave entrance at far right.



6. View of crush pad/production area looking Southwest. Edge of garden at far left, mechanical room at far right.



7. View of mechanical area and storage shed, looking Southeast; neighboring field visible in background.



8. View of guest terrace, looking West; vineyard at left, office area at right.



9. View of guest terrace looking Northeast; doors to office in background.