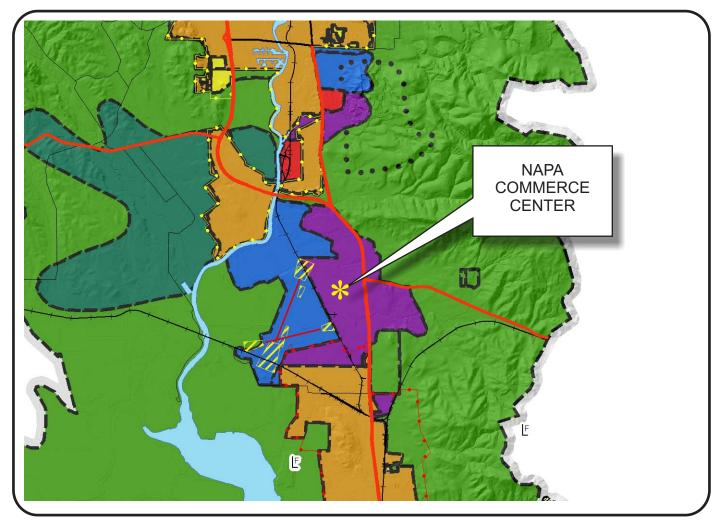
NAPA COUNTY LAND USE PLAN 2008 - 2030





URBANIZED OR NON-AGRICULTURAL

Cities
Cities
Urban Residential *
Rural Residential *
Industrial
Public-Institutional
Study Area

OPEN SPACE

Agriculture, Watershed & Open Space

Agricultural Resource

See Action Item AG/LU-114.1 regarding agriculturally zoned areas within these land use designations

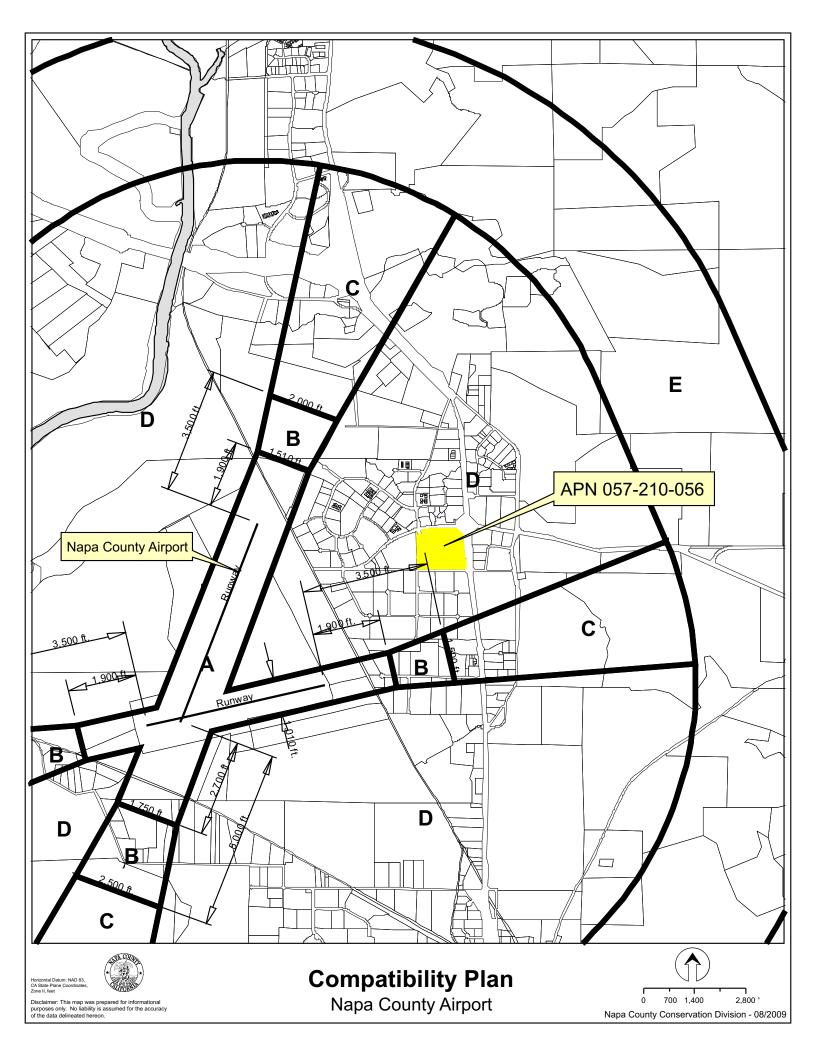
APN 057-210-056 03-18-2010 2C UP

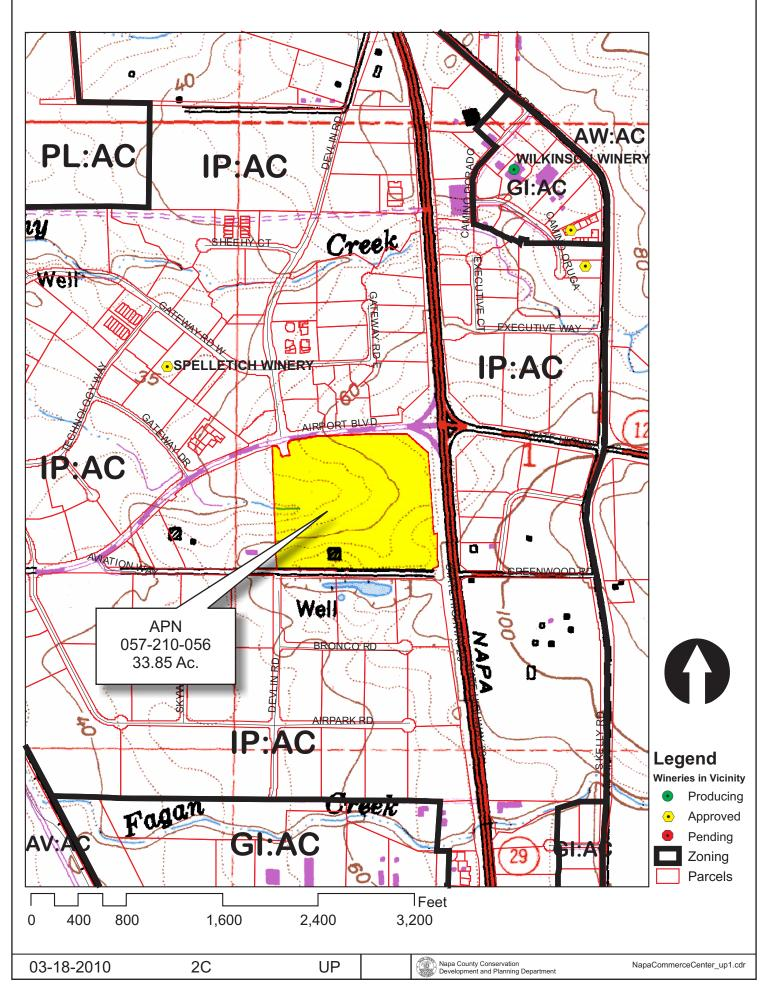
TRANSPORTATION

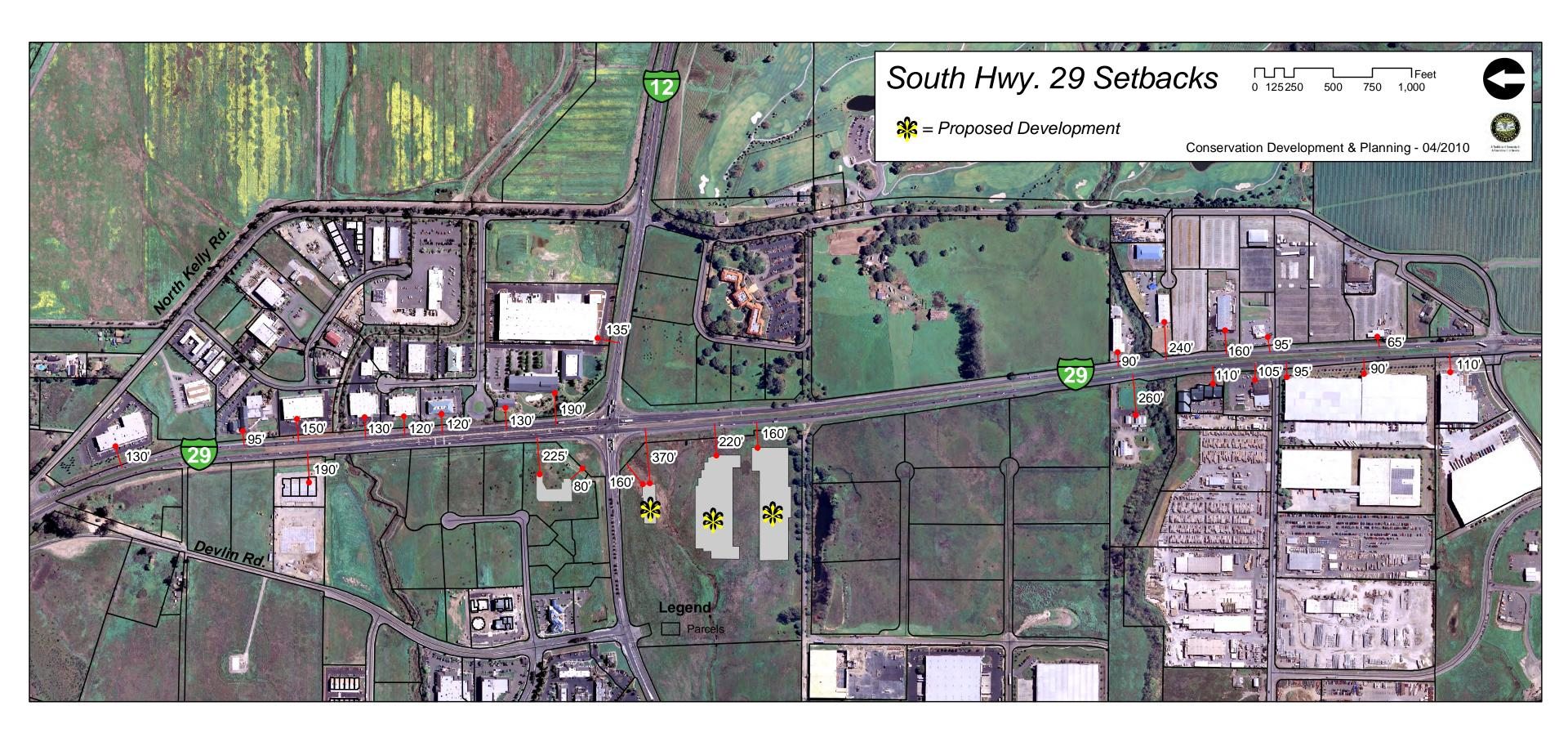
- Mineral Resource
- ----- Railroad
- Limited Access Highway
- Major Road
- ----- Secondary Road
- Airport
- Airport Clear Zone
- Landfill General Plan

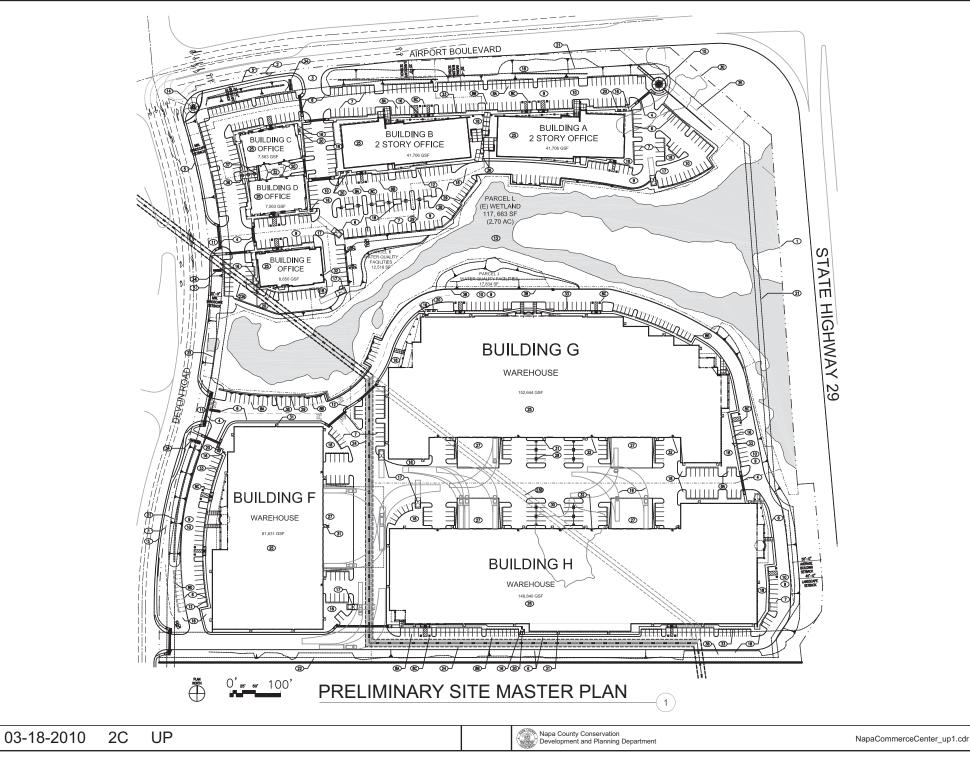


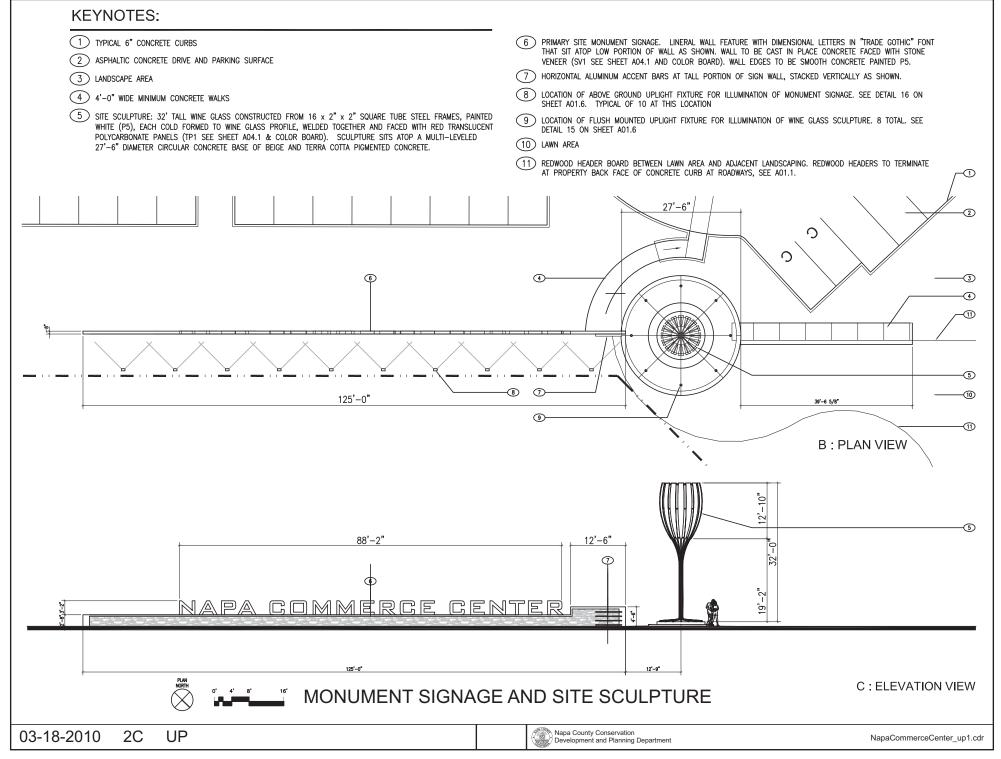




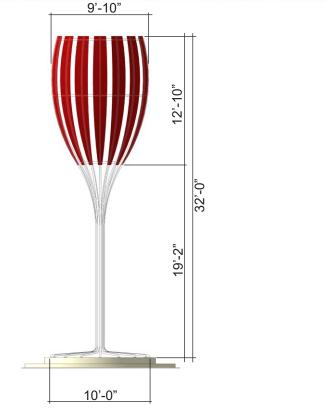












SITE SCULPTURE: 32' TALL WINE GLASS CONSTRUCTED FROM 16 x 2" x 2" SQUARE TUBE STEEL FRAMES, PAINTED WHITE (P5), EACH COLD FORMED TO WINE GLASS PROFILE, WELDED TOGETHER AND FACED WITH RED TRANSLUCENT POLYCARBONATE PANELS (TP1 SEE SHEET A04.1 & COLOR BOARD). SCULPTURE SITS ATOP A MULTI-LEVELED 27'-6" DIAMETER CIRCULAR CONCRETE BASE OF BEIGE AND TERRA COTTA PIGMENTED CONCRETE.

MONUMENT SIGNAGE AND SITE SCULPTURE

03-18-2010 2C UP

Napa County Conservation Development and Planning Department

