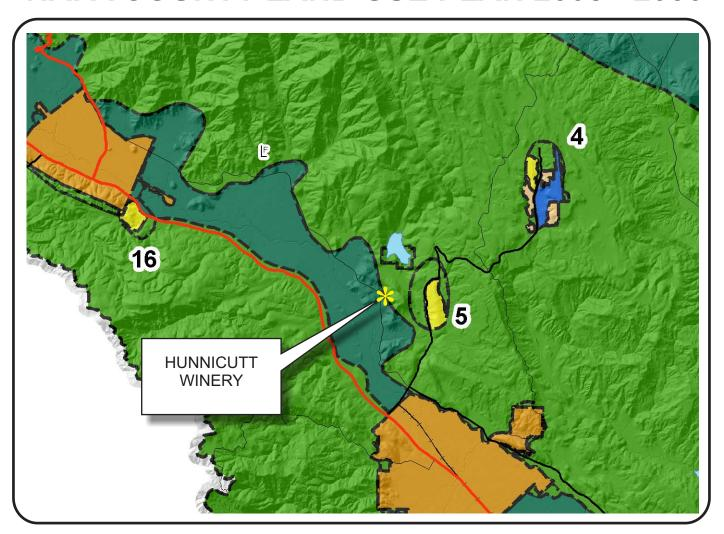
# NAPA COUNTY LAND USE PLAN 2008 - 2030



# **LEGEND**

#### **URBANIZED OR NON-AGRICULTURAL**



Urban Residential 🚜

Rural Residential \*

Industrial

Public-Institutional

Study Area

#### **OPEN SPACE**

Agriculture, Watershed & Open Space

Agricultural Resource

See Action Item AG/LU-114.1 regarding agriculturally zoned areas within these land use designations

### APN 021-410-019 08-11-2009

### TRANSPORTATION

Mineral Resource

---- Railroad

Limited Access Highway

Major Road

—— Secondary Road

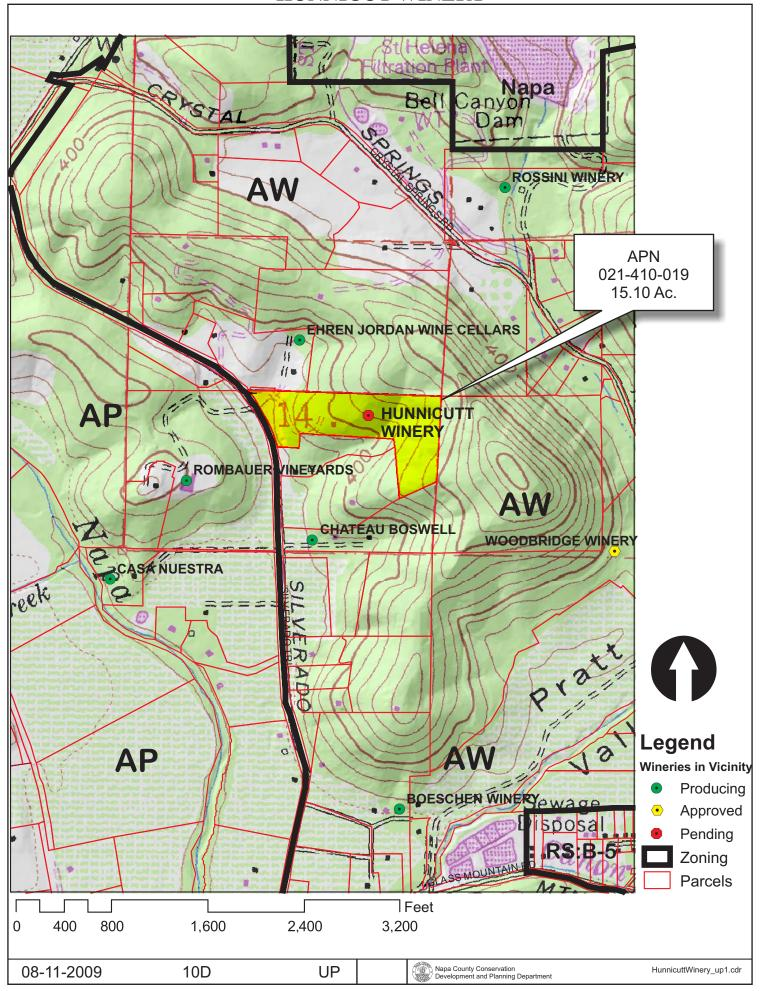
—— Airport

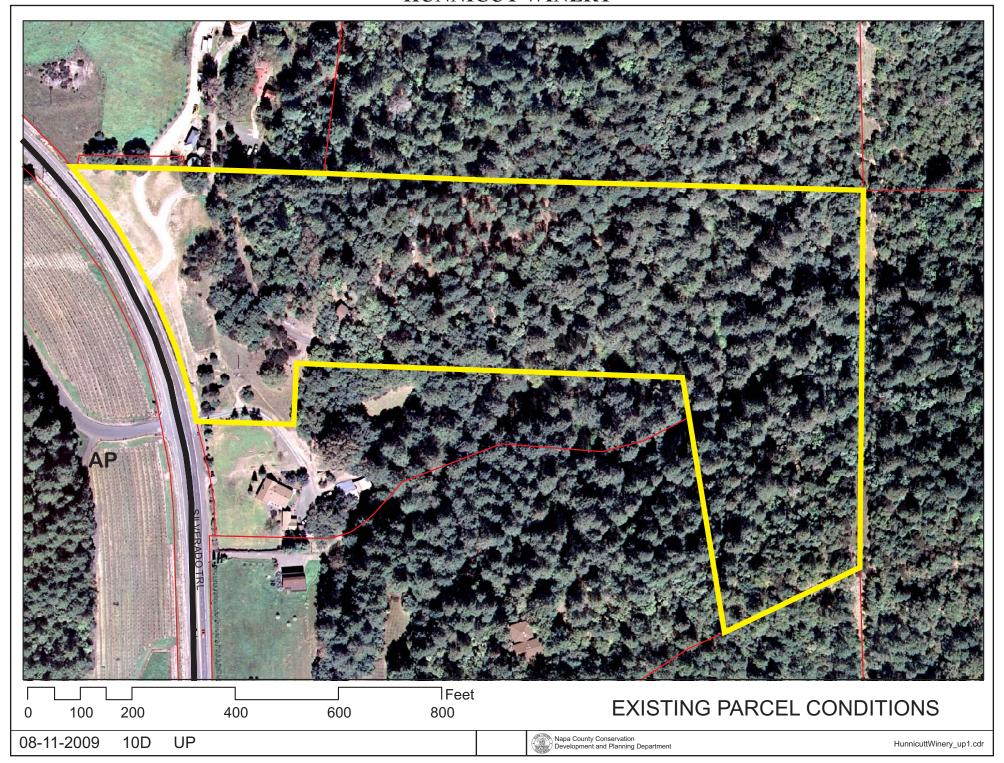
Airport Clear Zone

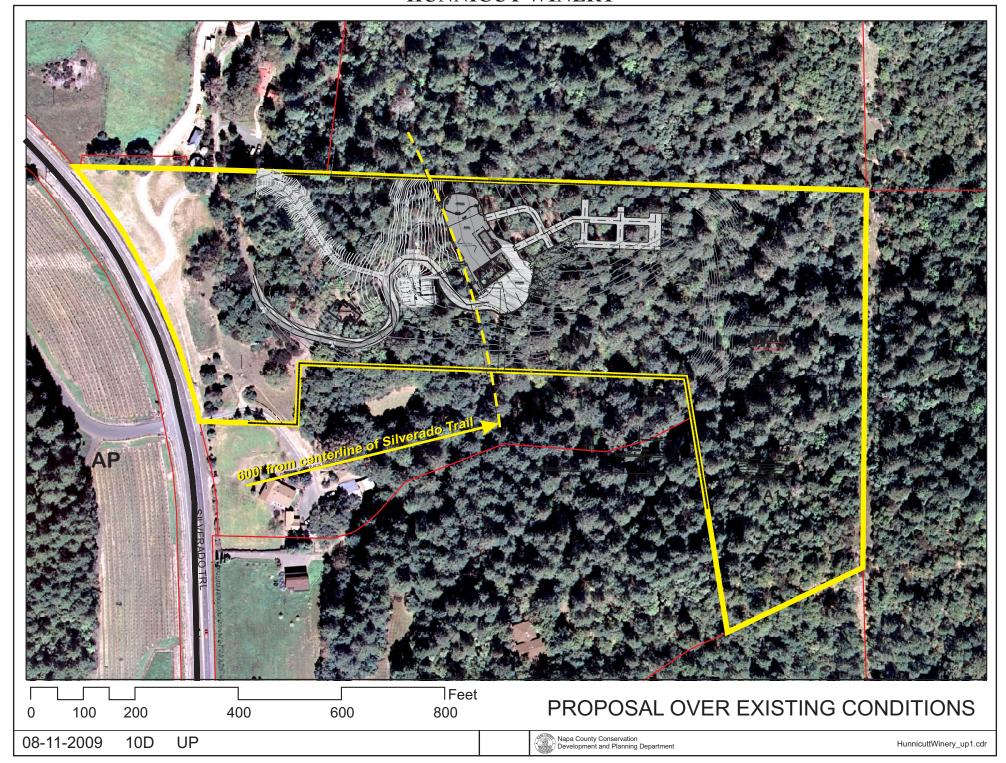
Landfill - General Plan

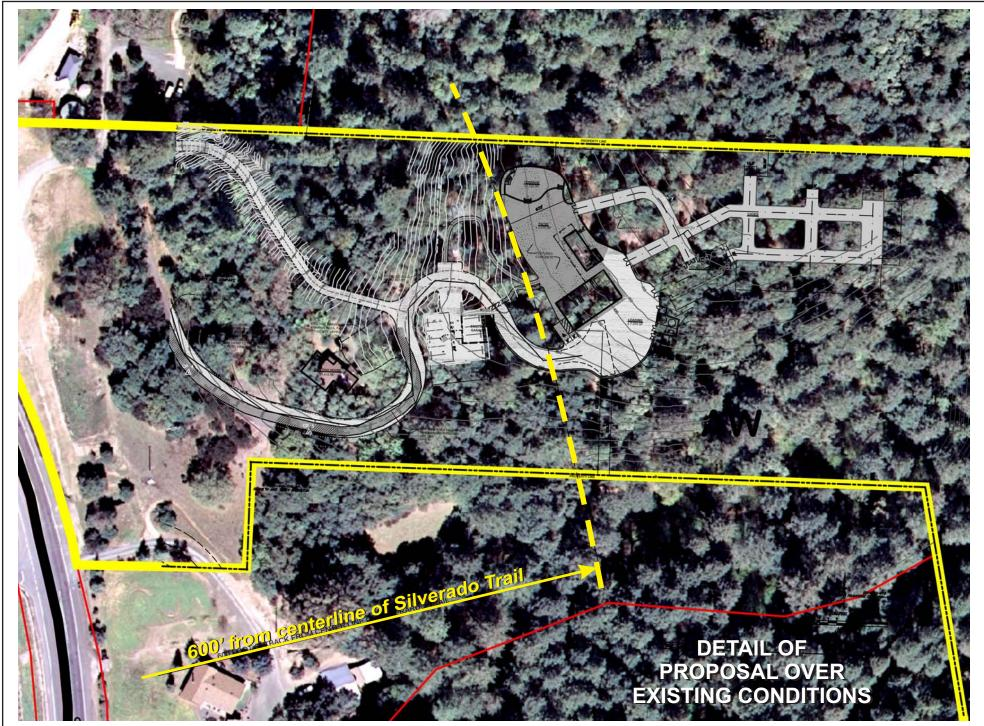


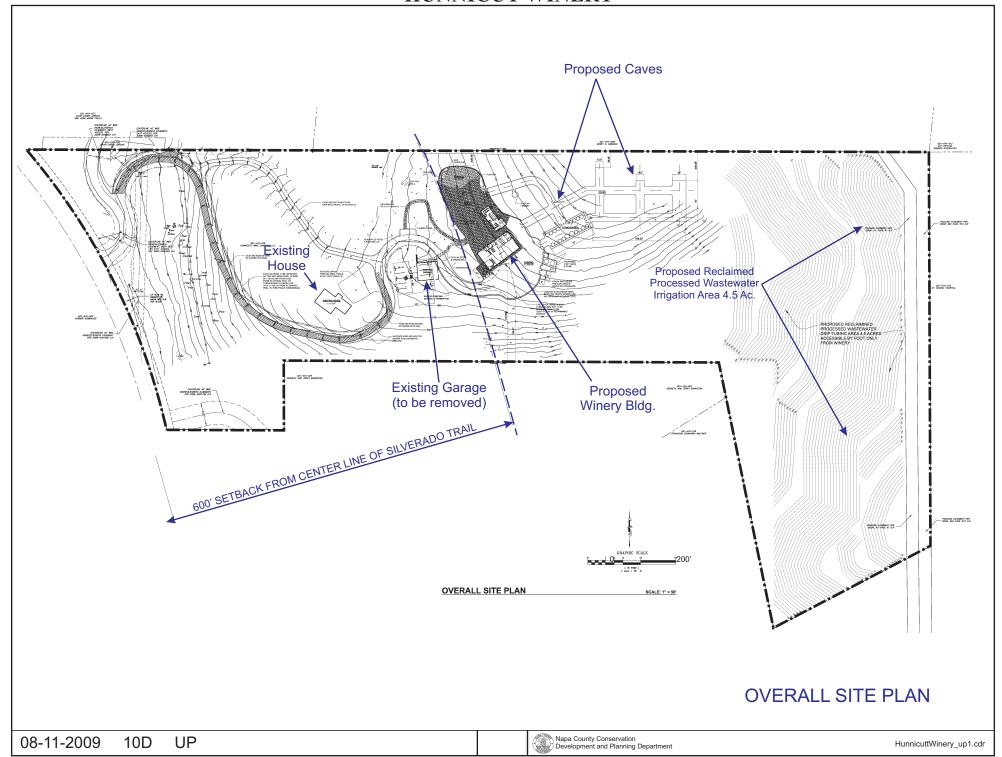


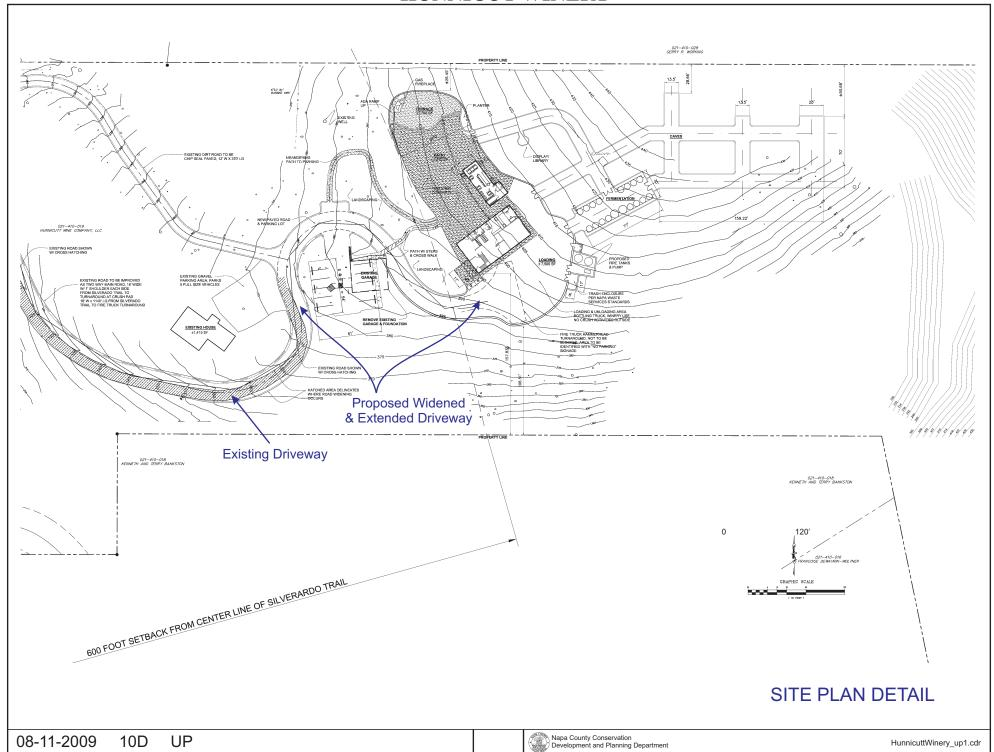


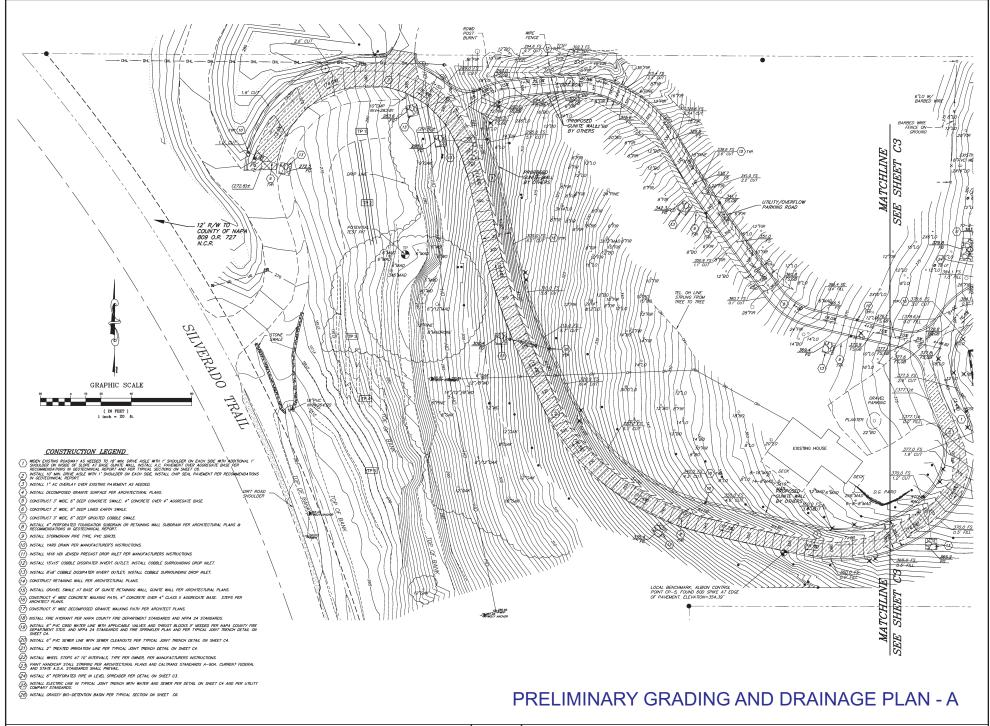


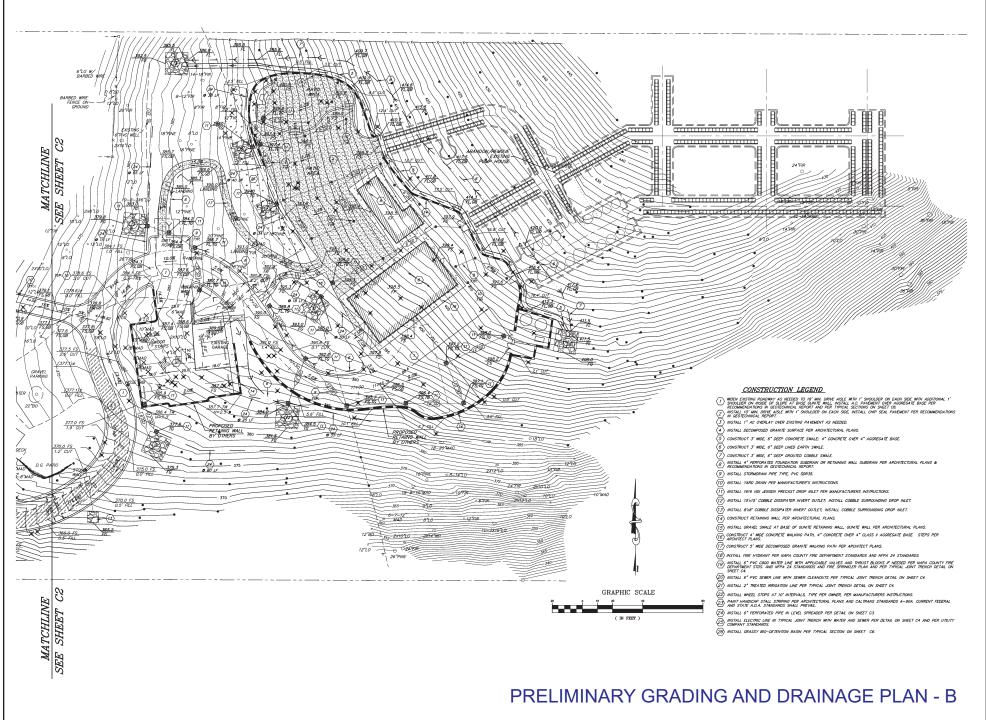


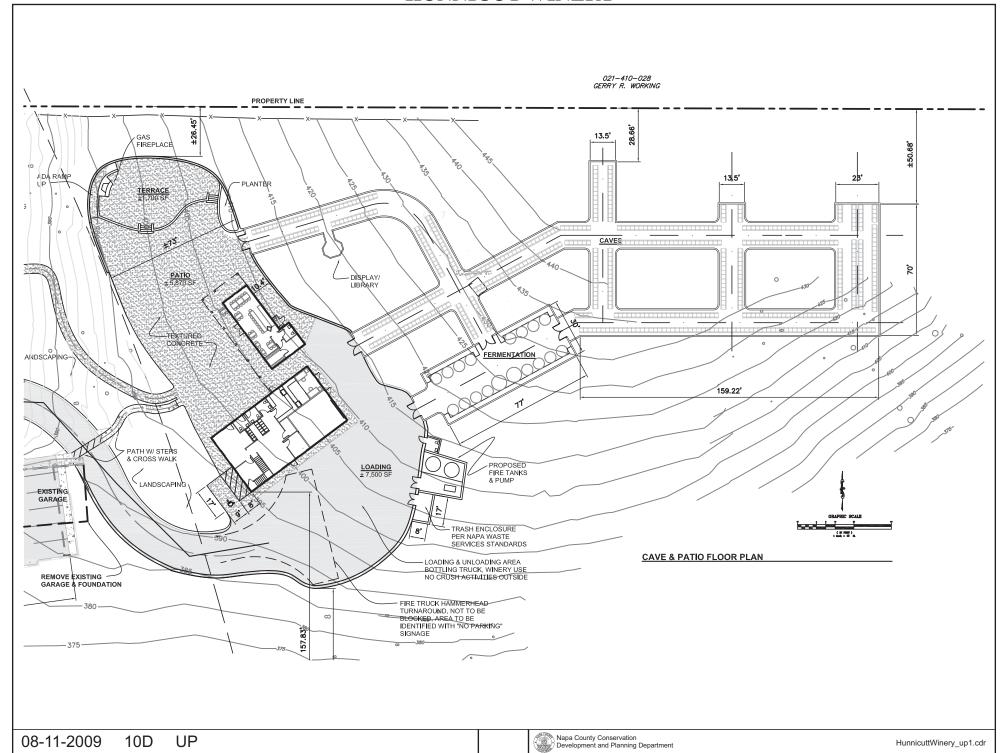


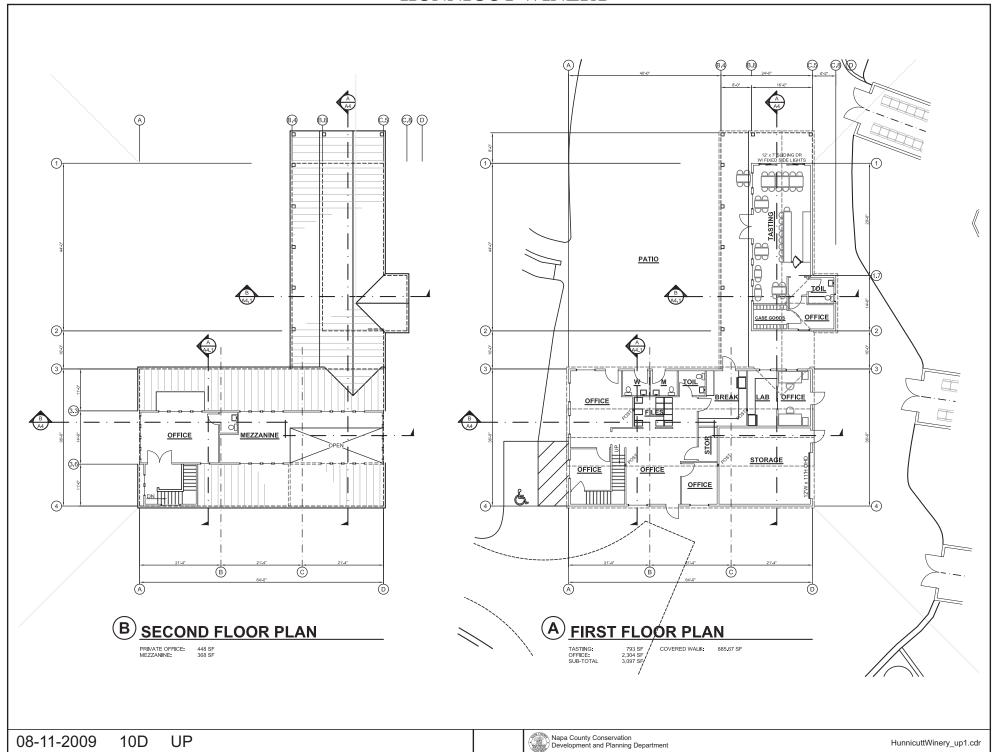


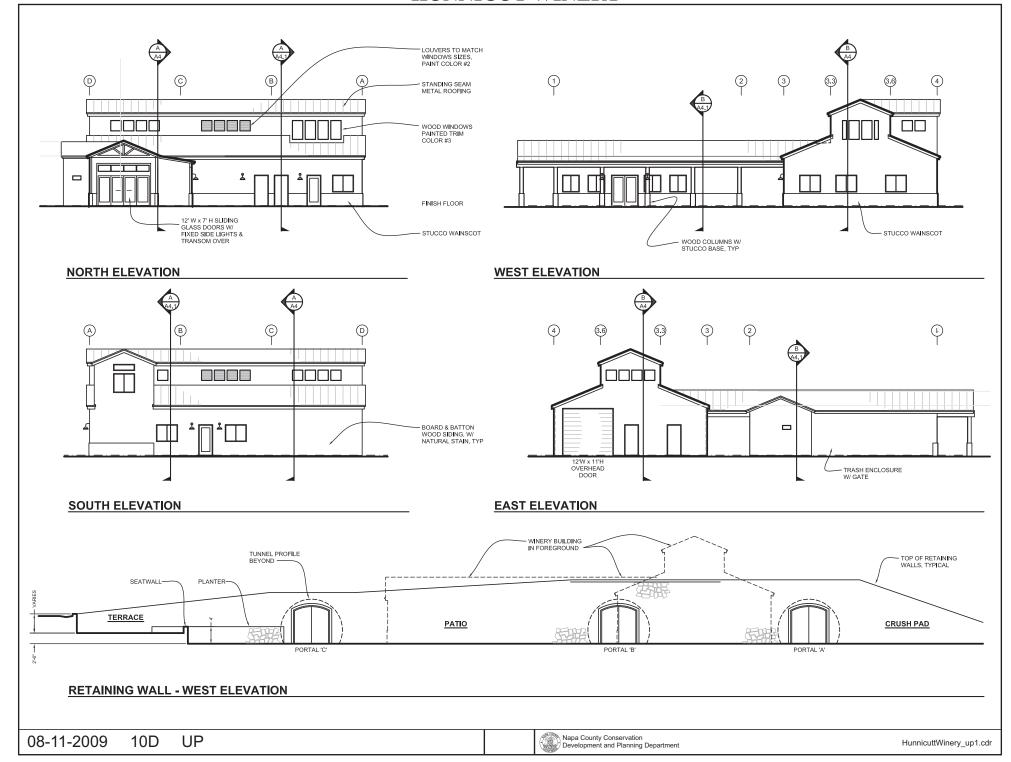


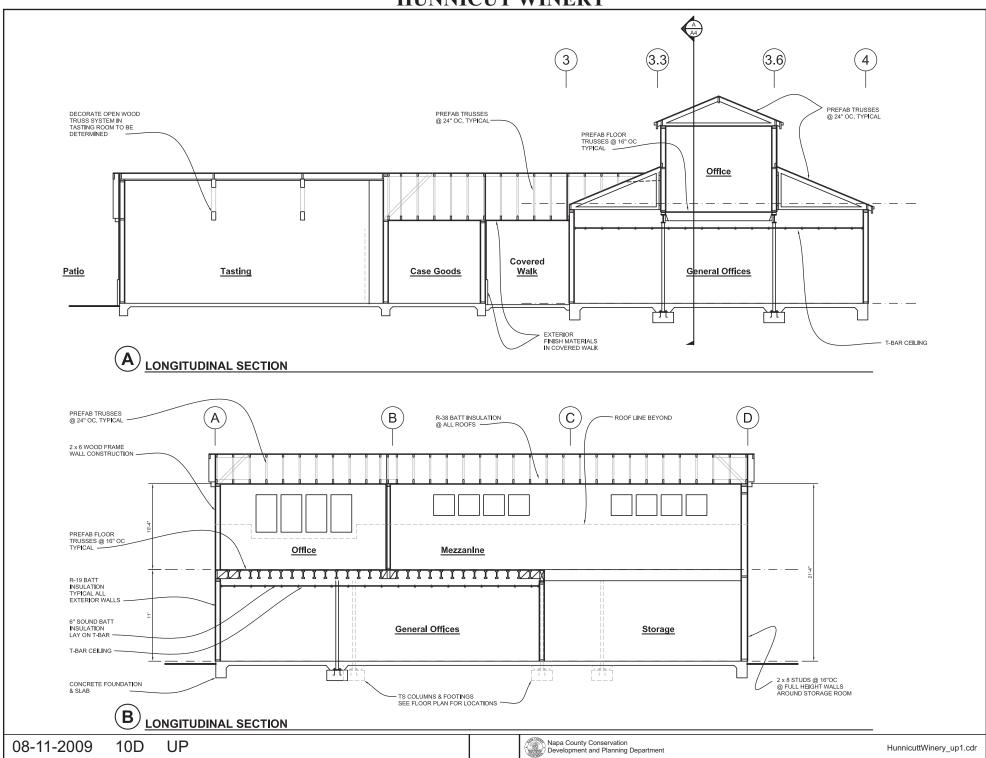


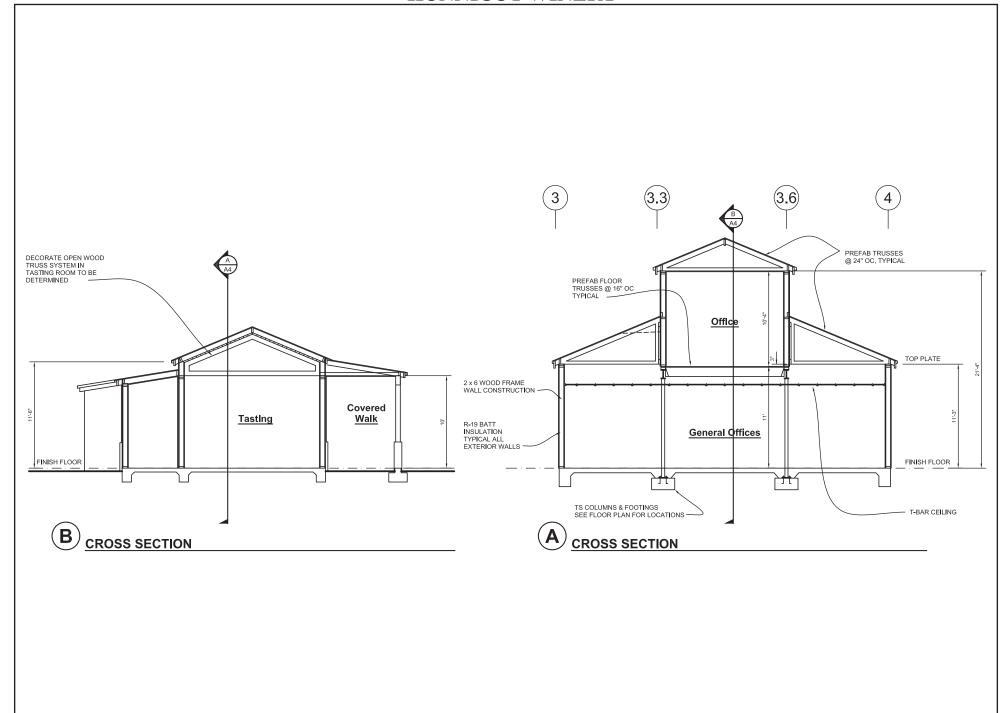


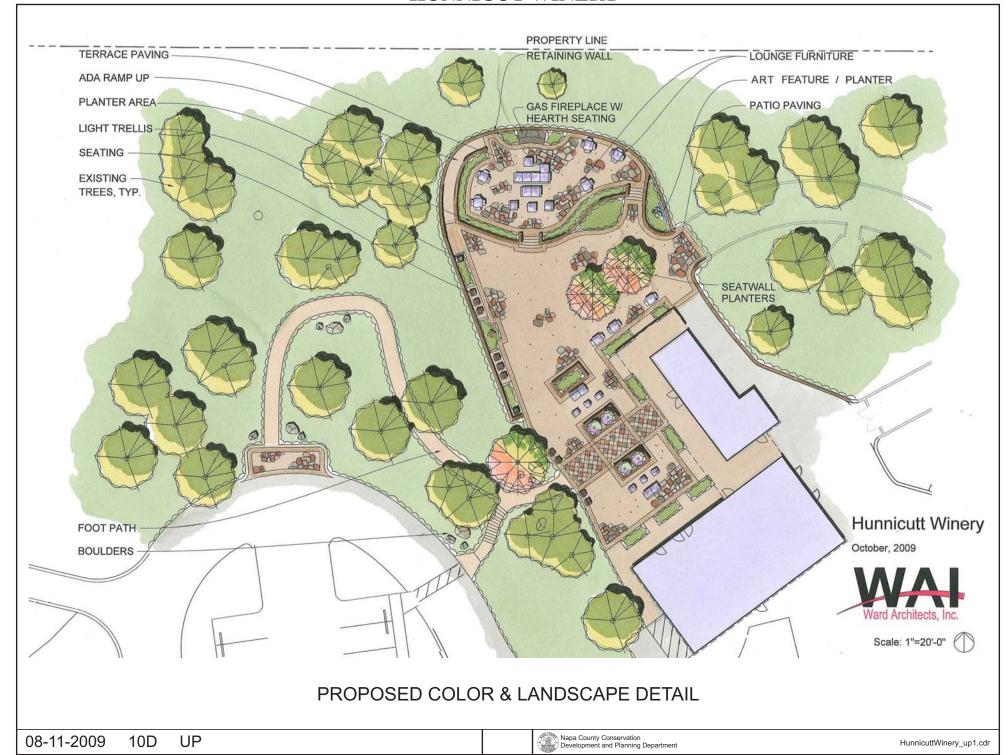














**PATIO and BUILDING - WEST ELEVATION** 

SCALE: 1" = 10'-0"

**Hunnicutt Winery** 

October, 2009

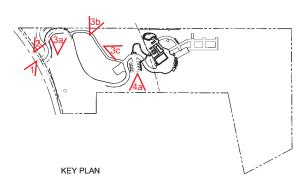


#### PROPOSED STRUCTURE

UP



(1) ENTRANCE OFF SILVERADO TRAIL



(right-east to Hunnicutt, left-north to adjacent parcel & winery)



2)AT ENTRANCE LOOKING SOUTH ON SILVERADO TRAIL



LOOKING SOUTH AT ENTRANCE GRASSLAND & EXISTING DOMESTIC LEACHFIELD



AT DRIVEWAY LOOKING WEST AT THE 12' PATH ON THE RIGHT



GENERAL VIEW LOOKING AT 12' PATH




PARKING VIEW OF CLEARING TO BE REUSED



(4b) EXISTING GARAGE TO BE DEMOLISHED



LOOKING NORTH ON EXISTING DRIVEWAY



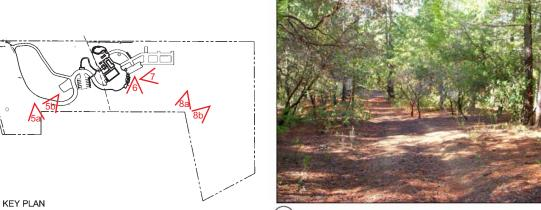
PROPOSED WATER TANK LOCATION



UP

(8a) EXISTING FORESTED AREA





PROPOSED WINERY STRUCTURE LOCATION



(8b) EXISTING FORESTED AREA