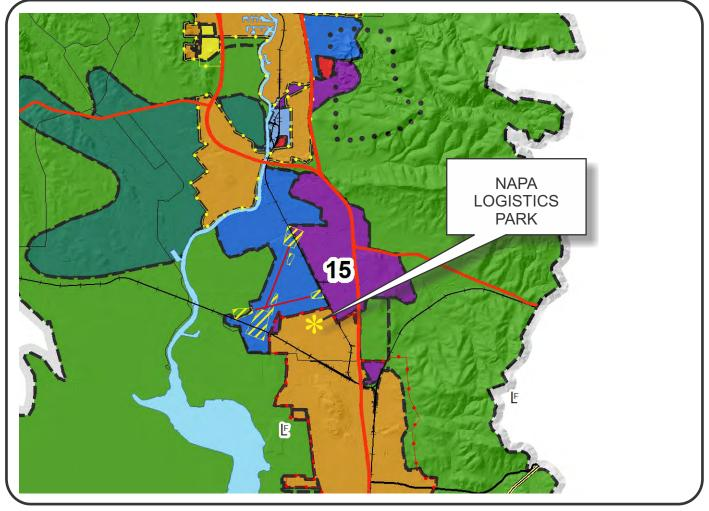
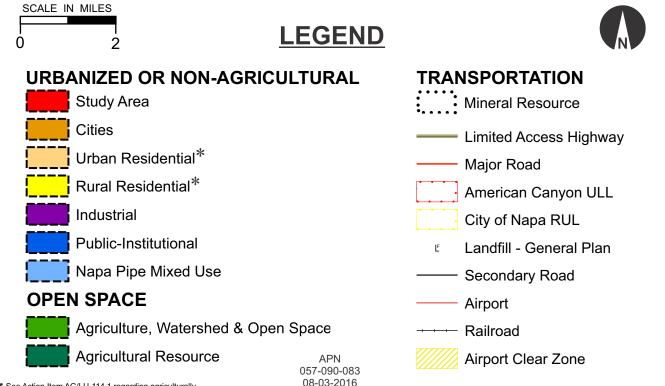
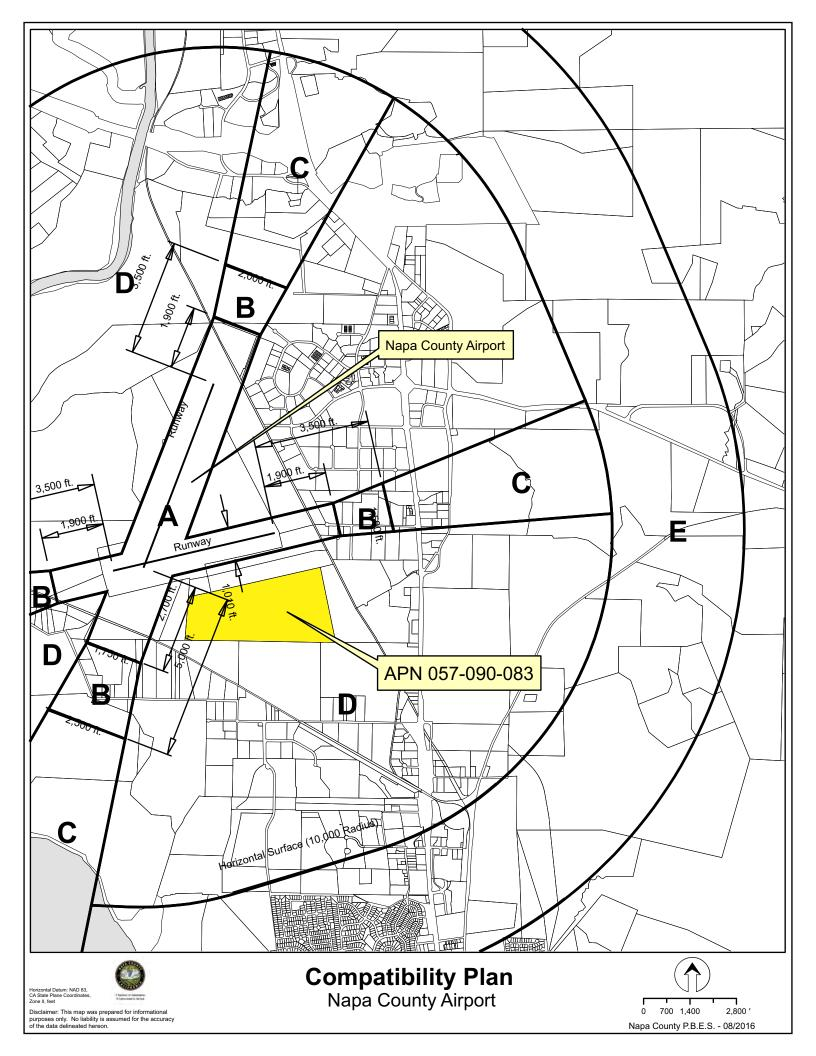
# NAPA COUNTY LAND USE PLAN 2008 - 2030

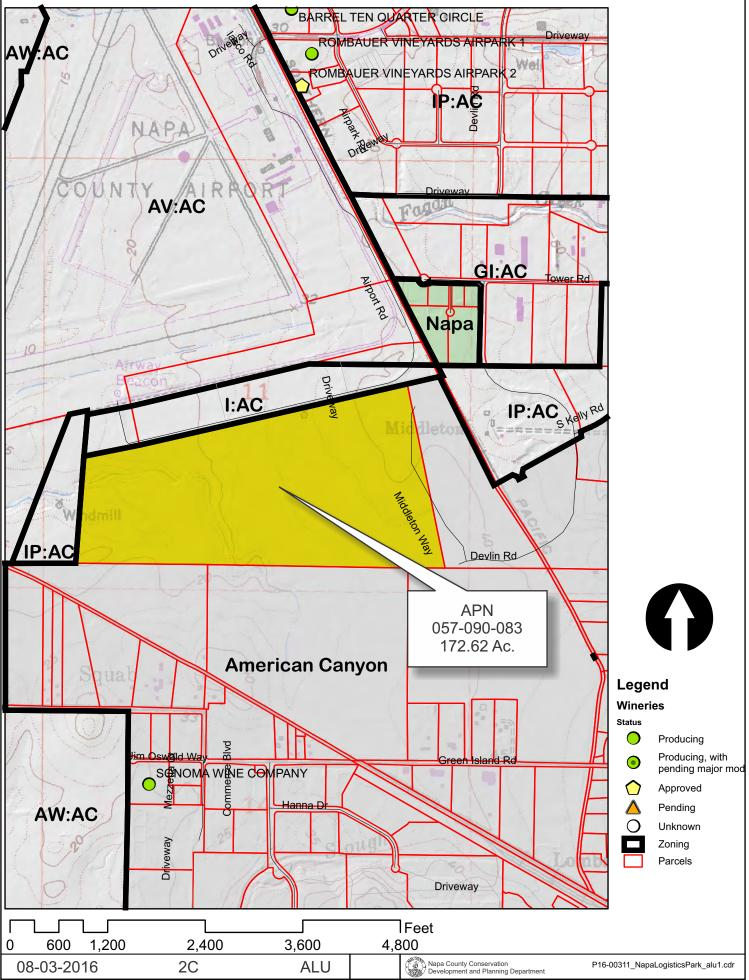


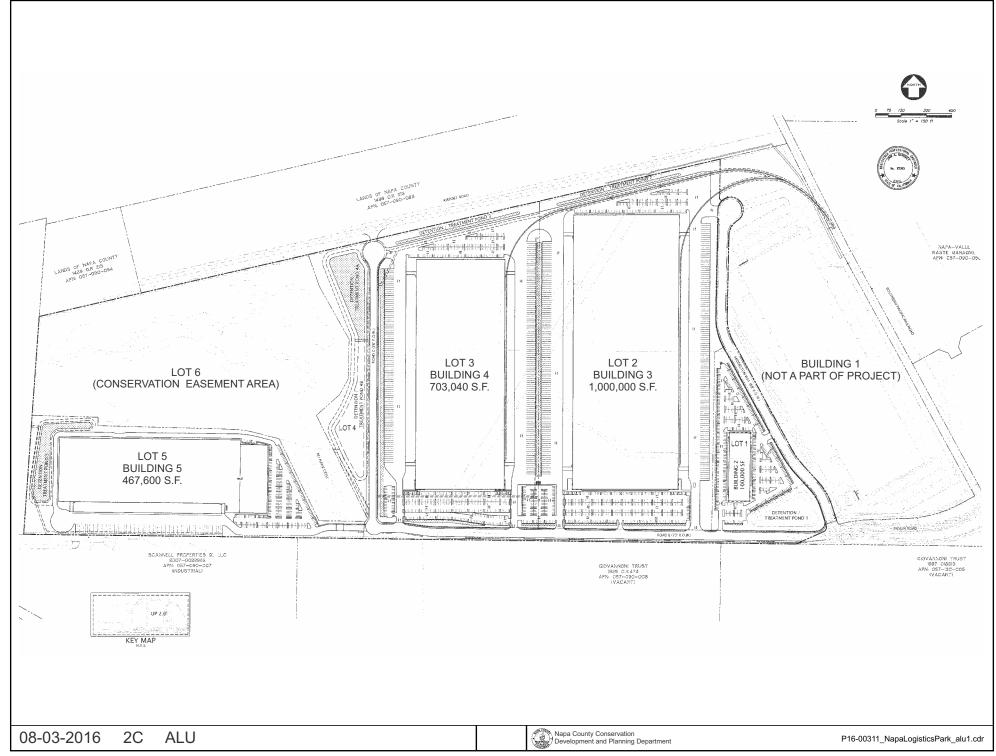


See Action Item AG/LU-114.1 regarding agriculturally zoned areas within these land use designations

08-03-2016 2C ALUC









**BUILDING 2** 

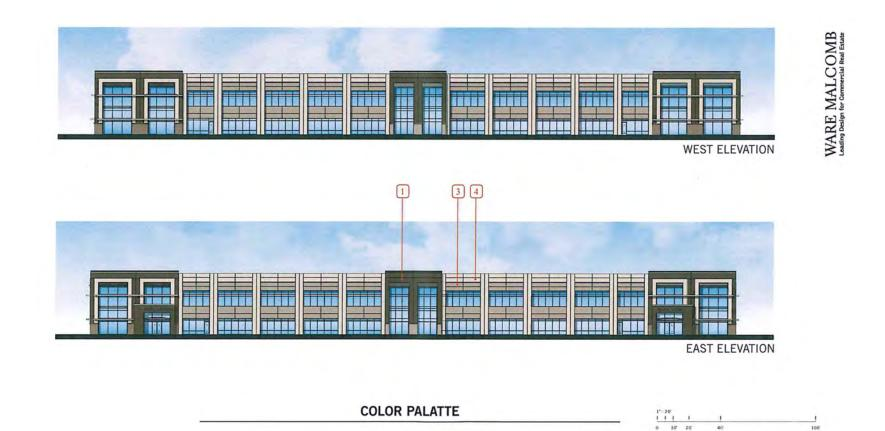


1

2

WELL-BRED BROWN - SW 7027

TIKI HUT - SW 7509



08-03-2016 2C ALU P16-00311\_NapaLogisticsPark\_alu1.cdr

3

4

STICKS AND STONES - SW7503

AGREEABLE GREY - SW 7029

