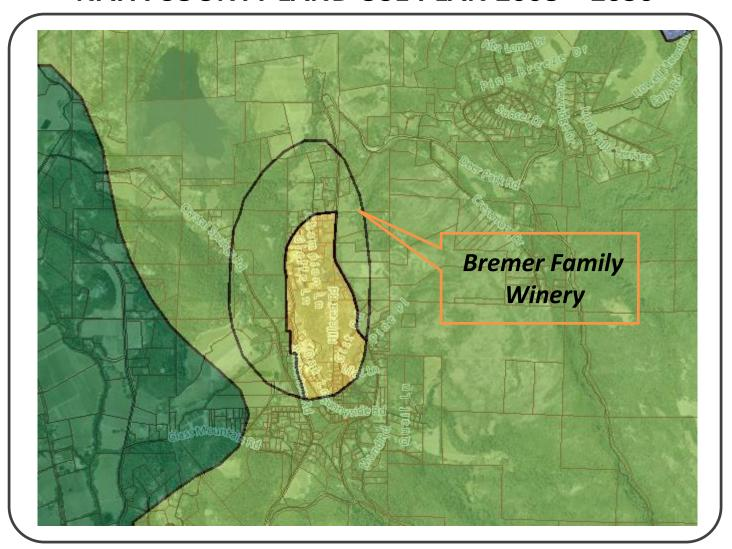


Graphics and Site Improvement Plan

Use Permit Exception #P20-00143

NAPA COUNTY LAND USE PLAN 2008 - 2030





LEGEND

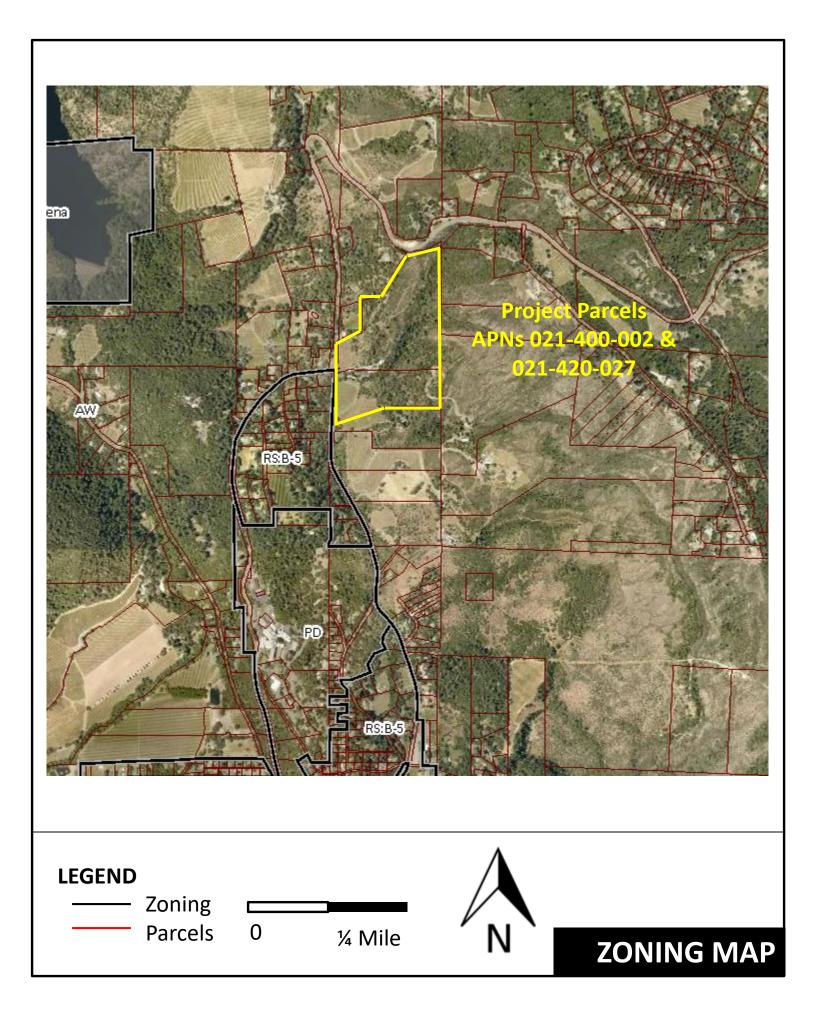


½ Mile] **URBANIZED OR NON-AGRICULTURAL** Study Area Cities Urban Residential* Rural Residential* Industrial Public-Institutional Napa Pipe Mixed Use **OPEN SPACE** Agriculture, Watershed & Open Space

TRANSPORTATION Mineral Resource
Limited Access Highway
American Canyon ULL
City of Napa RUL
E Landfill - General Plan
Road
Airport
Railroad
Airport Clear Zone

Agricultural Resource

APN: 021-400-002 &, 021-420-027 Map Date: 09-06-19



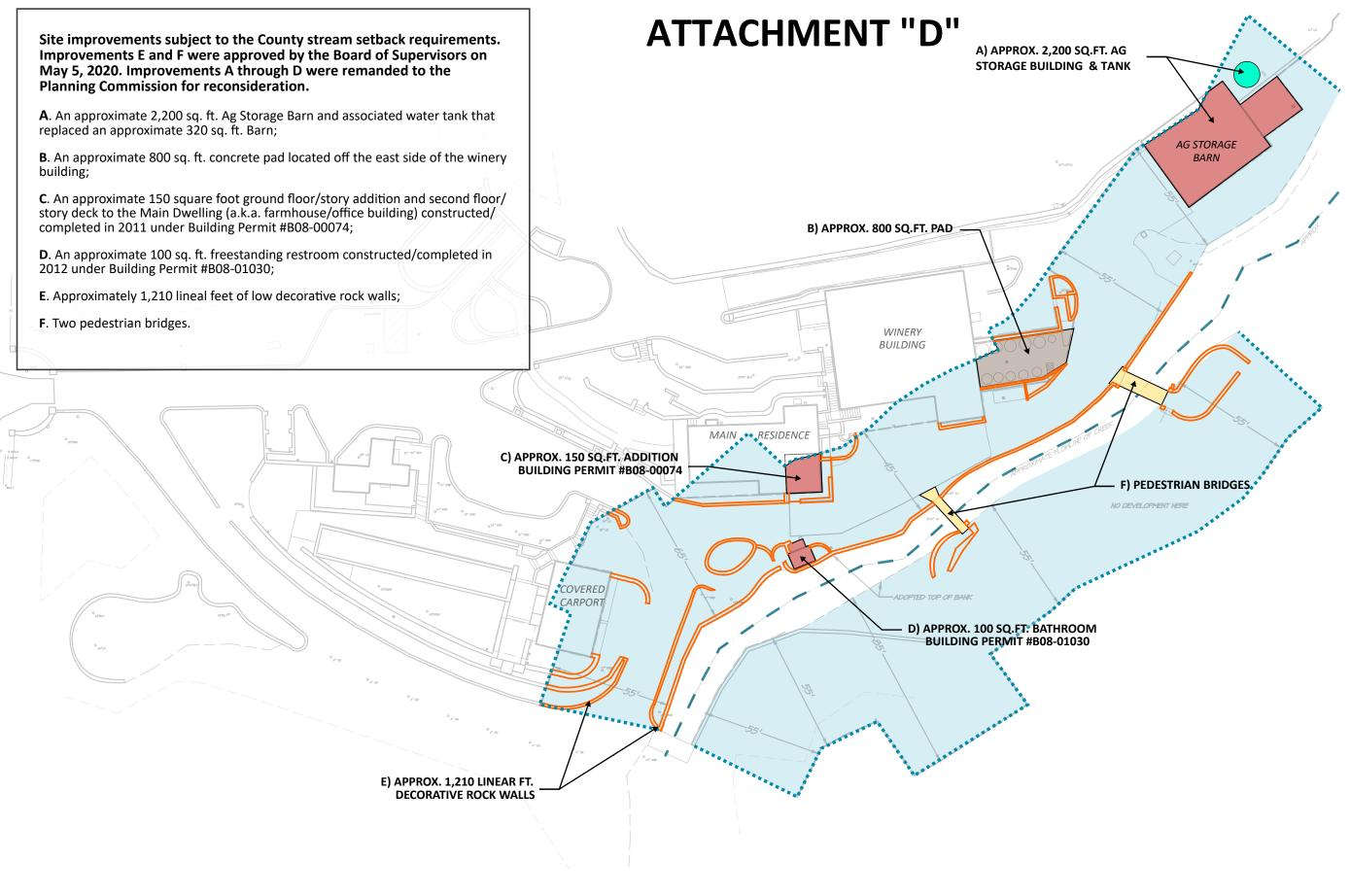
P19-00152-UP APNs: 021-400-002 & 021-420-027 Map Date: 09-06-19





Existing Conditions

P19-00152-UP APNs: 021-400-002 & 021-420-027 Map Date: 09-06-19





SITE IMPROVEMENTS - Bremer Use Permit Exception - ATTACHMENT "D"













SITE PHOTO - IMPROVEMENT B - 800 SQ.FT.CONCRETE PAD











SITE PHOTO - IMPROVEMENT C - 150 SQ.FT. ADDITION





SITE PHOTO - IMPROVEMENT D - 100 SQ.FT. FREESTANDING BATHROOM





SITE PHOTO - IMPROVEMENT D - 100 SQ.FT. FREESTANDING BATHROOM