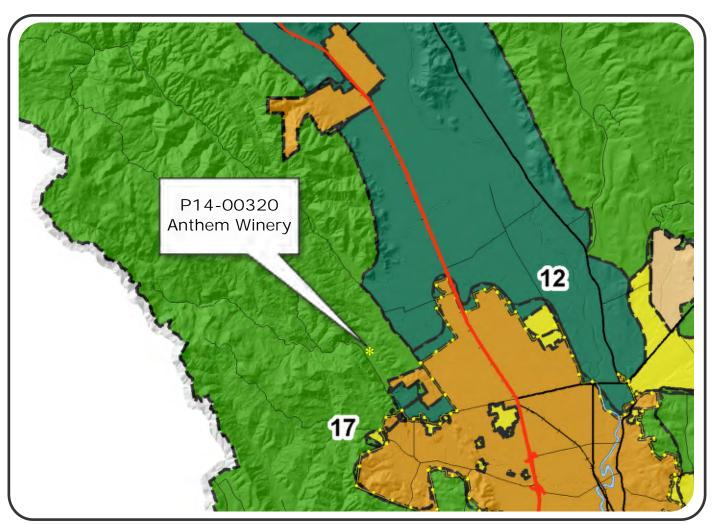


# **Graphics**

# NAPA COUNTY LAND USE PLAN 2008 - 2030





## **LEGEND**



### **URBANIZED OR NON-AGRICULTURAL**

Study Area

Cities

Urban Residential\*

Rural Residential\*

Industrial

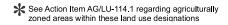
Public-Institutional

Napa Pipe Mixed Use

### **OPEN SPACE**

Agriculture, Watershed & Open Space

Agricultural Resource



#### **TRANSPORTATION**

Mineral Resource

Limited Access Highway

—— Major Road

American Canyon ULL

City of Napa RUL

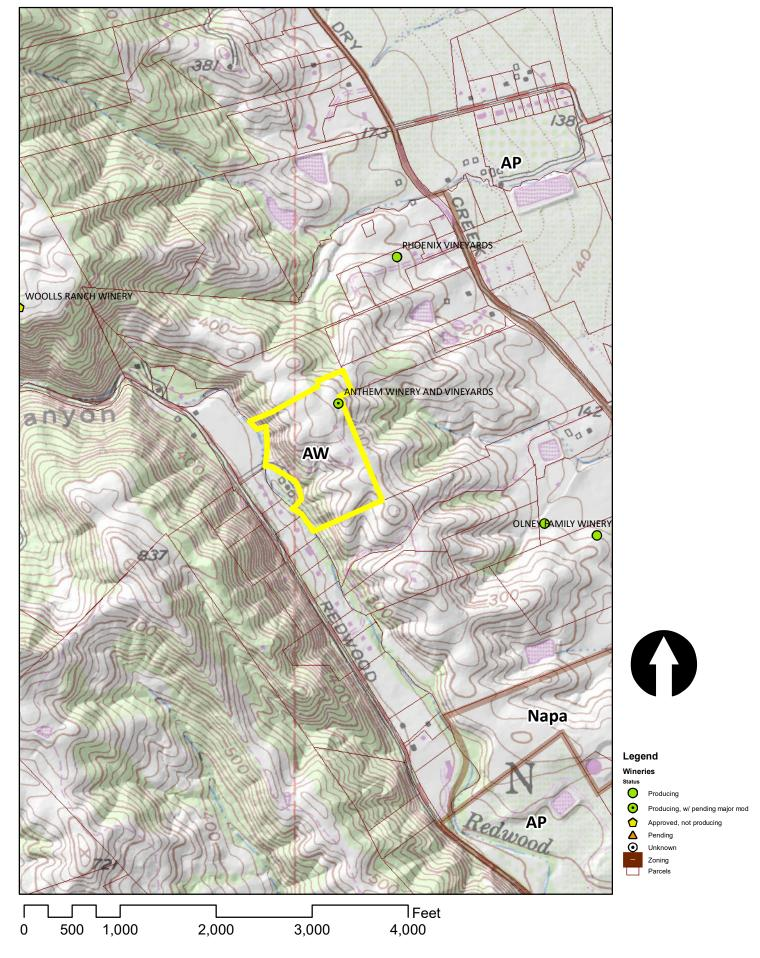
Landfill - General Plan

—— Secondary Road

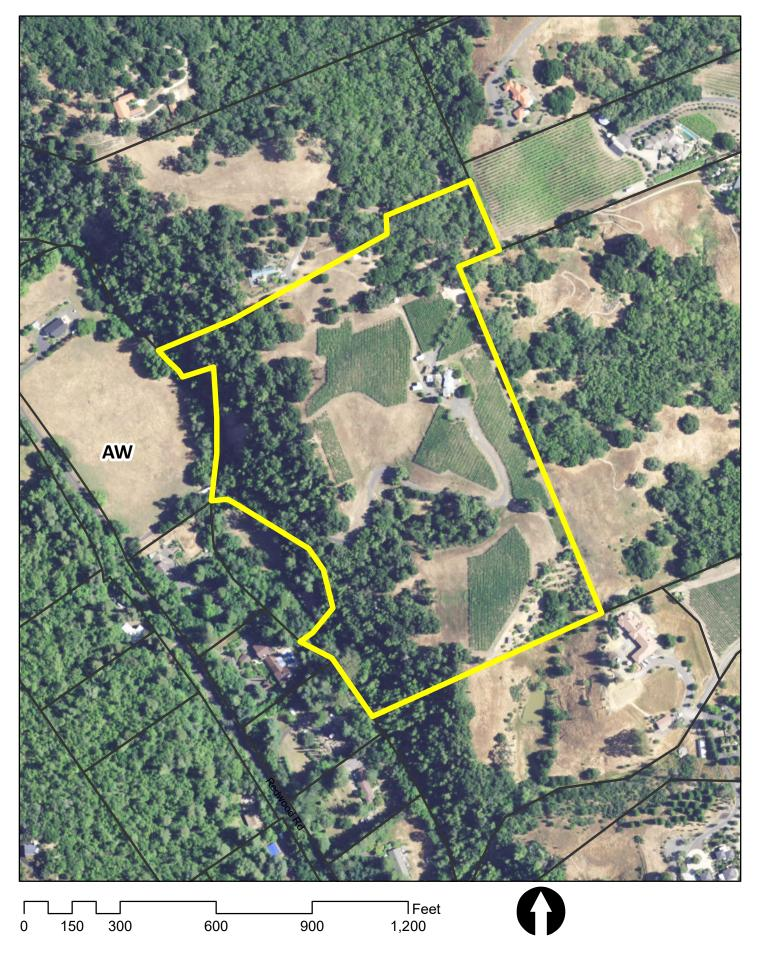
---- Airport

---- Railroad

Airport Clear Zone



**ZONING MAP** | P14-00320



**CURRENT CONDITIONS (2016 AERIAL)** | P14-00320