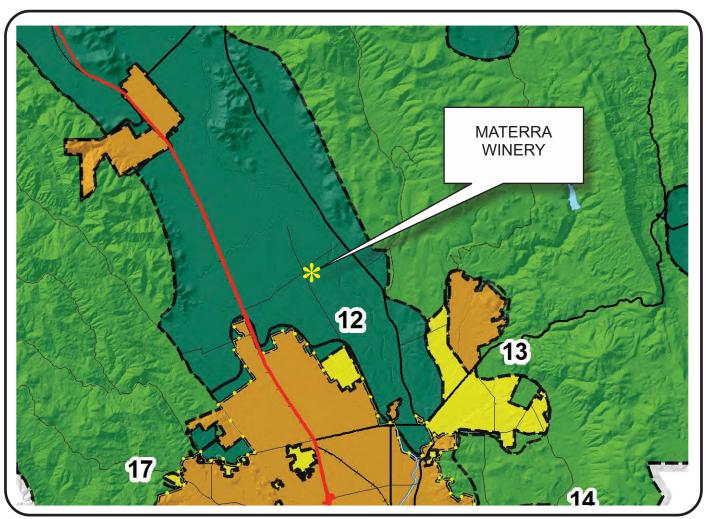


Graphics

NAPA COUNTY LAND USE PLAN 2008 - 2030





LEGEND



URBANIZED OR NON-AGRICULTURAL



Cities

Urban Residential*

Rural Residential*

Industrial

Public-Institutional

Napa Pipe Mixed Use

OPEN SPACE

Agriculture, Watershed & Open Space

Agricultural Resource

APN 036-160-003 09-20-2017 6D MOD

TRANSPORTATION

Mineral Resource

Limited Access Highway

—— Major Road

American Canyon ULL

City of Napa RUL

Landfill - General Plan

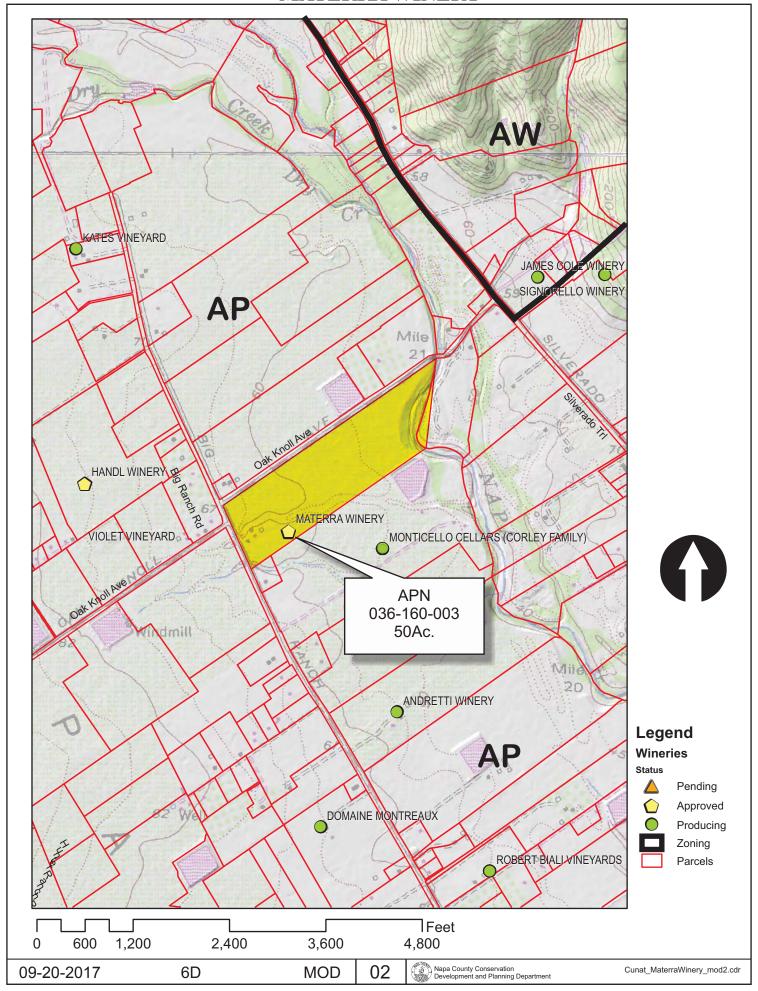
—— Secondary Road

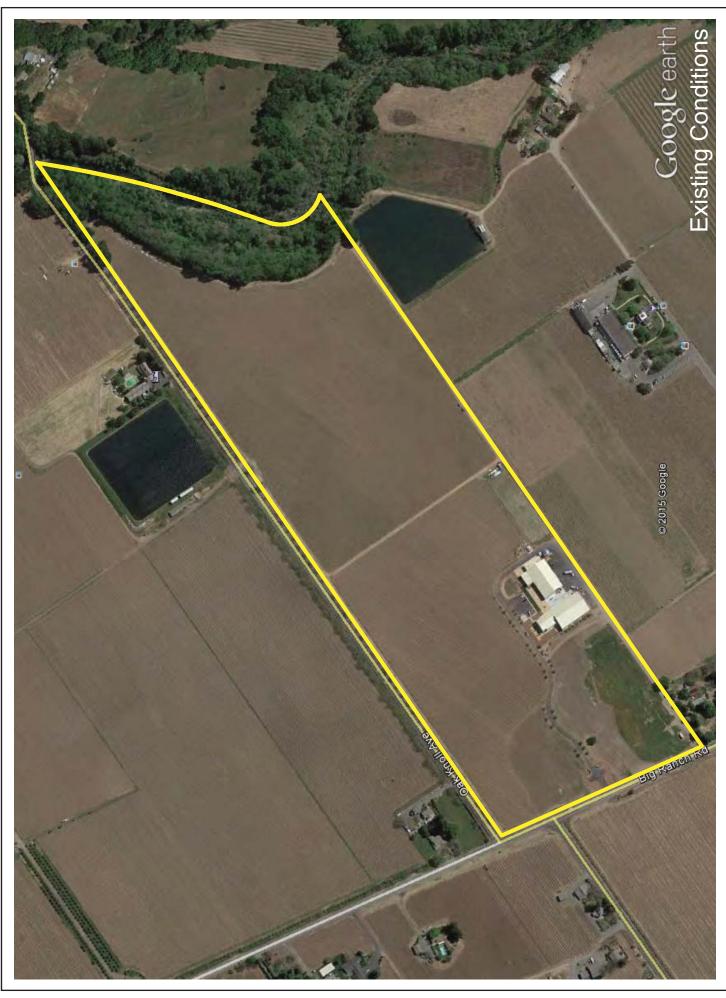
—— Airport

----- Railroad

Airport Clear Zone

MATERRA WINERY





09-20-2017



Napa County Conservation
Development and Planning Department



2,938.2

MATERRA WINERY





1,469.10

2,938.2 Feet

Legend

County Boundary

Disclaimer: This map was prepared for informational purposes only. No liability is assumed for the accuracy of the data delineated hereon.

This map was printed on 4/13/2017

lotes

NEW VINEYARD PROPERTY EXHIBIT

