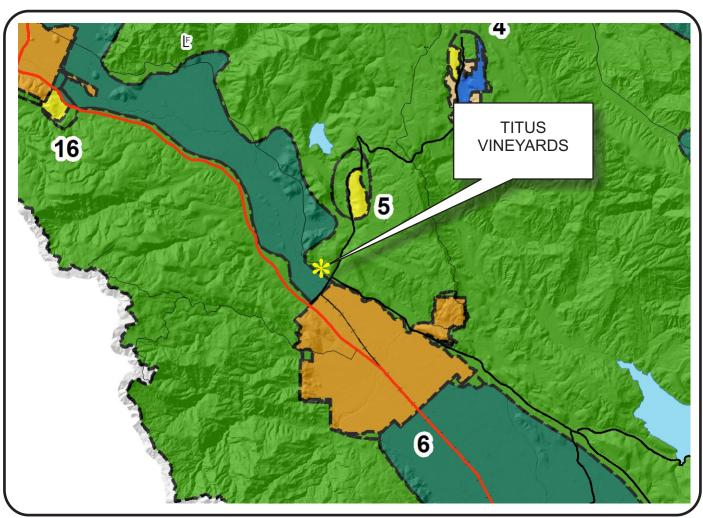


Graphics

NAPA COUNTY LAND USE PLAN 2008 - 2030





LEGEND



URBANIZED OR NON-AGRICULTURAL



Cities

Urban Residential*

Rural Residential*

Industrial

Public-Institutional

Napa Pipe Mixed Use

OPEN SPACE

Agriculture, Watershed & Open Space

Agricultural Resource

AP

DUFCE APN
021-353-013
08-07-2017
9C UF

TRANSPORTATION

Mineral Resource

Limited Access Highway

—— Major Road

American Canyon ULL

City of Napa RUL

Landfill - General Plan

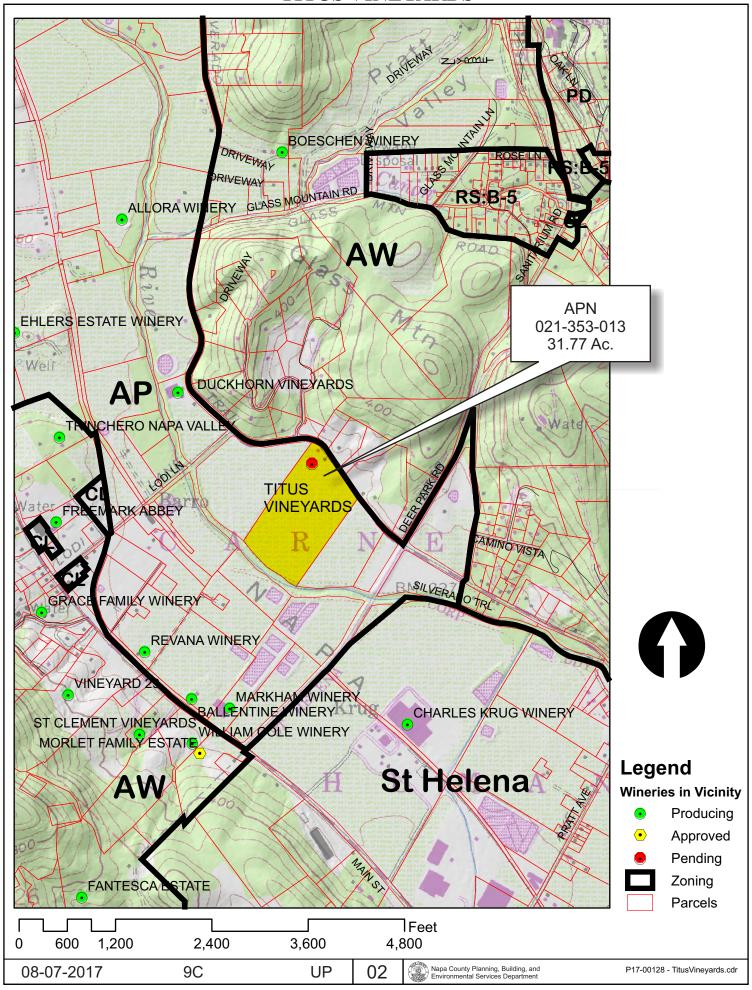
—— Secondary Road

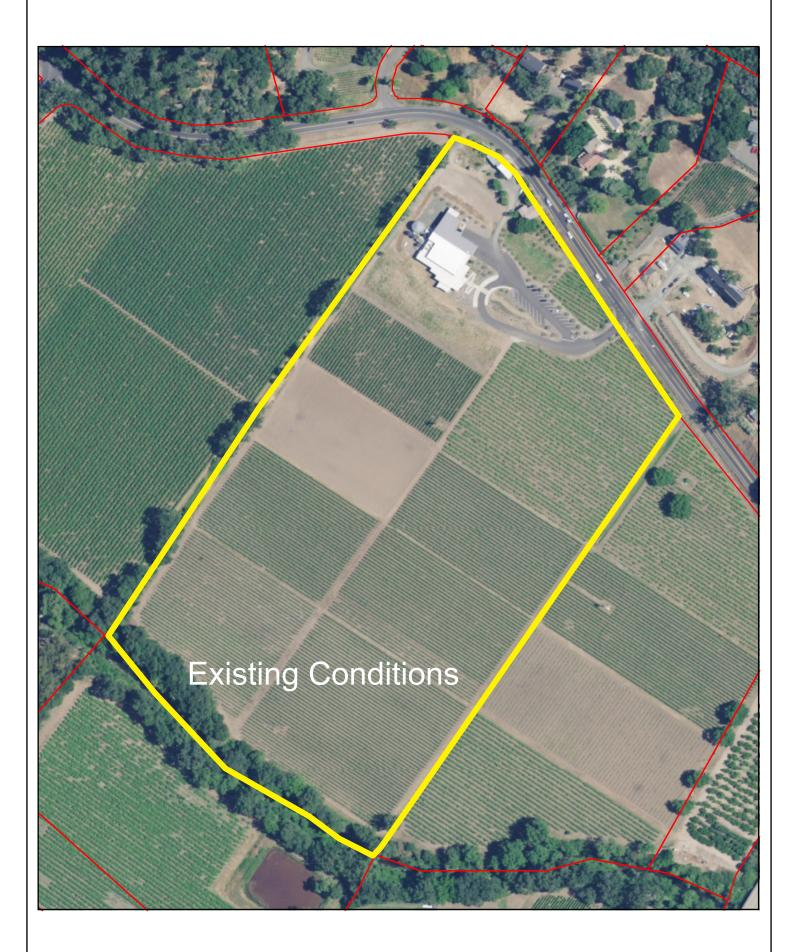
—— Airport

----- Railroad

Airport Clear Zone

TITUS VINEYARDS





03

TITUS VINEYARDS



UP

9C

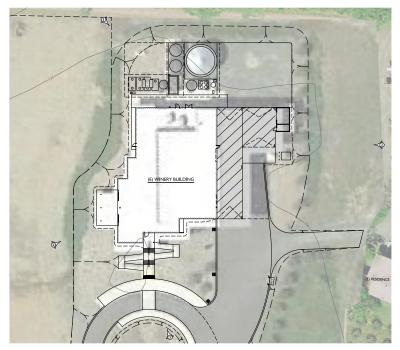
TITUS VINEYARDS



PHOTO I



PHOTO 4



SITE PHOTO EXHIBIT

SCALE: 1" = 30"



PHOTO 3 LOOKING WESTERLY TOWARDS WINERY

PHOTO 2