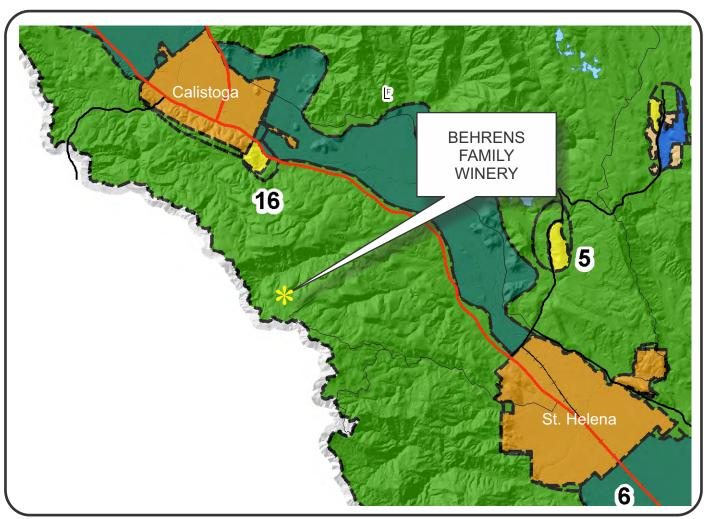
"["

Graphics

NAPA COUNTY LAND USE PLAN 2008 - 2030





LEGEND



URBANIZED OR NON-AGRICULTURAL



Cities

Urban Residential*

Rural Residential*

Industrial

Public-Institutional

Napa Pipe Mixed Use

OPEN SPACE

Agriculture, Watershed & Open Space

Agricultural Resource

APN 020-300-035 02-07-2017

TRANSPORTATION

Mineral Resource

Limited Access Highway

—— Major Road

American Canyon ULL

City of Napa RUL

Landfill - General Plan

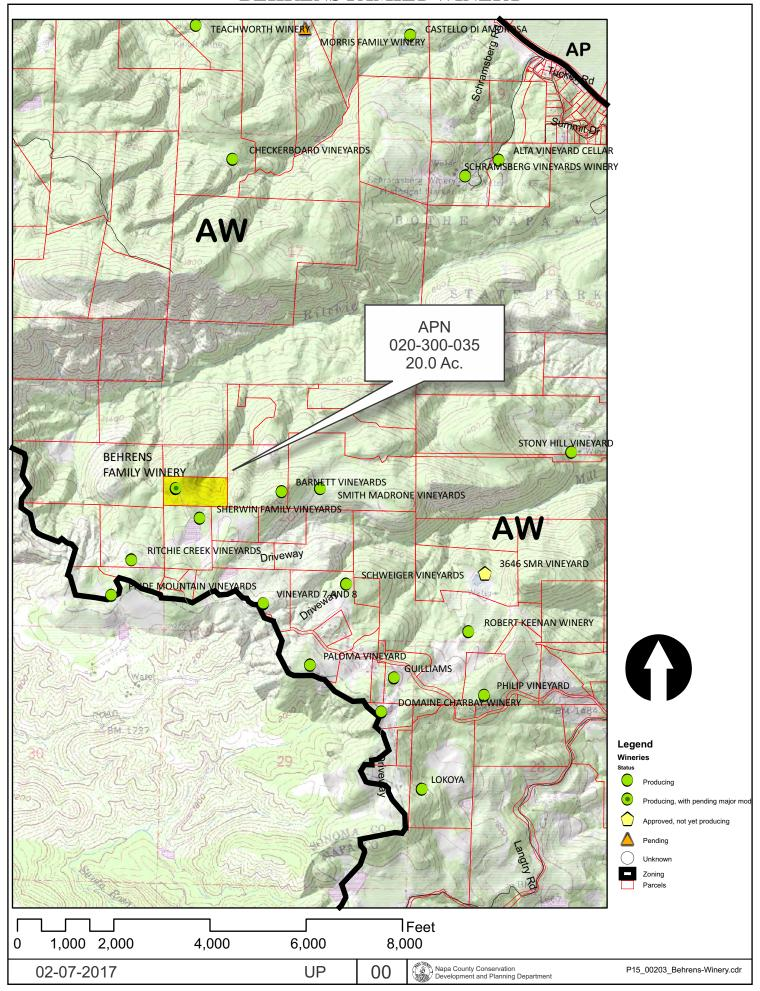
—— Secondary Road

—— Airport

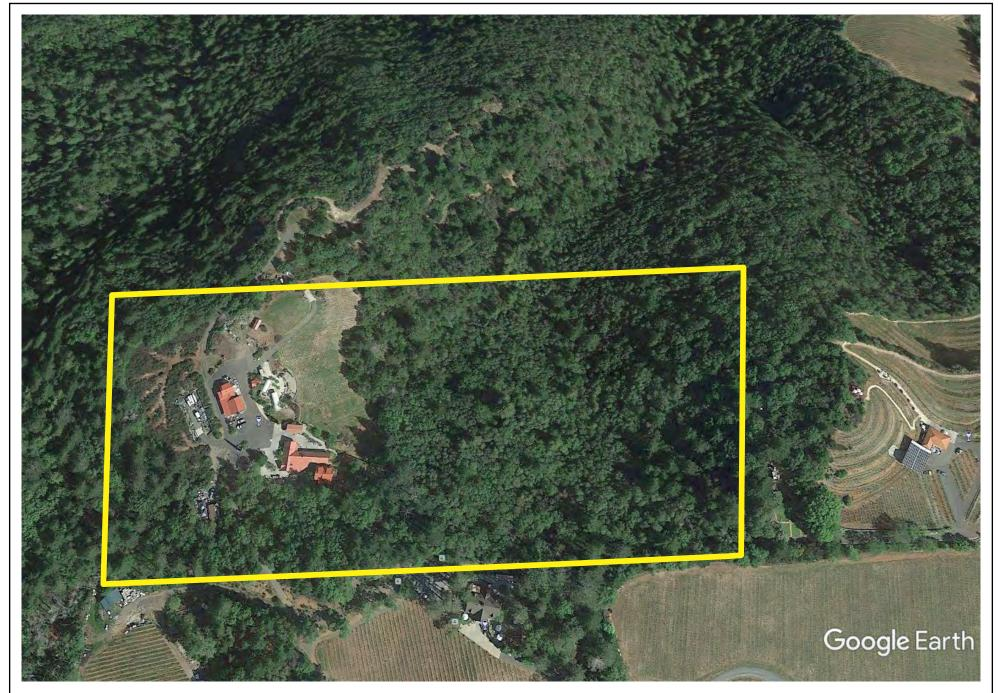
----- Railroad

Airport Clear Zone

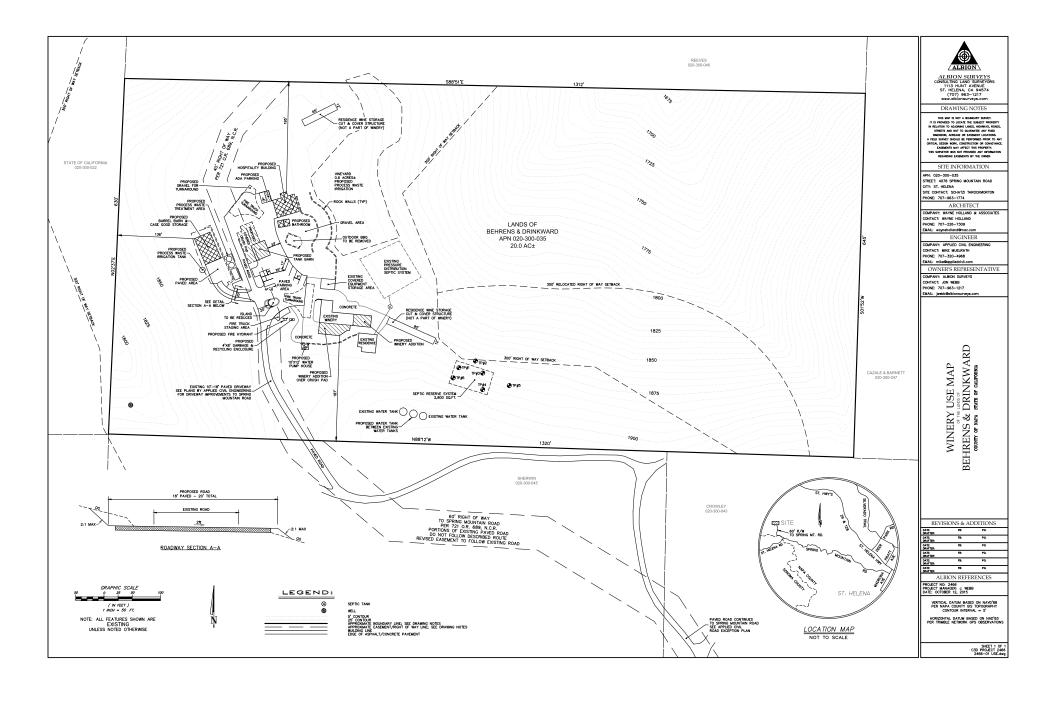
BEHRENS FAMILY WINERY



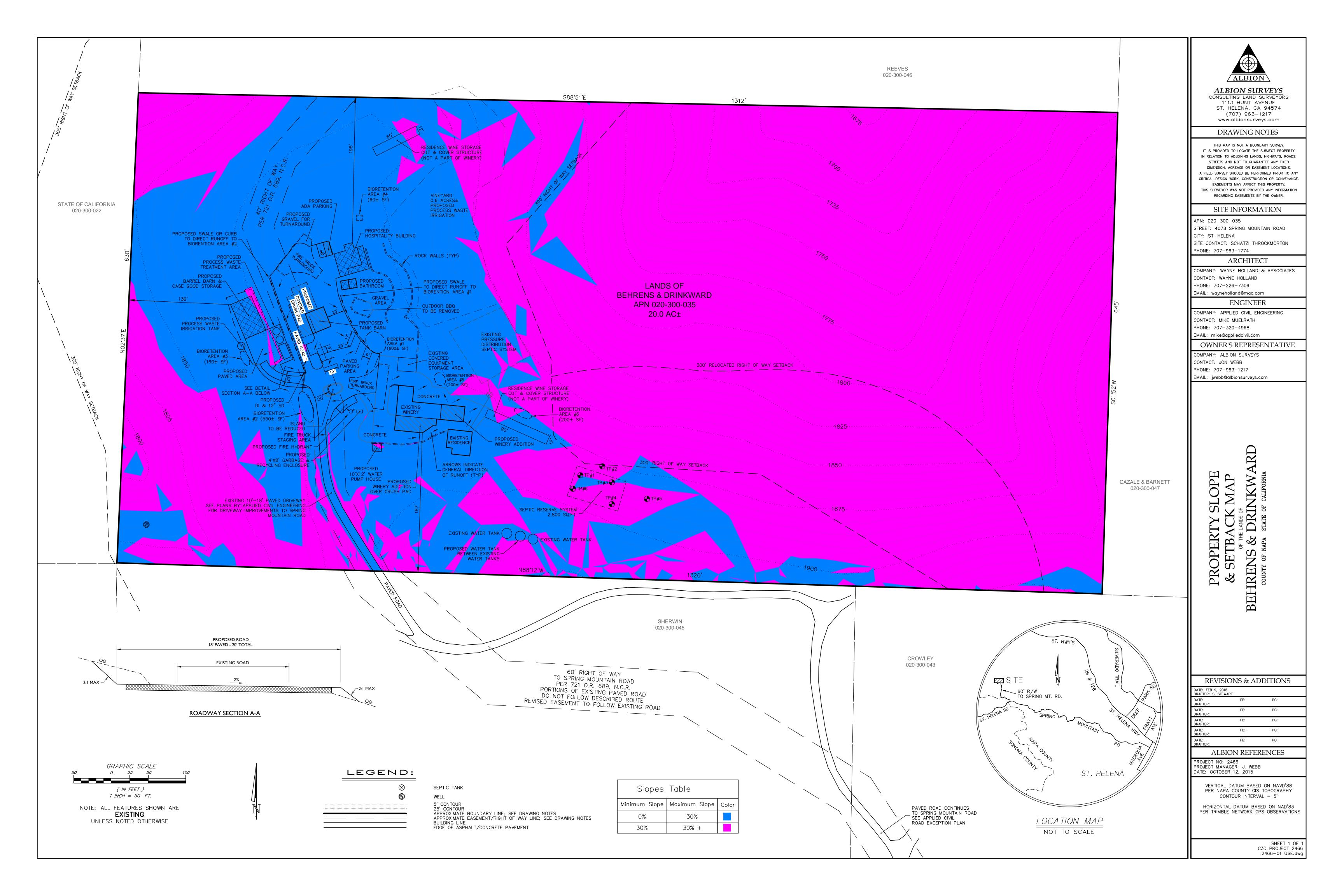
BEHRENS FAMILY WINERY

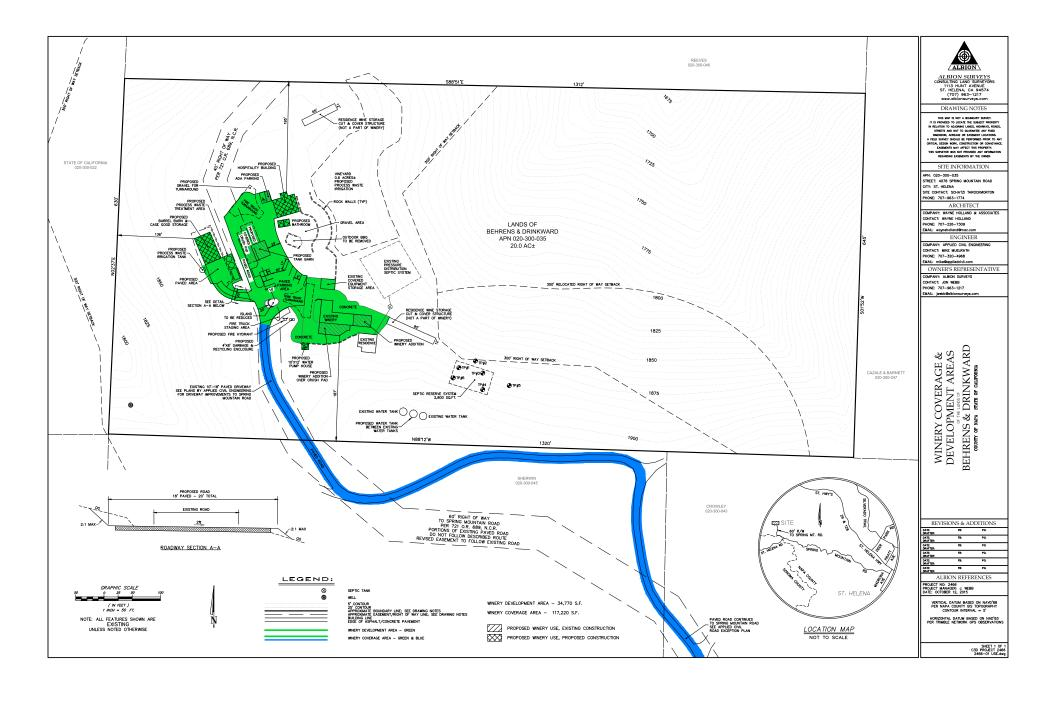


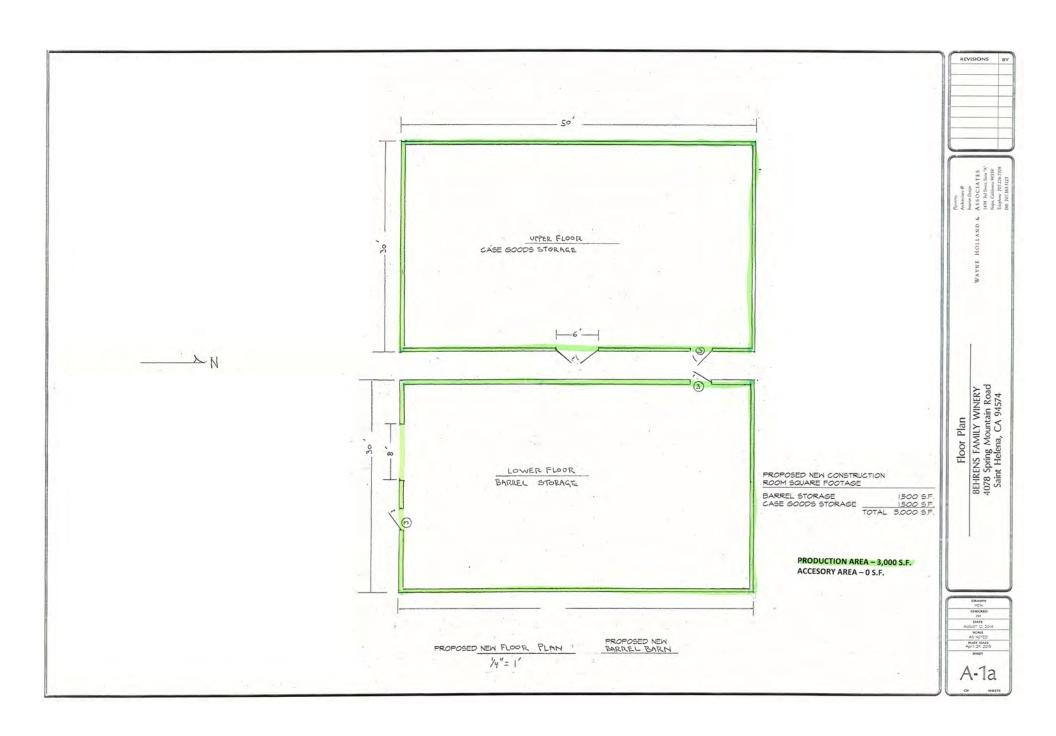
Existing Conditions

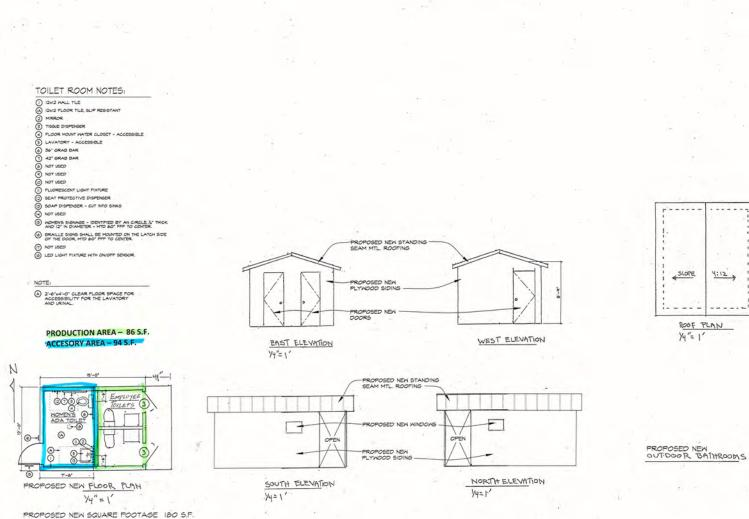















	DKAWN
	MON
	CHECKED
	294
	DATE
AUG	NST (2, 2014
	SCALE
	AS NOTED
	TEAD TOP
199	PH 24, 2015
	SHEET

BEHRENS FAMILY WINERY 4078 Spring Mountain Road Saint Helena, CA 94574

Floor & Elevation Plan

REVISIONS

A-2a

