# **"O"**

# Arger Correspondence December 14, 2016 – Part 3

# McDowell, John

From: Sent: Anthony Arger <aargerlaw@gmail.com> Wednesday, December 14, 2016 9:30 AM

To:

McDowell, John

Cc:

Frost, Melissa; Yeoryios Apallas

Subject:

Re: Mountain Peak Winery Use Permit (#P13-00320-UP) - Additional Documents

Attachments:

CalFire 2.zip

Email 3 of 3.

Please confirm receipt of all 3 emails for inclusion in the record, and thank you again for your assistance.

On Wed, Dec 14, 2016 at 9:23 AM, Anthony Arger < <u>aargerlaw@gmail.com</u>> wrote: Email 2 of 3.

On Wed, Dec 14, 2016 at 9:14 AM, Anthony Arger < <u>aargerlaw@gmail.com</u>> wrote: Dear Deputy Planning Director McDowell,

I have written two separate letters thus far opposing the Mountain Peak Winery project, which were submitted on July 19, 2016 and October 11, 2016, respectively. In the July letter, I included a summary of California Highway Patrol (CHP) incidents and a summary of California Department of Forestry and Fire Protection (CalFire) incidents that have occurred on Soda Canyon Road over the last several years as exhibits 14 and 16, respectively. In the October letter, I included an updated summary of CHP incidents on Soda Canyon Road, which was attached as exhibit 20.

As indicated in both letters, I personally prepared all of the summary reports by taking and summarizing the information directly from the CHP and CalFire incident reports and declared under penalty of perjury that the summaries are accurate. I also offered to provide full copies of the reports upon request.

Although I have not yet received any such request from the County of Napa or the applicant, I am nonetheless providing copies of the original CHP and CalFire reports and ask that they be made part of the administrative record in the event that any party objects to the summary reports and/or would like to verify the information contained in the summary reports.

Accordingly, attached to this email and two others forthcoming due to size, please find copies of the CHP and CalFire incident reports to be printed and included with the Mountain Peak Winery file as part of the administrative record.

Please do not hesitate to let me know of any questions and thank you in advance for your assistance. Take care and wishing you and your family a wonderful holiday season.

Sincere regards, Anthony

Anthony G. Arger, Esq.

(775) 750-6545

Email: aargerlaw@gmail.com



Incident Number: 13-CALNU 001055

Incident Name: SODA Event Number: 13001475

# **Detail Report-All Segment**

Incident Location

Incident Status: CLS

Location: 3000 SODA CANYON RD ,NAPA

Apartment:

Lo Cross: 1000 BLK CHIMNEY ROCK RD

DRIVEWAY Hi Cross:

City:

NAPA

NAPA County:

Map Page: 409 F 1

Loc Com:

Latitude: 38.429627

28 T07N R04W M

CALNU CALNU Dispatch Zone: 9

1416 Battalion:

Legal:

Longitude: -122.301517 28\_T07N\_R04W\_M

Jurisdiction: CANPA

Resp. Area: Atom:

N63 N63

UTM: LEGAL 10 560966 4253716

0

Reporting Party Information

Caller Name:

Caller Phone:

Caller Loc:

Incident Type/Response Information

Call Source:

NAPA

Final Incident Type: FIRE, DEBRIS

Initial Incident Type: FIRE, DEBRIS

Dispatch Level: N

Response Plan: MIS1

Agency:

DPA Agency:

Response Level: 1

Incident Date/Time Summary

Incident Call Rec.:

Incident Keystroke: 02/16/2013 11:21:29

Incident Entry:

02/16/2013 11:23:44

Personnel ID BBAUMAN

CAD Workstation

Fire Information

02/16/2013 11:24:12

ESMITH

INUCAD01 LNUCAD04

Incident Dispatch: Incident Closed:

02/22/2013 15:25:32

Status:

Contained:

Controlled:

Fire Report Person:

SCHEPENS

Total Acres Burned :

Investigation Report Person:

Time Summary:						
WAI	DSP	ENR	ONS	AAC	CLS	WAI
11:23.44	11:24.12	11:26.16	11:44.31	12:59.12	12:59.51	15:24.12
CLS					•	
15:25.32						



Incident Number: 13-CALNU 002964

Incident Name: SODA Event Number: 13003968

# **Detail Report-All Segment**

Incident Location

Incident Status: CLS

Location: 1314 SODA CANYON RD ,NAPA

Apartment:

Lo Cross: 1199 BLK SHADY OAKS DR

Hi Cross:

LOMA VISTA DR

City:

NAPA

County:

Map Page: 429 G 3

Loc Com:

Latitude: 38.370994

Longitude: -122.283253

Agency: Jurisdiction: CALNU CALNU CANPA

Dispatch Zone: 9 Battalion:

1416 N61

Legal: UTM:

15 TO6N RO4W M 10 562611 4247222 DPA Agency:

NAPA

Response Plan: NYWB

Resp. Area: N61 Atom:

LEGAL

15 TO6N RO4W M

Reporting Party Information

Caller Name: Caller Loc:

Caller Phone:

911 Call Source:

Incident Type/Response Information

Final Incident Type: FIRE, WILDLAND

Initial Incident Type: FIRE, WILDLAND

Response Level: 1

Incident Date/Time Summary

Incident Call Rec.: 05/01/2013 18:23:42

Dispatch Level: L

Incident Keystroke: 05/01/2013 18:23:42 Incident Entry:

05/01/2013 18:25:40

Personnel ID LKARLOW CDUNCAN

CAD Workstation LNUCAD01

LNUCAD01

05/01/2013 18:27:20 Incident Dispatch: Incident Closed:

05/04/2013 18:20:18

Fire Information

Status:

Contained:

Controlled:

Fire Report Person:

MILLOSOVICH

Total Acres Burned: 20

Investigation Report Person:

Time Summary:

WAI DSP 18:25.40 18:27.20

ENR 18:30.08

ONS 18:40.08

AAC 18:09.09

CLS 18:20.18



County:

Incident Number: 15-CALNU 001455

Incident Name: SODA CANYON RD NAPA

Event Number: 15001788

# **Detail Report-Segment Summary**

Incident Location

Incident Status: CLS

Location: 1900-SODA CANYON-RD NAPA Apartment: -- Apartment: --

LOMA VISTA DR

SODA SPRINGS RD Hi Cross:

Lo Cross: City:

NAPA

NAPA

Map Page: 409\_H\_7

Loc Com:

Latitude: 38.387950 Longitude: -122.282413 10 TO6N RO4W M Agency: Jurisdiction: CANPA DPA Agency:

CANPA

Battalion: 1416 N19 Resp. Area:

Dispatch Zone: 9.

Legal: UTM:

10 562669 4249104

CANPA

N19 Atom:

LEGAL

10\_T06N\_R04W\_M

Reporting Party Information

Caller Name:

Caller Phone:

Call Source: NAPA

Caller Loc:

Incident Type/Response Information

Final Incident Type: HAZ, ELECTRICAL

Response Plan: HS00

Initial Incident Type: HAZARD TREE DOWN

Response Level: 1

Dispatch Level: N Incident Date/Time Summary

Incident Call Rec.:

Incident Keystroke: 02/22/2015 7:52:04 02/22/2015 Incident Entry:

7:52:39

Personnel ID CDUNCAN

CAD Workstation LNUCAD01

Incident Dispatch:

02/22/2015 7:53:26

**JBRADLEY** 

LNUCAD02

Incident Closed: 02/22/2015 8:19:10

Fire Information

Status:

Contained:

Controlled:

Fire Report Person:

SCHEPHENS

Total Acres Burned :

Investigation Report Person:

Time Summary:

DSP WAI 7:53.26 7:52.39

ONS ENR 8:08.36 7:54.44

AAC 8:19.03

CLS 8:19.10

Unit Status Details

E1466

DSP 7:54:44

ENR 7:54:44

ONS 8:08:36

AIQ 8:19:03

E25

DSP 7:53:25

AIO 7:54:59

VOL13

DSP 7:53:26

AIO 7:53:26

Incident Remarks:

02/22/2015 7:52:39 TREE DOWN W/ POSS PHONE WIRES IN THE RDWY

CDUNCAN

02/22/2015 8:08:45 E1466 - NEG PLD,

CDUNCAN

02/22/2015

**JERADLEY** 

02/22/2015

8:12:53 8:16:46 e1466- additional pole, #50 about 1/2 mile past current location ATT TICKET #PE3SHX77

CDUNCAN

POLE 50 , 2 POLES INVOLVED



Incident Number: 15-CALNU 001522 Incident Name: SODA CANYON RD NAPA

Event Number: 15001878

# **Detail Report-Segment Summary**

Incident Location

Incident Status: CLS

Location: 1407 SODA CANYON RD , NAPA

Lo Cross: 1199 BLK SHADY OAKS DR

County: NAPA

Hi Cross:

LOMA VISTA DR

NAPA

Response Plan: MED5

Map Page: 429 H 2/429 H 2

1407 SODA CANYON RD CNTY NAPA; Loc Com:

Latitude: 38.376219

Agency:

CANPA

Dispatch Zone: 9

\_\_\_Apartment:

Battalion: 1416

Legal:

City:

Longitude: -122.282085 10 TO6N RO4W M

10 562708 4247803

Jurisdiction: DPA Agency:

CANPA CANPA

Resp. Area:

Atom:

N19 N19

UTM: LEGAL

10 TO 6N RO 4W M

0

Reporting Party Information

Caller Name: Caller Loc:

Caller Phone:

C2C Call Source:

Incident Type/Response Information

Final Incident Type: MEDICAL

Initial Incident Type: MEDICAL

Response Level: 1

Dispatch Level: N Incident Date/Time Summary

Incident Call Rec.:

Incident Keystroke: 02/24/2015 14:40:36

02/24/2015 14:40:36

Personnel ID CISWKS

CAD Workstation

Incident Entry: Incident Dispatch:

02/24/2015 14:41:40

CDUNCAN

CISWKS LNUCAD01

Incident Closed: 02/24/2015 15:19:44

Fire Information

Status:

Contained:

Controlled:

Fire Report Person:

J WHITE

Total Acres Burned :

Investigation Report Person:

Time Summary:

IAW DSP

14:40.36 14:41.40

ENR ONS 14:44.28 14:57.53

AAC 15:19.38

CLS 15:19.44

Unit Status Details

AMR25

DSP 14:41:40

AIQ 15:19:38

E25

DSP 14:41:40

ENR 14:44:28

ONS 14:57:53

QIA 15:19:38

VOL13

DSP 14:41:40

AIQ 14:41:41



Incident Number: 15-CALNU 001598 Incident Name: SODA CANYON RD NAPA

Event Number: 15001975

# **Detail Report-Segment Summary**

Incident Location

Incident Status: CLS

Location: 1218 SODA CANYON RD NAPA

FELIZ RANCH RD Lo Cross:

NAPA

County: NAPA

\_\_\_\_Apartment: Hi Cross: 1199 BLK SHADY OAKS DR

Map Page: 429\_G\_3

City: Loc Com:

Latitude: 38.366691 Longitude: -122.285341 15 TO6N RO4W M

Jurisdiction: DPA Agency:

Agency:

CANPA CANPA CANPA

Dispatch Zone: 9 Battalion: Resp. Area:

1416 N19 N19

Legal: UTM: LEGAL

10 562432 4246743 15\_T06N\_R04W\_M

0

Reporting Party Information

Caller Name:

Caller Phone:

Call Source:

Atom:

Caller Loc: Incident Type/Response Information

Dispatch Level: N

Final Incident Type: PA, PERSON

Response Plan: PAPO

8:54:43

8:54:43

Initial Incident Type: PA, PERSON

Response Level: 1

Incident Date/Time Summary

Incident Call Rec.: 02/27/2015

Incident Keystroke: 02/27/2015 Incident Entry: 02/27/2015

8:55:41 02/27/2015 8:56:22 Personnel ID SPUTMAN JNEAL

CAD Workstation LNUCAD01 LNUCAD02

Incident Dispatch: 02/27/2015 9:10:57 Incident Closed:

Fire Information

Status:

. Contained:

Controlled:

Fire Report Person:

MELENDY

ENR

8:57.14

Total Acres Burned :

Investigation Report Person:

Time Summary:

DSP WAI

8:55.41 8:56.22

AAC 9:10.44 9:10.57

Unit Status Details

E1495

DSP 8:56:22

AIQ 8:57:16

E25

DSP 8:57:14

ENR 8:57:14

ONS 9:04:04

AIQ 9:10:44

ONS

9:04.04

VOL13

DSP 8:56:22

AIO 8:56:22

Incident Remarks:

02/27/2015 8:55:41 SPUTMAN



Incident Number: 15-CALNU 002622

Incident Name: SODA Event Number: 15003296

# **Detail Report-All Segment**

Incident Status: CLS Incident Location Location: 1220 SODA CANYON RD , NAPA Apartment: Hi Cross: 1199 BLK SHADY OAKS DR FELIZ RANCH RD Lo Cross: Map Page: 429\_G\_3/429\_G\_3 NAPA NAPA City: County: 1220 SODA CANYON RD CNTY NAPA; Loc Com: Latitude: 38.366797 Dispatch Zone: 9 CANPA Agency: CANPA Battalion: 1416 Longitude: -122.285361 Jurisdiction: CANPA N6 15\_T06N\_R04W\_M DPA Agency: Resp. Area: Legal: 10 562430 4246755 Atom: UTM: 0 LEGAL15\_T06N\_R04W\_M

Reporting Party Information

Caller Name: Caller Phone:
Caller Loc: Call Source: C2C

Incident Type/Response Information

Final Incident Type: FIRE, WILDLAND Initial Incident Type: PA, PERSON

Dispatch Level: L Response Plan: FWLO Response Level: 1

Incident Date/Time Summary

Incident Call Rec.:

 Incident Keystroke:
 04/06/2015
 15:45:56
 Personnel ID
 CAD Workstation

 Incident Entry:
 04/06/2015
 15:45:56
 CISWKS
 CISWKS

 Incident Dispatch:
 04/06/2015
 15:48:45
 JBRADLEY
 LNUCAD02

Incident Closed: 04/13/2015 7:43:20

Fire Information

Status: Contained: Controlled:

Fire Report Person: ROGERS Total Acres Burned: 0

Investigation Report Person:

Time Summary: ONS AAC CLS WAI ENR WAI DSP 7:43.00 16:00.33 16:35.08 16:35.13 15:53.07 15:48.45 15:45.56 CLS 7:43.20



Incident Number: 07-CALNU 001603

Incident Name; SODA CANYON RD SODA\_C 36

Event Number: 07001897

#### Detail Report-All Segments

Incident Location					Incident	Status: CLS
Location: 1035 SOD. Lo Cross: RAMP City: SODA_CAN		,soda_canto	нара	Hi Croos: Map Page:	Apartmen FELIZ RANCE RD 429_04	t.
	587	и_н	Agency: Jurisdiction: DPA Agency:	CAMPA CAMPA CALMU	Dispatch Zone Battalion: Resp. Arcs: Atom:	:: 9 1416 N19 N19
Reporting Party Inform	ation	······································				
Caller Name: Caller Loc: Incident Type/Response		<u> </u>			Caller Phone: Call Source: NAP	A
Incident Type: ME Dispatch Level: L Incident Date/Time Sum	DICAL			Response Plan: Response Level:	MISC 1	
Incident Call Rec.; Incident Keystroke: Incident Entry: Incident Dispatch: Incident Closed: Fire Information		07 17:22:40 07 17:23:02	<b>.</b> !	Personnel ID JBENGUER MCRABTRE	Lar	orkstation UCADO5 UCADO1
Status:		Contained	!:		Controlled:	
	) 	AAC 17;27.39	CLS 17:45.53			
Unit Status Details			•			
	RTQ 27:16	AIQ 17:27:37				
	11Q 27:39		~			
Incident Remarks:   03/16/2007   17:22:40	Lifeli	ne Alasm				JBZNGUZR



Incident Number: 07-CALNU 001603

Incident Name: SODA CANYON RD SODA\_C 36

Event Number: 07001897

			Detail Report-All Segments		
LOCVER	03/16/2007	17:22:12		JBZNGUER	LNUCAD05
ENTRY	03/16/2007	17:22:40	· · · · · · · · · · · · · · · · · · ·	JBENGUER	LNUCADO5
SUGDEF	03/16/2007	17:22:56			· · · · · · · · · · · · · · · · · · ·
Lovel 1, P	ath: A 1 MVH				
suag	03/16/2007	17:22:57	***************************************	· · · · · · · · · · · · · · · · · · ·	
Primary: V	OL13[VOL]#1, E	25 ENG1 #2, #1472[	ENG3]#2		
SUGG	03/16/2007	17:22:57			
Hearby: VO	L14 (VOL)#15				
FREQA	03/16/2007	17:23:01		MCRABTRE	LKUCAD01
Command: NA	PA CO FIRE;2	Primary Tactical:NJ	APA CO TAC Alternate Tactical	: (none)	
DSP	03/16/2007	17:23:01		MCRABTRE	LNUCAD01
<none>&gt;</none>	SODA CANYON RI	5 20py C 36			
TRNS	03/16/2007	17:23:02		MCRABTRE	LHUCAD01
6/CHD					
INCH	03/16/2007	17:23:02		MCRABTRE	THACYD01
Site Numbe	r \$CALNUGG1603	Crestad			
INCH	03/16/2007	17:23:02		MCRABTRE	THACEDO1
Jurisdicti	on Number \$CAN	PA000529 Created			
DSP	03/16/2007	17:23:02		MCRABTRE	LNUCADÓL
AOPI3 (AOP	) E25 (ENGL) :	JURISDICTION NUMBER	R \$CANPACO0329		
PRIUNIT	03/16/2007	17:23:02		MCRABTRE	THUCAD01
VOL13					
MISC	03/16/2007	17:27:13		Jbenguer	LNUCADO5
per Nps 4	cancel false at	larm (command: M)			
RTQ	03/16/2007	17:27:16		MCRABTRE	LNUCAD01
E25					
INCH	03/16/2007	17:27:34		jbenguer	LNUCADOS
Fire Numbe	r \$0NE00139 Cr	eated			
CENG	03/16/2007	17:27:34		jeenguer	LHUCADOS
Type: MED	==> FFA:TypeDe:	ecr: MEDICAL **> F	IRE, FALSE ALARM/Respid: MED3	==> HISC;	
AIQ	03/16/2007	17:27:37		MCRABTRE	LHUCADO1
E25					
AAC	03/16/2007	17:27:39		MCRARTRE	LNUCAD01
AIQ	03/16/2007	17-27-30		MCRABTRE	LSUCADO1
-	10, 20, 2001			PPERMIT RE	MANCHIAL
	63/16/2003	17:45:53		Managana	150204001
	, 10, 100,	41174.43		CARACTE	THE CANAL
FRENAME	03/16/2007	17:45:53		MCRABTRE	1MDCap01
				***********	DIVUEDUI
REC				JARNGIAN	LADICADOS
				VAMITY DAD	40-3 1-10 4 4
<none>&gt;</none>	03/16/2007 03/16/2007 FLETCHER			MCRABTRE  MCRABTRE  JEENGUER	LNUCADO1  LNUCADO5



Incident Number: 07-CALNU 006542

Incident Name: SODA CANYON RD SODA\_C 42

Event Number: 07007436

#### Detail Report-All Segments

neident Locat.	ion				Inci	dent Status:	CLS
Lo Cross:	1200 SODA CANYON S FELIZ RANCE RD SODA_CANYO	County:	н Нара	Hi Cross: Map Page:	SHADY OAKS D	rtment: R	
Longitude: Legal:	38.362441 -122.284545 15_106H_R06W_H 10_562505_4246272		Agency: Jurisdiction: DPA Agency:	Canpa Canpa Calmu	Dispatch Battalion Resp. Arc Atom:	n: 1416	
LEGAL	15_T06N_R	04M <sup>™</sup> H		0			
Reporting Fart Caller Name; Caller Loc:					Caller Phone: Call Source:	2527599 911	
	Response Informat. e: FIRE, WILDL		R	esponse Plan:	FWL6	······	
Dispatch Lev			R	esponse Level:	1	·····	
Incident Cal Incident Key Incident Ent Incident Dis Incident Clo	1 Rec.; 09/02/; stroke: 09/02/; ry; 09/02/; patch: 09/02/;			Personnel ID JHEAL REARIAS	¢.	AD Workstation IMUCADO3 LNUCADO2	····
Fire Informati							
Status:		Contained	[:		Controlled:		
Time Summary: WAI 12:05.33	DSP 12:06.56	ENR 12:14.30	ONS 12:21.16	AAC 13:39.00	CLS 13:39.14		



Incident Number: 07-CALNU 006542

Incident Name: SODA CANYON RD SODA\_C 42

Event Number: 07007436

and the state of t

Dist   Status Details   AA140   DSF   A10   12:06:53   12:16:45   AAD1   DSP   A10   12:06:56   12:21:11   AAD2   DSF   AT0   12:06:56   12:21:13   B1607   DSF   DMS   A10   12:06:53   12:21:16   13:10:17   C104	
DSF AIQ 12:16:45  ALD1  DSP AIQ 12:06:56	
12:06:53	
DSP AIQ 12:21:11  ALD2  DSF AIQ 12:21:13  B1407  DSF OMS AIQ 12:06:53 12:21:16 13:10:17  C104	
12:06:56	
DSF ATQ 12:06:56 12:21:13	
12:06:56 12:21:13  B1407  DSP ONS AIQ 12:06:03 12:21:16 13:10:17  C104	
DSF OMS AIQ 12:06:53 12:21:16 13:10:17	
12:06:53 12:21:16 13:10:17 C104	
,	
DSF ATQ 12:06:54 12:16:49	
01442	
DSP AIQ 12:05:56 12:21:09	
01446	
DSF AIQ 12:06:56 12:21:07	
E1479	
DSF ENR ONS RTQ AIQ 12:06:55 12:21:04 12:30:26 13:03:06 13:28:45	
E1492	
DSF RTQ AIQ 12:06:55 12:21:37 12:25:24	
22162	
DSP ZHR ONE ATQ ZHR DSP ONE 12:06:55 12:26:51 12:37:56 12:38:12 12:38:12 12:38:15	
RTQ AIQ 12:58:16 13:39:00	
22163	
DSP EHR ONS ATQ 12:06:54 12:21:00 12:21:26 13:33:56	
22181	
D5P RTQ AIQ 12:06:55 12:21:47 12:28:33	
225	
DSP ZHR ONS AIQ 12:06:54 12:14:30 12:21:18 13:14:16	
T85	
DaP AIQ 12:06:53 12:16:45	
T66	



Incident Number: 07-CALMU 006542

Incident Name: SODA CANYON RD SODA\_C 42

Event Number: 07007436

#### Detail Report-All Segments

DSP 12:06:53	RIQ 12:16:45
12:06:53	12:10:45
<b>T90</b>	
DSP	AIQ
12:06:54	12:11:13
T91	
DSP	AIQ
12:11:26	12:16:45
VOL13	
DSP	AIQ
12:06:54	12:16:56
VCL16	L
ļ	
D5P	DIG
12:06:56	12:16:56
WT16	
DSP	Arg
12:06:55	12:21:31
	1
Incident Remar	
t	



Incident Number: 07-CALNU 006542

Incident Name: SODA CARYON RD SODA\_C 42

Event Number: 07007436

REC		12:04:53		JEAL	LMUCAD03
	03/02/2007	12.04.33		GREAL	anocao93
LOCVER	09/02/2007	12:05:07		THEAL	LNUCADO3
EHTAY	09/02/2007	12:05:33		JHEAL	LHUCADO3
sugg	09/02/2007	12:05;43			
22163(2HG3)	#2, E25.+[ERG	1]#2, WT16[H/T1]#  022]#6, VOL16[VOL	2, 22162.X[ENG3]#5, 214	#2, C104(HEL2)#3, VOL13[VOL]  79[ENG3]#6, E1482[ENG3]#6, D1[CRW1]#18, ALD2[CRW1]#18	¥1,
EXPIRE	09/02/2007	33,86,36			
	at expired af				
FREGA	09/02/2007			REARIAS	LNUCADO2
Command: NAE			MAPA CO TAC Alternate		
DSP	09/02/2007			RFARIAS	LNUCAB02
	SODA CANYON R			- MANAGE	
INCH	09/02/2607		······	RFARIAS	LNUCADO2
	SCALNUOD6542				
INCH	09/02/2007			RYARIAS	LHUCAD02
	\$0NE00767 Cx			420 440 4646	
INCH		12:06:56	······································	RFARIAS	LHUCADO2
		PACCIPAT Created		7.7.2.1.0	4000000
D3P	69/02/2007			RFARTAS	LNUCADO2
B1407 (BAT)	AA140 (A/A)	T85 (A/T3) T86 (A	/T3) T90 (A/T2) C104 (H	EL2) VOL13 (VOL) 22163 (2MG3)	
(ENG1) WT16	(W/T1) E2162	(ENG3) 21479 (EN		(ENG3) D1442 (DOZ2) VOL16 (VO	
PRIUNIT	09/02/2007	12:06:56	_ <del></del>	rfarias	LHUCAD02
B1407					
TRNS	09/02/2007	12:07:00		RFARIAS	LHUCADO2
	09/02/2007	12:07:00		RFARZAS	LHUCADO2
TRNS		12:07:00		RFALLESE	LHUCADO2
TRHS G/CND AIQ	09/02/2007				
TRNS G/CND AIQ T90 FREQA	09/02/2007	12:11:13	HAPA CO TAC Alternate	RPALLESE JNEAL	laucado4
TRNS G/CND AIQ T90 FREQA	09/02/2007 09/02/2007 'A CO FIRE:2	12:11:13	HAPA CO TAC Alternate	RPALLESE JNEAL	laucado4
TRNS G/CHD AIQ T90 FREQA Command: NAS	09/02/2007 09/02/2007 'A CO FIRE:2	12:11:13 12:11:26 Frimary Tactical:	NAPA CO TAC Alternate	RPALLEZE JNEAL Tactical: (None)	LNUCADO4
TRNS G/CND AIQ T90 FREQA Command: NAI	09/02/2007 09/02/2007 A CO FIRE:2 09/02/2007	12:11:13 12:11:26 Frimary Tactical:	HAPA CO TAC Alternate	RPALLEZE JNEAL Tactical: (None)	LNUCADO4
TRNS G/CND AIQ T90 FREQA Command: NAI D3P T91 (A/T2) STATUSK	09/02/2007  09/02/2007  A CO FIRE:2  09/02/2007	12:11:13 12:11:26 Primary Tactical: 12:11:26		RPALLEZE JNEAL Tactical: (None)	LNUCADO4
TRNS G/CND AIQ T90 FREQA Command: NAI D3P T91 (A/T2) STATUSK	09/02/2007  09/02/2007  O9/02/2007  09/02/2007	12:11:13 12:11:26 Primary Tactical: 12:11:28		RPALLEZE JNEAL Tactical: (None)	LNUCADO4
TRNS G/CND AIQ T90 FREQA Command: NAI DSP T91 (A/T2) STATUSK ROSCULCE AJ STATUSK	09/02/2007  D9/02/2007  D9/02/2007  09/02/2007  1140 Status ti  09/02/2007	12:11:13  12:11:26  Primary Tactical: 12:11:26  12:11:26	: 5 МІН	RPALLEZE JNEAL Tactical: (None)	LNUCADO4
TRNS G/CND AIQ T90 FREQA Command: NAI DSP T91 (A/T2) STATUSK ROSCULCE AJ STATUSK	09/02/2007  D9/02/2007  PA CO FIRE:2  09/02/2007  140 Status ti  09/02/2007  442 Status ti	12:11:13  12:11:26  Primary Tactical: 12:11:26  12:11:56  mor expired after 12:11:56	: 5 МІН	RPALLEZE JNEAL Tactical: (None)	LNUCADO4
TRNS G/CND AIG T90 FREQA Command: NAI DSP T91 (A/T2) STATUSK Resource AI STATUSK Resource DI	09/02/2007  D9/02/2007  D9/02/2007  D9/02/2007  140 Status ti 09/02/2007  442 Status ti 09/02/2007	12:11:13  12:11:26  Primary Tactical: 12:11:26  12:11:56  12:11:56  12:11:56  Limer expired after 12:11:56	: 5 МІН	RPALLEZE JNEAL Tactical: (None)	LNUCADO4
TRNS G/CND AIG T90 FREQA Command: NAI DSP T91 (A/T2) STATUSK Resource AI STATUSK Resource DI	09/02/2007  09/02/2007  09/02/2007  09/02/2007  1140 Status ti 09/02/2007  442 Status ti 09/02/2007	12:11:13  12:11:26  Primary Tactical: 12:11:26  12:11:56  12:11:56  12:11:56  12:11:56	: 5 МІН	RPALLEZE JNEAL Tactical: (None)	LNUCADO4
TRNS G/CMD AIQ T90 FREQA Command: NAI DSP T91 (A/T2) STATUSX Resource DI STATUSX Resource DI STATUSX Resource DI STATUSX	09/02/2007  69/02/2007  A CO FIRE:2  69/02/2007  109/02/2007  1440 Status ti  69/02/2007  4446 Status ti  69/02/2007	12:11:13  12:11:26  Primary Tactical: 12:11:26  12:11:36  Lucr expired after 12:11:36  Lucr expired after 12:11:36  Lucr expired after 12:11:36	: 5 MIN : 5 MIN : 5 MIN	RPALLEZE JNEAL Tactical: (None)	LNUCADO4
TRNS G/CMD AIQ T90 FREQA Command: NAI DSP T91 (A/T2) STATUSX Resource DI STATUSX Resource DI STATUSX Resource DI STATUSX	09/02/2007 09/02/2007 09/02/2007 09/02/2007 140 Status ti 09/02/2007 442 Status ti 09/02/2007 446 Status ti 09/02/2007	12:11:13  12:11:26  Primary Tactical: 12:11:26  12:11:26  12:11:26  12:11:26  ther expired after 12:11:36  ther expired after 12:11:36	: 5 MIN : 5 MIN : 5 MIN	RPALLEZE JNEAL Tactical: (None)	LNUCADO4
TRNS G/CMB AIC 190 FREQA Command: HAI DSP T91 (A/T2) STATUSX Resource AI STATUSX Resource DI STATUSX Resource DI STATUSX Resource DI STATUSX Resource STATUSX	09/02/2007 09/02/2007 09/02/2007 09/02/2007 09/02/2007 1440 Status ti 09/02/2007 .445 Status ti 09/02/2007 .446 Status ti 09/02/2007 .447 Status ti 09/02/2007	12:11:13  12:11:26  Primary Tactical: 12:11:56  12:11:56  Immor expired after 12:11:56	: 5 MIN : 5 MIN : 5 MIN : 5 MIN	RPALLEZE JNEAL Tactical: (None)	LNUCADO4
TRNS G/CMB AIC 190 FREQA Command: HAI DSP T91 (A/T2) STATUSX Resource AI STATUSX Resource DI STATUSX Resource DI STATUSX Resource DI STATUSX Resource STATUSX	09/02/2007  09/02/2007  09/02/2007  09/02/2007  140 Status ti  09/02/2007  442 Status ti  09/02/2007  445 Status ti  09/02/2007  447 Status ti  69/02/2007	12:11:13  12:11:26  Primary Tactical: 12:11:26  12:11:36  Important after 12:11:36  Important after 12:11:36  Important after 12:11:37	: 5 MIN : 5 MIN : 5 MIN : 5 MIN	RPALLEZE JNEAL Tactical: (None)	LNUCADO4
TRNS G/CMB AIG T90 FREQA Command: NAI DSF T91 (A/T2) STATUSX Resource DI STATUSX Resource DI STATUSX Resource DI STATUSX Resource BI STATUSX Resource CI STATUSX	09/02/2007  69/02/2007  A CO FIRE:2  69/02/2007  109/02/2007  140 Status ti  69/02/2007  445 Status ti  69/02/2007  401 Status ti  69/02/2007  104 Status ti  69/02/2007	12:11:26 Primary Tactical: 12:11:26  12:11:26  12:11:36  12:11:36  Impresspired after 12:11:36  Impresspired after 12:11:37  Impresspired after 12:11:37	: 5 MIN : 5 MIN : 5 MIN : 5 MIN	RPALLEZE JNEAL Tactical: (None)	LNUCADO4
TRNS G/CMB AIQ T90 FREQA Command: NAI DSF T91 (A/T2) STATUSX Resource DI STATUSX	09/02/2007  09/02/2007  09/02/2007  09/02/2007  140 Status ti 09/02/2007  442 Status ti 09/02/2007  446 Status ti 09/02/2007  407 Status ti 09/02/2007  04 Status tin 09/02/2007	12:11:13  12:11:26  Primary Tactical: 12:11:26  12:11:26  12:11:56  Imer expired after 12:11:56  Imer expired after 12:11:56  Imer expired after 12:11:57  Imer expired after 12:11:57	: 5 MIN : 5 MIN : 5 MIN : 5 MIN	RPALLEZE JNEAL Tactical: (None)	LNUCADO4
TRNS G/CMD AIG T90 FREQA Command: NAI D3P T91 (A/T2) STATUSX Resource D1 STATUSX Resource D5 STATUSX Resource D5 STATUSX Resource C5 STATUSX Resource A1 STATUSX	09/02/2007  09/02/2007  09/02/2007  09/02/2007  09/02/2007  140 Status ti  09/02/2007  442 Status ti  09/02/2007  446 Status ti  09/02/2007  04 Status ti  09/02/2007  04 Status ti  09/02/2007  05/02/2007  05/02/2007  05/02/2007  05/02/2007	12:11:13  12:11:26  Primary Tactical: 12:11:26  12:11:26  12:11:36  Imprespired after 12:11:36  Imprespired after 12:11:37  Imprespired after	: 5 MIN : 5 MIN : 5 MIN : 5 MIN 5 MIN 5 MIN	RPALLEZE JNEAL Tactical: (None)	LNUCADO4
TRNS G/CHM AIG 190 FREOA Command: NAI D3P T91 (A/T2) STATUSX Resource D1 STATUSX Resource D2 STATUSX Resource D2 STATUSX Resource D3 STATUSX Resource D3 STATUSX Resource D4 STATUSX Resource D5 STATUSX Resource C5 STATUSX Resource A1 STATUSX	09/02/2007  69/02/2007  A CO FIRE:2  69/02/2007  09/02/2007  4140 Status ti  69/02/2007  445 Status ti  69/02/2007  607 Status ti  69/02/2007  104 Status tim  69/02/2007  105 Status tim  109/02/2007  105 Status tim  109/02/2007  105 Status tim	12:11:26 Primary Tactical: 12:11:26  12:11:26  12:11:26  12:11:26  Improve expired after 12:11:36  Improve expired after 12:11:57	: 5 MIN : 5 MIN : 5 MIN : 5 MIN 5 MIN 5 MIN	RPALLEZE JNEAL Tactical: (None)	LNUCADO4
TANS G/CMD AIC 190 FREOA Command: NAI DSP T91 (A/T2) STATUSX Resource AI STATUSX Resource DI STATUSX Resource AI STATUSX Resource AI STATUSX Resource AI STATUSX Resource AI STATUSX	09/02/2007  09/02/2007  09/02/2007  09/02/2007  140 Status ti  09/02/2007  442 Status ti  09/02/2007  446 Status ti  09/02/2007  450 Status ti  09/02/2007  151 Status ti  09/02/2007  152 Status ti  09/02/2007  152 Status ti  09/02/2007  153 Status ti  09/02/2007  154 Status ti  09/02/2007  155 Status ti  09/02/2007	12:11:13  12:11:26  Primary Tactical: 12:11:26  12:11:26  12:11:26  12:11:36  Imer expired after 12:11:37	: 5 MIN : 5 MIN : 5 MIN : 5 MIN 5 MIN 5 MIN	RPALLEZE JNEAL Tactical: (None)	LNUCADO4
TANS G/CMD AIC 190 FREOA Command: NAI DSP T91 (A/T2) STATUSX Resource AI STATUSX Resource DI STATUSX Resource AI STATUSX Resource AI STATUSX Resource AI STATUSX Resource AI STATUSX	09/02/2007  09/02/2007  09/02/2007  09/02/2007  140 Status ti  05/02/2007  442 Status ti  05/02/2007  445 Status ti  05/02/2007  104 Status ti  05/02/2007  104 Status ti  05/02/2007  105 Status ti  05/02/2007  105 Status ti  05/02/2007  107 Status ti  05/02/2007  108 Status ti  05/02/2007  109/02/2007  109/02/2007	12:11:13  12:11:26  Primary Tectical: 12:11:26  12:11:56  Imprespired after 12:11:56  Imprespired after 12:11:57  Imprespired after 12:11:70  Imprespired after 12:11:57  Imprespired after 12:11:57	: 5 MIN : 5 MIN : 5 MIN : 5 MIN 5 MIN 5 MIN	RPALLEZE JNEAL Tactical: (None)	LNUCADO4



Incident Number: 07-CALNU 006542

Incident Name: SODA CANYON RD SODA\_C 42

Event Number: 07007436

#### Detail Report-All Segments

STATUSK 09/02/2507 12:11:58		
Resource E1482 Status timer expired after 5 MIN		
STATUSX 09/02/2007 12:11:59		
Resource R2181 Status timer expired after 5 HIN		
STATUSX 09/02/2007 12:11:59		
Resource #25 Status timer expired after 5 MIN		
STATUSX 09/02/2007 12:11:59		
Resource E2163 Status timer expired after 5 MIN		
STATUSX 09/02/2007 12:12:00		
Resource VOL16 Status timor expired after 5 MIN		
STATUSX 09/02/2007 12:12:00		
Resource VOLL3 Status timer expired after 5 MIN		
STATUSX 09/02/2007 12:12:00		
Resource T86 Status timer expired after 5 MIN		
STATUSK 09/02/2007 12:12:01		
Resource TBS Status timer expired after 5 MIN		
STATUSK 09/02/2007 12:12:01		
Resource WT15 Status timer expired after 5 MIN		
STATUSX 09/02/2007 12:12:02		
Resource T85 Status timer expired after 5 HIN		
STATUSK 09/02/2007 12:12:02		
Resource WT16 Status times expired after 5 MIN		
ENR 09/02/2007 12:14:30	RFARTAS	LHUCADO2
E25		
STATUSK 09/02/2007 12:16:31		
Resource T91 Status timer expired after 5 MIN		
AIQ 09/02/2007 12:16:45	jneal	ENUCADO3
AA140 T91 T85 T86		
AIQ 09/02/2007 12:16:49	jneal	ENUCADO3
C104		
AIQ 09/02/2007 12:16:56	JNEAL.	LNUCADO3
Vol13 vol16		
ZNR 09/02/2007 12:20:55	RFARIAS	LHUCADO2
l	KFAKIAS	PHOCKDOS
E2162		
EMR 09/02/2007 12:21:00	RFARIAS	LHUCADO2
R2163		
END 09/02/2007 12:21:04	RPARTAS	LNUCADO2
Z1479		
AIQ 09/02/2007 12:21:07	RFARIAS	LNUCAD02
D1446	*** *********	
ł		
A1Q 09/02/2007 12:21:09	REARIAS	LNUCAD02
D1442		
ATQ 09/02/2007 12:21:11	RPARIAS	LNUCADÓ2
ALD1		
XIQ 09/02/2007 12:21:13	RFARIAS	LNUCADO2
ALD2		
FRENAME 09/02/2007 12:21:16	AFARIAS	LHUCAD02
	KIAKIAS	MUCADU2
<none>&gt; SHEW, DAVID B</none>		
OHS 09/02/2007 12:21:16	RFARIAS	LHUCADS2
B1407		
ONS 09/02/2007 12:21:18	RFARTA5	LMUCADO2
525	****	
ONS 59702/2007 12:21:26	RFARZAS	LMUCADG2
22163	AP AR 4 PA	TOTALON
1		
AIQ 09/02/2007 12:21:31	RFARIAS	LNUCADO2
HT16		



Incident Number: 07-CRIMU 006542

Incident Name: SODA CANTON RD SODA\_C 42

Event Number: 07007436

			Detail Report-All Segments		
RTO	09/02/2007	12:21;37		RFARIAS	LHUCADO2
<b>2149</b> 2					
RTQ	09/02/2007	12:21:47		RFARIAS	LNUCADO2
22181					
TAB	09/02/2007	12:22:26		RFARIAS	LNUCADO2
1 (command					
TAB	09/02/2007	12:23:30		KRILL	THOCKDO1
1 (command	09/02/2007	15.25.54		RFARIAS	LNUCADÓ2
E1482	09/02/2001	12:25:24		XFARIAS	THOCKDON
ONS	9970272007	12:26:51		REARIAS	LHUCADO2
£2162	,			***************************************	***************************************
AIQ	09/02/2007	12:28:33		RFARIAS	LNUCADOS
E2181					
ONS	09/02/2007	12:30:26		RPALLESE	LNUCADO4
21479					
AIQ	09/02/2007	12:37:56		RFARIAS	LHUCADÜ2
E2162					
FREGA	09/02/2007			RPARIAS	LNUCADO2
DE Command: NA			APA CO TAC Alternate Tactical:		
E2162 (290	09/02/2007	12:38:12		RFARIAS	LNUCADO2
CHS SHO	09/02/2007	12.20.14		RYARIAS	LNUCADO2
22162	0010414001	12.50.15		REARCAS	INCCADO2
RTQ	09/02/2007	12:58:16		JNEAL	WUCADO3
E2162					
RTQ	09/02/2007	13:03:06		JNEAL	LNUCADO3
81479					
YIO	09/02/2007	13:10:17		JHEAL	LHUCADO3
B1407					
DZZ.	09/02/2007	13:14:16		RPALLESE	LNUCAD04
E25					
STATUSX	09/02/2007				
ATQ	09/02/2007	mer expired after	10 MIM	JYERL	
21479	03/02/2001	13:50:43		JUKRÚ	LPUCAD03
FRENAME	09/02/2007	13-30-39		JEZAL	LNUCADO3
	ID B> PRIVET			DOLAL	BROCKEOS
AIQ	09/02/2507			REARIAS	LNUCAD02
22163					
AlQ	09/02/2007	13:39:00		RFARIAS	LNUCAD02
22162					
AAC	09/02/2007	13:39:00		RFARIAS	LNUCAD02
CLOSE	09/02/2007	13:39:14		RFARIAS	LNUCADO2



Incident Number: 07-CALMU 007408

Incident Name: SODA CARTON RD SODA\_C 44

Event Number: 07008385

#### **Detail Report-All Segments**

Incident Locat	ion				Incident	Status: CLS
Lo Cross:	2150 SODA CANTON 1000 BLK CHINDEX SODA_CANTO	_	napa	Hi Cross: Map Page:	Apartment OLD FOSS VALUEY & 409_G6	
Longitude: Legal:	38.397016 -122.291144 03_T06N_R04W_M 10 561899 4250104	1	Agency; Jurisdiction; DPA Agency:	Canpa Canpa Calmu	Dispatch Zone Battalion: Resp. Area: Atom:	; 9 1426 N19 N19
LEGAL	03_T06N_1	R04₩_H	ŧ	3		
Reporting Part Caller Name: Caller Loc:	y Information				Caller Phone: 9752	130
ncident Type/	Response Informat	ion				
Incident Typ Dispatch Lev		IC COFFISION		sponse Plan: sponse Level:	FWL6	
incident Date/						
Incident Cal Incident Key Incident Ent Incident Dis Incident Clo	stroke: 09/29, ry: 09/29, patch: 09/29, sed: 09/29,	/2007 7:58:49 /2007 8:00:53		Personnel ID JBENGUER JRENGUER	saru	rkstation CADO3 CADO3
Fire Informati	lon					
Status:		Contained			Controlled:	
Time Summey: WAI 7:58.49	DSP B:00,53	ZNR 8:05.19	o∺s 8:12.01	AAC B:36.50	CLS 8:37.13	



Incident Number: 07-CALNU 007408
Incident Name: BODA CAHYON RD SODA\_C 44

Event Number: 07008385

			etan Report-A	u segments			
Unit Status De	taila						
AA140							
DSP	QIA						
8:00:52	6:01:42						
B1414							
9:00:52	ENR 8:95:13	ONS 0:12:16	AXQ 8;36;19				
C104				•			
D\$P 8:00;52	AZQ 8:01:55						
D1446	L						
DSP	ENR 1	RTG	AlQ				
8:00:53	8:05:12	8:12:08	8:36:50				
DEL1	1		·				
DSP	aro						
8:00:53	8:02:01						
21470							
DSP	ENR	RTO	ATQ				
8:00:53	8:06:12	8:12:08	9:33;11				
E1472				-			
DSP	ENR	RTQ	AIQ	1			
8:90:53	8:06:12	9:12:08	8:36:05				
E1482							
8:00:53	ENR 8:05:12	RTQ 8:12:08	AXQ 8:33:30				
2216	<u> </u>			,			
ENR	DSP	RTQ	AIQ	l			
8;07:06	9:07;06	8:12:08	8:36:09				
225				•			
DSP	क्रमस	ONS	RTQ	ATQ	1		
8:00:53	8:06;12	B:12:01	8:23:53	8;36:00	J		
785							
D5P 8:00:52	AIQ 8:01;42						
T86							
DSP 8:00:52	ATQ 8:01:42						
AOT73	<b>1</b>						
Day	ATQ						
8:00:52	8;12:22						
VOL16	<u></u>						
DSP	AXQ						
8:00:53	9:12:22						
Incident Remar	ks;				*****	***	
09/29/2007 7:	59:49 JUST	BELOW THIS ADD	NE35				JBENGUER



Incident Number: 07-CALNU 007408

Incident Name: SODA CANYON AD SODA\_C 44

Event Number: 07008385

#### Detail Report-All Segments

LOCVER 09/29/2007 7:58:09		
1004EW 0215215001 1:20:02	ASVONSAL	LHUCAD03
EHTRI 09/29/2007 7:58:49	JBENGUER	LHUCAD03
SUGDEF 09/29/2007 7:59:21		
Lovel 1, Path: A 1 HVH		
SUGG 09/29/2007 7:59:21		
Primary: 81414, Vol13[Vol]#1, E1472[RNG3]#2, E25[RNG1]#2 CHNG 09/29/2007 7:59:38	JBENGUER .	LNUCADO3
Priority: 1 **> 3;Type: MTC **> FWL;TypeDescr: MED, TRAFFIC COLLIS		
***> FWL6;	> + *********************************	- · · · · · · · · · · · · · · · · · · ·
SUGDEF 09/29/2007 7:59:44		
5UGG 09/29/2007 7:59:44 Primary: B1414, C104(BEL2]#3, VOL13(VOL]#1, X1472(ENG3)#2, X25(ENG	· 1152 1470/	
EXPIRE 09/29/2007 7:59:51	elec, Eliefendolio	
Fending event expired after 1 MIN		
SUGDEF 09/29/2007 7:59:54		
suga 09/29/2007 7:59:54		
Primary: B1414, C104[REL2]#3, VOL13[VOL]#1, E1472[ENG3]#2, E25[ENG	1]#2, #1470{#NG3]#5	
SUGG 09/29/2007 8:00:19		
Primary: B1414, C104[HEL2]#3, VOL13[VOL]#1, E1472[ENG3]#2, E25[ENG	31)#2, E1470{ENG3}#5	
SUGDEF 09/29/2007 8:06:19		
SUGDER 09/29/2007 8:00:24		
5UGG 09/29/2007 8:00:24		
Primary: B1414, AR140(A/A)#1, T85(A/T3)#1, T85(A/T3)#1, C104(HEL2] E25(ENG1)#2, E1470(ENG3)#5, E1482(ENG3)#6, VOL16(VOL)#7, D1446(DO2		31#2,
FREQR 09/29/2007 8:00:50	JBENGUER .	LNUCADO3
Command: NAPA CO FIRE: 2 Primary Tactical: NAPA CO TAC Alternate To		
DSP 09/29/2007 8:00:50 <none>&gt; SODA CANTON RD SODA C 44</none>	JBEHGUER	LHUCADO3
PRIUNIT 09/29/2007 8:00:53		200CAD03
81414	JEENGUER	
	JBENGUER	LNUCADO3
DSP 09/29/2007 8:00:53	JBENGUER JBENGUER	
DSP 09/29/2007 8:00:53 B1414 (BRT) AA140 (A/A) T85 (A/T3) T86 (A/T3) C104 (BEL2) VOL13 (V	JBERGUER FOL) E1472 (ENGS) E25 (ENGS)	LNUCADO3
DSP 09/29/2007 8:00:53 D1414 (BRT) AA140 (A/A) T65 (A/T3) T86 (A/T3) C104 (HEL2) VOL13 (V	JBERGUER	LNUCADO3
DSP 09/29/2007 8:00:53  B1414 (RAT) AA140 (A/A) T65 (A/T3) T86 (A/T3) C104 (HEL2) VOL13 (YENG3) S1482 (EMG3) VOL16 (VOL) D1446 (D012) DEL1 (CRW1) JURISDIC JNCN 09/29/2007 8:00:53  Jurisdiction Number \$CRMPA002172 Created	JEENGUER FOL) E1472 (ENGS) E25 (ENGI) CTION NUMBER SCANFACC2172	LNUCADO3  LNUCADO3  E1470
DSF 09/29/2007 8:00:53  D1414 (BAT) AA140 (A/A) T85 (A/T3) T86 (A/T3) C104 (HEL2) VOL13 (YEL2) E482 (EMG3) VOL16 (VOL) D1446 (DOL2) D211 (CRW1) JURISDIC INCH 09/29/2007 8:00:53  JURISDICTION Number \$CAMPA002172 Created  INCN 09/28/2007 8:00:53	JEENGUER FOL) E1472 (ENGS) E25 (ENGI) CTION NUMBER SCANFACC2172	LNUCADO3  LNUCADO3  E1470
DSF 09/29/2007 8:00:53 B1414 (BAT) Al40 (R/A) T85 (A/T3) T86 (R/T3) C104 (HEL2) VOL13 (VCH03) E1482 (BNG3) VOL14 (VCL) D1446 (DOE2) DEL1 (CRW1) JURISDIVE INCH 09/29/2007 8:00:53 JURISDIVENTIAL OF SCAMPRO02172 Created HNCN 09/29/2007 8:00:53 Site Number \$CALMU007408 Created	JEENGUER  JOLI E1472 (ENGS) E25 (ENGS)  ETION NUMBER SCAMPAGG2172  JEENGUER  JEENGUER	INUCADOS  E1470  LNUCADOS  ENUCADOS
DSF 09/29/2007 8:00:53  B1414 (BAT) AA140 (A/A) T85 (A/T3) T85 (A/T3) C104 (HEL2) VOL13 (YEMG3) E1482 (EMG3) VOL16 (VOL) D1446 (DOE2) DEL1 (CRWI) JURISDIC IMON 09/29/2007 8:00:53  JURISDICION Number \$CAMFRA002172 Created  IMCN 09/29/2007 8:00:53  Site Number \$CALMR007408 Created  IMCN 09/29/2007 8:00:53	JEENGUER JOL) E1472 (ENGS) E25 (ENGS) DESCRIPTION NUMBER \$CAMPA002172 JEENGUER	LNUCADO3  LNUCADO3  E1470  LNUCADO3
DSP 09/29/2007 8:00:53 B1414 (BAT) Al40 (A/A) T65 (A/T3) T86 (A/T3) C104 (HEL2) VOL13 (YENG3) E1482 (EMG3) VOL16 (VOL) D1446 (DOL2) DEL1 (CRW1) JURISDIC JURY 09/29/2007 8:00:53 JURISDICION Number \$CAMPA002172 Created THCN 09/29/2007 8:00:53 Site Number \$CALUU007408 Created JUCK 09/29/2007 8:00:53 Fire Number \$CALUU007408 Created	JEENSUER FOL) E1472 (ENG1) E25 (ENG1) CTION NUMBER SCAMPAG02172 JEENGUER JEENGUER JEENGUER	INUCADO3  INUCADO3  E1470  LNUCADO3  LNUCADO3
DSP 09/29/2007 8:00:53  B1414 (BAT) Al40 (A/A) T85 (A/T3) T85 (A/T3) C104 (HEL2) VOL13 (YEMG3) B1482 (EMG3) VOL16 (VOL) D1446 (DDE2) DEL1 (CRW1) JURISDIC INCH 09/29/2007 8:00:53  JURISDICATION Number \$CANFRA002172 Created  INCN 09/29/2007 8:00:53  Site Number \$CALMU007408 Created  INCN 09/29/2007 8:00:53	JEENGUER  JOLI E1472 (ENGS) E25 (ENGS)  ETION NUMBER SCAMPAGG2172  JEENGUER  JEENGUER	INUCADO3  INUCADO3  E1470  LNUCADO3  LNUCADO3
DSP 09/29/2007 8:00:53  B1414 (BAT) Al40 (R/A) T85 (R/T3) T86 (R/T3) C104 (HEL2) VOL13 (VERGO) E1444 (BAT) Al40 (R/A) T85 (R/T3) T86 (R/T3) C104 (HEL2) VOL13 (VERGO) E1444 (BAT) AL40 (R/A) VOL14 (VAL) D1444 (BAT) DEL1 (CRW1) JURISDIC INCH 09/29/2007 8:00:53  JURISDICION NUMBER \$CALFRO02172 Created THON 09/29/2007 8:00:53  Site Number \$CALRU007408 Created INCN 09/29/2007 8:00:53  Fire Number \$OMECORS9 Created TRUS 09/29/2007 8:00:56	JEENSUER FOL) E1472 (ENG1) E25 (ENG1) CTION NUMBER SCAMPAG02172 JEENGUER JEENGUER JEENGUER	INUCADO3  INUCADO3  E1470  INUCADO3  LNUCADO3
DSP 09/29/2007 8:00:53  D1414 (BAT) Al40 (R/A) T85 (R/T3) T86 (R/T3) C104 (HEL2) VOL13 (VCH03) E1482 (EMG3) VOL16 (VOL) D1446 (DDC2) DEL1 (CRW1) JURISDIC (LRW3) B1482 (EMG3) VOL16 (VOL) D1446 (DDC2) DEL1 (CRW1) JURISDIC (LRW3) P1492 (LRW3)	JEENGUER  JOLI E1472 (ENGS) E25 (ENGS)  ETION NUMBER SCAMPAGG2172  JEENGUER  JEENGUER  JEENGUER  JEENGUER	INUCADOS  LNUCADOS  E1470  LNUCADOS  LNUCADOS  LNUCADOS
DSF 09/29/2007 8:00:53  D1414 (BAT) AA140 (A/A) T85 (A/T3) T86 (A/T3) C104 (HEL2) VOL13 (YEMO3) E1482 (EMO3) VOL16 (VOL) D1446 (DOE2) DEL1 (CRW1) JURISDIYA (CRW1) PROPERTY OF STATEMENT OF	JEENGUER  JOLI E1472 (ENGS) E25 (ENGS)  ETION NUMBER SCAMPAGG2172  JEENGUER  JEENGUER  JEENGUER  JEENGUER	INUCADOS  LNUCADOS  E1470  LNUCADOS  LNUCADOS  LNUCADOS
DSF 09/29/2007 8:00:53  B1414 (BAT) AA140 (A/A) T85 (A/T3) T86 (A/T3) C104 (BEL2) VOL13 (YEMG3) B1482 (EMG3) VOL16 (VOL) D1446 (DDE2) DEL1 (CRW1) JURISDIC INCH 09/29/2007 8:00:53  JURISDICATION Number \$CANFRA002172 Created  INCN 09/29/2007 8:00:53  Site Number \$CALMBUO07408 Created  INCN 09/29/2007 8:00:53  Fire Number \$ONECO889 Created  INCN 09/29/2007 8:00:56  G/CHD  AIQ 09/29/2007 8:01:42  AA140 T85 T86  IQ 09/29/2007 8:01:55	JEENGUER  FOLL E1472 (ENGS) E25 (ENGS)  DTION NUMBER SCAMPA002172  JEENGUER  JEENGUER  JEENGUER  JEENGUER  JEENGUER  JEENGUER  JEENGUER  JEENGUER	LNUCADO3  LNUCADO3  E1470  LNUCADO3  LNUCADO3  LNUCADO3  LNUCADO3  LNUCADO3
DSF 09/29/2007 8:00:53  D1414 (BAT) AA140 (A/A) T85 (A/T3) T86 (A/T3) C104 (HEL2) VOL13 (YEMO3) E1482 (EMO3) VOL16 (VOL) D1446 (DOE2) DEL1 (CRW1) JURISDIYA (CRW1) PROPERTY OF STATEMENT OF	JEENGUER  FOL) E1472 (ENG1) E25 (ENG1)  CTION MUMMER SCAMPAG02172  JEENGUER  JEENGUER  JEENGUER  JEENGUER  JEENGUER	INUCADOS  E1470  LNUCADOS  LNUCADOS  LNUCADOS  LNUCADOS  LNUCADOS  LNUCADOS
DSP 09/29/2007 8:00:53  B1414 (RAT) Al40 (R/A) T85 (R/T3) T86 (R/T3) CID4 (HEL2) VOLI3 (VERGS) B1482 (RMG3) VOLI6 (VOL) D1446 (DDC2) DEL1 (CRW1) JURISDIC (RMG) B1482 (RMG) VOLI6 (VOL) D1446 (DDC2) DEL1 (CRW1) JURISDIC (RMG) 09/29/2007 8:00:53  JURISDIC NUMBER SCALHUNO7408 CREATED (RMG) 09/29/2007 8:00:53  Site Number SCALHUNO7408 CREATED (RMG) (RMG) 09/29/2007 8:00:53  FIRE Number SOMEOR889 Created (RMG) 09/29/2007 8:00:56  G/CMD (RMG) 09/29/2007 8:01:42  AA140 T85 T86  ATQ 09/29/2007 8:01:55  CID4  AIQ 09/29/2007 8:01:55	JEENGUER  FOLL E1472 (ENGS) E25 (ENGS)  DTION NUMBER SCAMPA002172  JEENGUER  JEENGUER  JEENGUER  JEENGUER  JEENGUER  JEENGUER  JEENGUER  JEENGUER	INUCADO3  LNUCADO3  E1470  LNUCADO3  LNUCADO3  LNUCADO3  LNUCADO3  LNUCADO3



Incident Number: 07-CALBU 007408

Incident Name: sopa canton RD sopa\_c 44

Event Number: 07008385

			etan Report-An Segn	101113	
STATUSX	09/29/2007	8:05:57			
Resource D144	6 Status time	r expired after 5 M	th .		
STATUSX	09/29/2007	B:05:58			
		r expired after 5 M	C)rī		
STATUSX	09/29/2007	0:05:59			
Resource ±147		r expired after 5 M	IN		
STATUSK	09/29/2007	8:05:58	··········		
		r expired after 5 M	TH .		
STATUSX	09/29/2007				
		r expired after 5 M	IH .		
	09/29/2007				
		expired after 5 MIN			
STATUSK	09/29/2007				
		r expired after 5 M	EM .		
enr	09/29/2007	8:06:12		Jaznover	LNUCAD03
£25					
EHR	09/29/2007	9:06:12		JBENGUER .	LNUCAD03
E1472					
ENR	09/29/2007	8:06:12		jbenover	LNUCAD03
21470					
ENR	09/29/2007	8:05:12		JBENOVER	LNUCADO3
E1482		2.22.14			
EHR	09/29/2007	8:06:12		Jernguer	LNUCAD03
D1446					
FREQA	69/29/2007			JBENGUER	LNUCADO3
DE Command: NAPA			CO TAC Alternate Tac		
	09/29/2007	8:07:06		JBENGUER	ENUCADO3
E216 (ENG3)	X67X67====	0:12:01		······	
ONS EZS	09/29/2007	0:14:01		JEZNGUER	LHUCADO3
RTQ	09/29/2007	8:12:08		Jernguer	LHUCADO3
R1Q Z1472	0-119/2007	0.44.100		DENGUER	THOCKDOR
RTC	09/29/2007	8:12:06		JSENGUER	1MUCADO3
E1470	0-/ E 9/ 2001	V-22.V4		OBEHOUSE	MUCANYS
RTQ	09/29/2007	8:12:08		Jeenguer	LNUCADO3
E1482		4++6)40		RAVUNAGO	ENGCADO3
RTO	09/29/2007	8:12:08		JBENGUER	LMUCADO3
E216	/*//****			VDANGVAR	DROCKDOS
RTO	09/29/2007	8:12:08		JBENGUER.	LHUCADO3
D1446	,-,,,.			Park II OVER	theories 4.3
ONS	09/29/2007	8:12:18		JBENGUER	LNUCAD03
B1414	,,			********	Mr. och Do J
AIQ	09/29/2007	8:12:22		JEENGUER	LNUCADO3
VOL13 VOL16					War A deline of the
Misc	09/29/2007	8:13:64		JBZNGUER	LNUCAD03
E25,NO FIRE N		ICEL BALANCE (commen	d: M)		
RTQ	09/29/2007	8;23:53		RPALLESE	LHUCADO4
<b>£25</b>					
AIQ	09/29/2007	8:33:11		RPALLESE	LRUCADO4
E1470					
AIQ	09/29/2007	0:33:30		JLAWSON	LNUCADO1
<b>51482</b>					
FRPHAME	09/29/2007	8:35:54		JLAWSON	LHUCADO1
<none>&gt; BA</none>	TEY				
AIQ	09/29/2007	8:36:00		JLAWSON	LNUCADOI
<b>E25</b>					



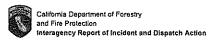
Incident Number: 07-CALMU 007408

Incident Name: SODA CARYON RD SODA\_C 44

Event Number: 07008385

#### **Detail Report-All Segments**

ato	09/29/2007	6:36:05	SIAWSON	LNUCADO1
E1472				
AIQ	09/29/2007	8:36:09	JLAWSON	LNUCAD01
B216				
YIG	09/29/2007	9:36:19	JLAWSON	LNUCADO1
B1414				
AIQ	09/29/2007	8;36:50	JLAWSON	LNUCADU1
D1446				
XAC	09/29/2007	0:36:50	JLANSON	LHUCADO1
CLOSE	09/29/2007	8:37:13	Jlawson	LNUCADOL
REC			JEENGUER	TMCMD03



Incident Location

Incident Number: 07-CAINU 007739

Incident Name: SODA CARTOR RD / CHIMPEY

Incident Status: CLS

Event Number: 67008745

Location: Lo Cross:	2108 SODA CANYON	RD / 1000 CHIM	NEY ROCK RD , SO	DA_CANYON Hi Cross		Partment:
City: Loc Com:	SODA_CANYO	County:	нара	Map Page	2: 409_66	
Latitude:	38.394766	<del>!!!!</del>	Agency:	CANPA	Dispate	ch Zone: 9
Longitude:	~122.299570		Jurisdiction.	CAMPA	Battal:	
Legal:	03 IO6K KO4M H		DFA Agency:	CALNU	Resp. 1	Area: Wis
UTN;	10 562038 4249853				Atom:	N19
LEGAL	03_T06N_I	104H <sup>T</sup> H		0		
porting Far	ty Information					
Caller Name	•				Caller Phone	:
Caller Loc:					Call Source:	9636
ncident Type	/Response Informat	ion				
Incident Ty	pe: FIRE, SMOR	CHECK		Response Plan:	FC56	
Dispatch Le	vel: M			Response Level:	1	
ncident Date	/Time Summary					
Incident Ca	ll Rec.: 10/09,	2007 10:03:52				
Incident Ke	ystroke: 10/09/	2007 10:03:52	:	Personnel ID		CAD Workstation
Incident En	try: 10/09/	2007 10:06:30	1	RYARIAS		LNUCAD02
Incident Di	spatch: 10/09,	2007 10:07:06	;	rfarias		LHUCADO2
Incident Cl		2007 10:46:15				
iro Informat	ilon					
Status:		Contained	1:		Controlled:	
ime Summary				Account to the state of the sta		
WAI	DSP	ENT	Сня	NAC NAC	CLS	
10:06.30	10:07.06	10:14.15	10:33.51	10:47.55	10:48.15	
Unit Status 1472			1	4		
DSF 10:07:06	ENR 10:14:10	ons 10:33:51	RTQ 10:40:22	RIQ 10:47:55		
07.13						
DSP 10:07:06	NIQ 10:14:12				,	
	10.127.12					
ncident Res	arke:					
0/09/2007	***************************************	ee's white col	ton of smake			RFARIAS
-, -,, 2001	и кра	AND A MUTTO COT	west OI SINGE			REMELAS



Incident Number: 07-CALNU 007739

Incident Name: SODE CANTON RD / CHIMNEY

Event Number: 07008745

#### Detail Report-All Segments

REC	10/09/2007 10:03:52	RFARIAS	LHUCADO2
LOCVER	10/09/2007 10:05:37	RFARIAS	THUCYD05
ENTRY	19/09/2007 10:06:30	RFARIAS	LNUCADO2
8000	10/09/2007 10:06:36		
Primary: VO	h13[Voh]#1, #25[#HG1]#2		
SUGDEF	10/09/2007 10:06:36		
PRIUNIT VOL13	10/09/2007 10:07:06	RFARTAS	LPUCAD02
DSF	10/09/2007 10:07:06	AFARTAS	LNUCADO2
	E1472 (ENG3) JURISDICTION NUMBER \$CANDADO2265	REALAS	IMOUNDO2
INCN	10/09/2007 10:07:06	RYARIAS	LNUCADO2
Jurisdictio	n Number \$CANPACO2265 Created		
INCN	10/09/2007 10:07:06	RFARIAS	LNUCADO2
Site Number	SCALHU007739 Created		
INCH	10/09/2007 10:07:06	RFARIAS	LNUCAD02
Fire Number	\$08E00946 Created		
FREGA	10/09/2007 10:07:06	RPARIAS	LNUCAD02
Command: NAP	PA CO FIRE: 2 Primary Tactical: NAPA CO TAC Alter	nate Tantical: (none)	
DSP	10/09/2007 10:07:06	RYARIAS	LNUCAD02
<none>&gt;</none>	SODA CANYON RD / CHIMNEY		
TRNS	10/09/2007 10:07:07	RFARIAS	LNUCAD02
G/CMD			
STATUSX	10/09/2007 10:12:09		
Unit VOL13	Status timer expired after 5 MIN		
STATUSX	10/09/2007 10:12:09		
Unit E1472	Status timer empired after 5 MIN		
ENR	10/09/2007 10:14:10	JLOVIE	LHUCADO1
E1472	•		
AIQ	10/09/2007 10:14:12	JLOVIE	LNUCADÓ1
VOL13			
ONS	10/09/2007 10:33:51	JLOVIE	LNUCAD01
E1472			
RTQ	10/09/2007 10:40:22	JLOVIE	LNUCAD01
E1472			
FRYHAME	10/09/2007 10:40:47	JLOVIE	LHUCADOI
<none>&gt;</none>	ENGELBERT		
AIQ	10/09/2007 10:47:55	Trovie	LNUCAD01
E1472			
AAC	10/09/2007 10:47:55	JLOVIE	LHUCADÓ1



Incident Number: 07-cathu 008883

Incident Name: CHIMNEY Event Number: 07010012

#### **Detail Report-All Segments**

Location: Lo Cross: City: Loc Com:	2000 SODA CANYON RD ,SODA_CANYO 1900 BLK SODA SPRINGS RD SODA_CANYO COUNTY: BACK OF CHIMMEX ROCK	napa	Hi Cross: Map Page:	Apartment: 1000 blk ceihnet Rock 409_67	RO
Latitude: Longitude: Legal: UTN:	38.389911 -122.285423 03_706N_R04H_M 10_562405_4249320	Agency: Jurisdiction: DPA Agency:	Campa Campa Calmu	Dispatch Zone: Battalion: Resp. Area: Atom:	9 1416 H19 H19
LEGAL	03 <u>_</u> 206H_R04H_H	0			
eporting Par	ty Information				
Caller Name Caller Loc: Incident Type				Caller Phone: Call Source: 911	
Incident Ty	pe: FIRE, WILDLAND	Res	sponse Plan:	FWL6	

Dispatch Level: M Response Level: 1

#### Incident Date/Time Summary

Incident Call Rec.: 11/23/2007 18:32:24 Incident Keystroke: 11/23/2007 18:32:25 Personnel ID CAD Workstation Incident Entry: 11/23/2007 18:34:14 JREAL. LNUCADO2 Incident Dispatch: 11/23/2007 18:36:52 JHEAL LNUCAD02 11/23/2007 20:39:41 Incident Closed:

#### Fire Information

Status:		Contained:			Controlled:	
Time Summary:						
WAI	DSP	ENR	ONS	RAC	CLS	
18:34.14	18:36.52	18:41.15	19:02,45	20:39.38	20:39.41	

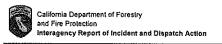


Incident Rumber: 07-CALMU 008883

Incident Name: CBIMMEI Event Number: 07010012

#### Detail Report-All Segments

DSP	(MATHEMATICAL MATHEMATICAL MATERIAL MAT					
DSP	Unit Status De	tails				
18:36:51	B1414					
18:36:51	052	1 2708	CNS I	ATO	\$	
DSP					l	
DSP		1			j	
10:36:52	D1442					
E1467  D5P						
DSP	18:36:52	18:37:38	19:08;25	19:08:25	19:49:22	20:17:34
18:36:52	E1467	**************************************			<b></b>	·
18:36:52					3	
E1470  DSP						
DSP		L			]	
18:36:51	E1470					
18:36:51	DSP	] ENR	ons	RTQ	AIG	ł
DSF ENR RTQ AIQ 18:36:51 18:42:12 19:53:55 20:18:02 EIS  ENR DSF ONS RTQ AIQ 18:45:26 18:45:26 19:02:45 19:49:22 20:36:34 E25  DSF ENR AOS RTQ AIQ 19:58:35 18:36:51 18:42:05 19:32:02 19:49:22 19:58:35   VOLI3  DSF AIQ 18:36:52 18:37:38   VOLL6  DSF AIQ 18:36:52 18:37:38   WT16  DSF AIQ 18:36:52 18:37:38	18:36:51	16:41:56	19:47:06	20:28:26		
DSF ENR RTQ AIQ 18:36:51 18:42:12 19:53:55 20:18:02  E16  ENR DSF ONS RTQ AIQ 18:45:26 18:45:26 19:02:45 19:49:22 20:36:34  E25  DSF ENR AOS RTQ AIQ 18:36:51 18:42:05 19:32:02 19:49:22 19:58:35  VOL13  DSF AIQ 18:36:52 18:37:38  VOL16  DSF AIQ 18:36:52 18:37:38  WT16  DSF AIQ 18:36:52 18:37:38	E1479	1		· · · · · · · · · · · · · · · · · · ·	1	
18:36:51	<del></del>					
E16  ENR DSF ST						
EHR 18:45:26 18:45:26 19:02:45 19:49:22 20:36:34  E25  DSF EHR AOS RTQ AIQ 19:36:51 18:42:05 19:32:02 19:49:22 19:58:35  VOLI3  DSF AIQ 18:36:51 18:37:38  VOLI6  DSF AIQ 18:36:52 18:37:38  WIL6  DSF AIQ 18:37:38  FIGURE AIQ 18:36:52 18:37:38	ì	10:42:12	19:53:55	20:18:02	]	
18:45:26 18:45:26 19:02:45 19:49:22 20:36:34   E25  DSF	£16				-	
18:45:26 18:45:26 19:02:45 19:49:22 20:36:34   E25  DSF	ENR	l par	ONS I	RTO	1 ATO	<b>,</b>
DSF						
DSF		L		<del></del>	l	j
18:36:51	R40				_	_
VOLI3  DSF AIQ 18:36:51 18:37:38  VOLI6  DSF RIQ 18:36:52 18:37:39  WYNTE DSF RIQ AIQ AIQ						
DSF AIQ 18:36:51 18:37:38 VOL16 DSF AIQ 18:36:52 18:37:39 VTL6 DSF SNR RTQ AIQ 1	18:36:51	18:42:05	19:32:02	19:49:22	19:58:35	
18:36:51   18:37:38   VOL16   DSF   RIQ	V0113					
18:36:51   18:37:38   VOL16   DSF   RIQ	DER	1 270	ı			
VOL16    DSF						
DSF AIQ 18:36:52 18:37:38   NTQ   NT		1	į			
18:36:52   18:37:38	VOL16					
DSP   EMR   RTQ   AIQ						
DSP EMR RTQ AIQ	18:36:52	18:37:38				
	WT16		,			
	***	1	1		,	
A A CONTRACTOR OF THE CONTRACT					1	
				20.00.47	j	



Incident Number: 07-CALMU 008883

Incident Hame: CHIMMEY
Event Number: 07010012

Incident Remar.	ks:		
11/23/2007 18:	:34:14	225~4865	JNEAL
11/23/2007 18:	:43:21	PER 81414 STAGE ALL SILVERADO TRAIL AT CHIMNEY ROCK	JNEAL
11/23/2007 18:	:43:53	1ST HAPA UNIT TO START UP SODA CANYON - E1470	JHEAL
11/23/2007 18:	:47:46	CHIMMEI IC OR	JHEAL
11/23/2007 18:	:48:45	B1414 AT CLOS DU BOIS SMOKE VISABLE CONTUNUE ALL TO STAGING UNTIL WE FIND ACCESS	jnerl
11/23/2007 18:	:49:44	COMMAND HAPA CO HAPA CO TAC	JNEAL
11/23/2007 18:	:54:56	DOES NOT APPEAR TO BE BUILDING - TRYING TO GAIN ACCESS " SEEMS SMALL COULD BE SMALL BRUSH FILE - NOT A STRUCTURE	Jneal,
11/23/2007 18:	:56:43	1479 AT STAGING	JNEAL
11/23/2007 18:	:57:00	E25 AT STAGING	JWEAL
11/23/2007 19:	:03:00	El6 AT STAGING	JNEAL
11/23/2007 19:	:08:21	E1467 AT STAGING	JNEAL
11/23/2007 19:	:11:20	E1470 STAGED	JNEAL
11/23/2007 19:	:11:57	IC - CURRENTLY BRING LED IN BY MRIGHBORING PROPERTY OWNER FOR POSSIBLE ACCESS	JNEAL
11/23/2007 19:	:15:30	CHIC ENROUTE FOR WI16	JNEAL
11/23/2007 19:	:29:25	DIFFICULTI MAKING ACCESS APPEARS TO BE BRUSH FILE - POSS ACCESS WILL BE OFF SODA CARYON	JNEAL
11/23/2007 19:	:38:11	D1442 AT STAGING	JNEAL
11/23/2007 19:	:38:20	WY 16 AT STAGING	JNEAL.
11/23/2007 19:	:48:53	AT SCENE 30 X 30 FT PILE OF BRUSH CONTAINED TO PILE CAN HANDLE MITH 1470 AND WILE AND 1 ADDIT TIPE 3 END OF LOWA VISTA DRIVE OFF SODA CANYON	JHEAL
11/23/2007 19:	:55:33	MADE CONTACT WITH RESPONSIBLE AND THEY HAVE GOOD CLEARANCE AND ARE TAKING RED WITH TRACTOR - E147C WILL DROP ONE LOAD ACANCELLING ALL OTHERS	JNEAL.



Incident Number: 07-CALHU 006883

Incident Name: CHIMMET Event Number: 07010012

#### Detail Report-All Segments

		t-All Segments	
REC	11/23/2007 18:32:24	JNEAL	LHUCADO2
POCAR	11/23/2007 18:32:33	Jneal	LNUCAD02
ENTRY	11/23/2007 18:34:14	JREAL	LHUCADOZ
suaa	11/23/2007 18:34:17		
	414, VOL13[VOL]#1, E1470.X[ENG3]#2, E25[ENG1]#	2, E1479[ENG3]#6, D1442[DOZ2]#6,	
VOLIE[VOL]#	i7, E1467.X[ERG3]#11 11/23/2007 18:34:17		
	11/25/2007 18:54:17 tth: A 1 A/A, Path: A 2 A/T, Path: A 1 HEL, Pat		
EXPIRE	11/23/2007 18:35:16	ER: O I CAW	
	ont expired after 1 MIN		
DSF	11/23/2007 19:36:50	WEAL	LNUCADO2
	SODA CANYON RD SODA C 49	unanu	шислоч
FREGA	11/23/2007 18:36:50	JNEAL	LHUCADO2
	PA CO FIRE: 2 Frimary Tactical: NAPA CO TAC Als		Dirocomore
PRIUNIT	12/23/2007 18:36:52	JNEAL	LNUCAD02
B1414		~	*******
INCH	11/23/2007 18:36:52	JREAL	LNUCADO2
	on Number \$CANPACO2624 Created		
INCH	11/23/2007 18:36:52	JNEAL	LNUCAD02
	SCALHU008883 Created		
INCH	11/23/2007 18:36:52	JNEAL	LNUCADO2
Pire Number	r SONE01052 Created		
DSP	11/23/2007 18:36:52	JWEAL	LHUCADO2
B1414 (BAT)	VOL13 (VOL) 21470 (ENG3) 225 (ENG1) 21479 [EN	893) D1442 (B022) VOL16 (VOL) 21467	(ENG3)
JURISDICTIO	ON NUMBER \$CANPAGG2624		
Tans	11/23/2007 18:36:54	JNEAL	LNUCADG2
G/CMD			
AIQ	11/23/2007 18:37:38	JHEAL.	LNUCADO2
VOL13 D1442			
ehr.	11/23/2007 18:41:15	JHEAL	LNUCAD02
B1414			
STATUSX	11/23/2007 18:41:55		
	Status timer expired after 5 MIN		
STATUSX	11/23/2007 18:41:53		
	Status timer expired efter 5 MTH		
XZUTATZ	11/23/2007 19:41:56		
	Status timer expired after 5 MIN		
ZITR	11/23/2007 18:41:56	JNEAL	LNUCADO2
E1470			
STATUSK	13/23/2007 18:41:56		
	tatus timor expired after 5 MIN		
ena Tot	11/23/2007 18:42:05	INEAL	LNUCAD02
E25 ENR	17/68/24/24 16/24/22	JNEAL	1357455AA
ENR E1479	11/23/2007 18:42:12	JNEAL	LNUCADO2
ENN ENN	11/21/2007 18:42:23	JNEAL	LNUCADO2
ENA E1467	**1 **1 **AB1 TO :#T: KY	O HEWA	TURCADAS
CHNG	11/23/2007 18:43:21	JNEAL	LNUCADO2
Remarks Ent		OREAL	TOTACATAN
CENG ED	11/23/2007 18:43:53	JNEAL	INUCADO2
Remarks En		SKEAL	TUNCKOOS
FREOX	11/23/2007 18:45:25	THEAL	LHUCAD02



Incident Number: 07-CALNU 008883

Incident Name: CHIMNEY
Event Number: 97010012

Detail Report-All Seg	Iments	
DE 11/23/2907 18:45;26	ONEAL	LHUCADÖ2
zie (znoi)		
CHMG 11/23/2007 18:47:46	JNEAL	LNUCADO2
Ramark: Entered;		
CHNG 11/23/2007 18:48:45	JNEAL	LNUCAD02
Remarks Entered;		
CHNG 11/23/2007 19:49:44	JNEAL	LNUCADO2
Romarks Entered;		
CIN 11/23/2007 18:49:57	JNEAL	LNUCADO2
SODA CANION RD SODA C 49> CHIMMEN		
CHNG 11/23/2007 18:54:56	JNEAL	LNUCAD02
Romarks Entered;	V.2	
CHNG 11/23/2007 18:56:43	JNEAL	LNUCADO2
Ammarks Entered;	UNDAL	LINUCADUZ
CENG 11/23/2607 18:57:00	JNEAL	LNUCAD02
	DESERT	ENUCADU2
Remarks Entered;		
ONS 11/23/2007 19:02:45	JBENGUER	LHUCAD03
216		
CHNG 11/23/2007 19:03:00	jneal	LHUCADO2
Remarks Entered;		
Cana 11/23/2007 19:08:21	JNEAL	LNUCADG2
Remarks Entered;		
FRAQA 11/23/2007 19:08:25	JHEA1,	LNUCADO2
Command: NAPA CO FIRE: 2 Primary Tactical: NAPA CO TAC Alternate T	actical: (none)	
DE 11/23/2007 19:08:25	JHEAL	TMACAD05
D1442 (D0Z2)		
2TATUSX 11/23/2007 19:11:19		······································
Unit B1414 Status timer expired after 10 MIN		
CBMG 11/23/2007 19:11:20	JRZAL	LHUCADO2
Remarks Entered;		
CHNG 11/23/2007 19:11:57	JNEAL	LNUCAD02
Remarks Entered;		
STATUSX 11/23/2007 19:12:01		
Unit E1470 Status timer expired after 30 MiN		
STATUSX 11/25/2007 19:12:07		
Unit E25 Statum timer expired after 30 MIN		
57ATUSX 11/23/2007 19:12:13	······································	
Unit E1479 Status timer expired after 30 MIN		
STATUSK 11/23/2007 19:12:25		
Unit E1467 Status timer expired after 30 MTH		
CHNG 11/23/2007 19:15:30	JNEAL	LNUCADÓ2
Remarks Entered;		
FREQA 11/23/2007 19:29:40	JUEAL	LHUCAD02
Command: HAPA CO FIRE: 2 Primary Tactical: HAPA CO TAC Alternate 1	(actical: (nene)	
DE 11/23/2007 19;28:41	JWEAL	LHUCADO2
WT16 (W/T1)		
CHNG 11/23/2007 19:29:25	JNEAL	LNUCAD02
Romarks Entered;		
AOS 11/23/2007 19:32:02	Jreal,	LNUCAD02
E25		
CHNG 11/23/2007 19:36:11	JNEXL	LNUCAD02
Remarks Entered;		
CMMG 11/23/2007 19:36:20	JYEAL	LNUCKD02
Remarks Entered;		
STATUSX 11/23/2007 19:38:25		
Unit D1442 Status timer expired after 30 MIN		
		····




Incident Number: 07-CALMU 008883 Incident Name: CHIMMEY

Event Number: 07010012

#### Detail Report-All Segments

ons	11/23/2007 19:47:06	JNEAL	LHUCADO2
R1470			
CRNG	11/23/2007 19:48:53	JNEAL	LNUCADO2
Remarks En			
rto	11/23/2007 19:49:22	JNEAL	LNUCADO2
01442			
RTQ	11/23/2007 19:49:22	JREAL	LNUCADO2
E1467			
RTQ	11/23/2007 19:49:22	Jneri,	LNUCADO2
825			
RTQ	11/23/2007 19:49:22	JEEAL	LHUCAD02
z16			
OMB	11/23/2007 19:49:31	Jneal.	LHUCADO2
81414			
RTQ	11/23/2007 19:53:55	JHERL	LHUCAD02
E1479			
RTQ	11/23/2007 19:53:55	JREAL	LHUCAD02
HT16			
CHNG	11/23/2007 19:55:33	JNEAL	LHUCADO2
Romarks En			
AIQ	11/23/2007 19:58:35	Jneal	LNUCAD02
E25			
AIQ	11/23/2007 20:00:47	jheal	LNUCAD02
WT16			
aïo	11/23/2007 20:08:15	JNEAL	LHUCAD02
B1414			
AIQ	11/23/2007 20:17:34	Jneal .	LHUCADO2
D1442			
AIQ	11/23/2007 20:18:02	Jneal	THACADOS
E1479			
ATO	11/23/2007 20:19:09	JUEAL	LNUCABO2
21467			
STATUSX	11/23/2007 20:19:25		
Unit E16 S	tatus timer expired after 30 MIN		
RTQ	11/23/2007 20:28:26	JNEAL	LHUCADO2
E1470			
AIQ	11/23/2007 20:36:34	JHEAL	LNUÇADÛ2
£16			•
FRPNAMZ	11/23/2007 20:39:36	JNEAL	LEUCADO2
<none>&gt;</none>			
AIQ	11/23/2007 20:39:38	JREAL	LNUCADO2
21470			
AAC	11/23/2007 20:39:36	JHEAL	LMUCAD02
		211404	TO CONTACT
CLOSE	11/23/2007 20:39:41	JHERE	LNUCADO2
~ ~~ ~ ~	,,, 40.35.74	44444	PUACATAS



Incident Number: 07-CALNU 009006 Incident Name: SODA IC MAPA CO TAC

Event Number: 07010149

	stion					cident Statu	s: ¢Ls
Location:	2439 SODA CANYON	RD ,SODA_CANTO	N		Ą	artment:	
Lo Cross:	1000 BLK CHIMNEY	ROCK RD		Hi Cross:	OLD TOSS V	ALLEY RD	
City:	SODA_CANYO	County:	napa	Map Page:	409_F4		
Loc Com:							
Latitude:	38.411353		Agency:	CANPA	Dispata	h Zone: 9	
Longitude:	-122.295533		Jurisdiction:	САНРА	Battal.		16
Legal:	34 T07N R04W M		DPA Agency:	CALNU	Resp.	trea: W1	<b>&gt;</b>
UTM:	10 561504 425169	2			Atom:	N1	•
LEGAL	34_T0734_	RO4W_M		0			
porting Pa	rty Information						
Caller Name					Caller Phone		
Caller Loc:					Call Source:	911	
cident Type	e/Response Informa	tion					
Incident Ty	pe: FIRE, SHOR	F CRECK	P	sponse Flan:	FCS6		***************************************
Dispatch Le		- CHACK		esponse Level;	1		
	o/fine Summary			sponse herer.			
Incident Ca		/2007 10:24:48					
Incident Ke		/2007 10:24:49		Personnel ID		CAD Workstat	100
Incident Er		/2007 10:46:30		RPALLESE		LNUCADO4	2011
Incident Di	•	/2007 10:46:42		JBEHGUER		1.RUCADO3	
Incident Cl		/2007 11:55:50		*		шосирор	
iro Informa	tion					·	***************************************
Status:		Contained	:		Controlled:		
,	·:				***************************************		
ime Summary							1
ime Summary WAI	DSP	ENR	AAC	DZP	ZHR	240	
ime Summary WAI 10:46.30	DSP 10:46.42	ENR 10:49,17	AAC 10:49.26	DEP 10:49.31	ZNR 10:49.31	ONS 11:29,42	
WAI	1	1					
WAI 10:46.30	10:46.42	1					
WAI 10:46.30 AAC 11:55.38 Juit Status	10:46.42 CLS 11:55.50	1					
WAI 10:46.30 AAC 11:55.38 Juit Status	10:46.42 CLS 11:55.50	1					
WAI 10:46.30 AAC 11:55.38 Juit Status	10:46.42 CLS 11:55.50	1					
HAI 10:46.30 AAC 11:55.38 Dail Status 1470	10:45.42 CLS 11:55.50	10:49,17	10:49.26	10:49.31			
PAI 10:46.30 AAC 11:55.38 Unit Status 1470 DSP 10:49:31	10:46.42 CLS 11:55.50 Decails	10:49,17	10:49.26	10:49.31			
PAI 10:46.30 AAC 11:55.38 Unit Status 1470 DSP 10:49:31	10:46.42 CLS 11:55.50 Decails	10:49,17	10:49.26	10:49.31			
WAX 10:46.30 AAC 11:55.38 Unit Status 1470 DSP 10:49:31	10:46.42 CLS 11:55.30 Decails EMR 10:49:31	10:49,17	10:49.26	10:49.31			



Incident Number: 07-CALNU 009006 Incident Name: SODA IC WARA CO TAC

Event Number: 07010149

#### Detail Report-All Segments

REC 11/29/2007 10:24:48	RVALLESE	LNUCAD04
LOCVER 11/29/2007 10:45:52	APALLESE	LNUCAD04
EPTRY 11/29/2007 10:46:30	RYALLESE	LNUCAD04
SUGO 11/29/2007 10:46:34		
Primery: Vol13[Vol]#1, 225[ENG1]#2		
SUGDEF 11/29/2007 10:46:34		
PRIUNIT 11/29/2007 10:46:42	RPALLESE	LNUCADO4
DSP 11/29/2007 10:46:42	RPALLESE	LNUCADO 4
225 (ENG1) JURISDICTION NUMBER \$CANPACG2665		
INCN 11/29/2007 10:46:42 Turisdiction Number \$CANFA002665 Created	rpallese	LHUCADO4
INCH 11/29/2007 10:46:42	RPALLESE	LHUCADO4
51to Number \$CALHU009006 Created		
DSP 11/29/2007 10:46:42 <none>&gt; SODA CANTON RD SODA C 50</none>	RPALLESE	LHUCADD4
FREQA 11/29/2007 10:46:42	RPALLESE	LHUCADO4
Command: NAPA CO FIRE: 2 Primary Tautical; NAPA CO TAC Alternate Ta	stical: (none)	
INCN 11/29/2007 10:46:42	RPALLESE	LNUCADO4
Fire Number \$0HE01070 Created		
TRHS 11/29/2007 10:46:43	ppallese	LNUCADO4
G/CMD		
CIN 11/29/2007 10:48:08	APALLESE	LNUCAD04
SODA CANTON RD SODA_C 50 ~-> SODA TC NAPA CO TAC		
ENR 11/29/2007 10:49:17	JBENGUER	LNUCADO3
E25 NAC 11/29/2007 10:49:26	JEENGUER	LHUCADGS
11/29/2007 10:49:20	JEERGUEK	LUCADUS
AIQ 11/29/2007 10:49:26	JBENGUER	LNUCADO3
ž25		
FREQA 11/29/2007 10:49:31	JBENGUER	LNUCADO3
Command:NAPA CO FIRE: 2 Primary Tactical:NAPA CO TAC Alternate Ta		
0E 11/29/2007 10:49:31	Jeenguer	LNUCAD03
E1470 (EMG3)		
STATUSK 11/29/2007 11:19:31		
Unit E1470 Status timer expired after 30 MIN ONE 11/29/2007 11:29:42	RPALLESE	LNUCADO4
E1470	AFRIDADA	шкославоч
RTQ 11/29/2007 11:29:45	RPALLESE	LNUCADO4
£1470		Million and a st
MISC 11/29/2007 21:30:03	RPALLESE	LHUCADS 4
CONFIRMED LEGAL BURN PILE (command: M)		
AIQ 11/29/2007 11:55:38	esmith .	LNUCADOL
<b>Z147</b> 0		
ARC 11/29/2001 11:55:38	PENTER	LNUCADO1
FRPNAME 11/29/2007 11:55:49	ESHITA	LNUCAD01
<none>&gt; FLETCHER</none>		
CLOSE 11/29/2007 11:55:50	Kemith	LNUCADO1



WAI

21:34.41

DSP

11:31.07

DSP

21:35.38

ENR

11:34.31

21:37,57

11:54.21

Incident Number: 08-CALMU 001717

Incident Name: SODA 3 Event Number: 08002148

#### Detail Report-All Segments

ncident Loca									
Location: Lo Crosa: City: Loc Com:	2001 SODA C 1900 ELR SO SODA_CANYO	DA SPRINGS		нара	Hi Cross Map Page		Apartment LK CHIMMEX Ro		
Latitude: Longitude:	38.389946 -122.285473			Agency: Jurisdiction	CANPA : CANPA		ispatch Zone:	9 1416	
Legal: UTM:	03_T06H_R04	_		DPA Agency:	CALNU		esp. Area:	1119 1119	
LEGAL	03_	TOEN ROSH	м		ê		<del></del>		
eporting Par Caller Name Caller Loc:						Caller F			
Caller Name Caller Loc: ncident Type, Incident Typ	:: n/Response In pe: FIRE				Response Flan:	Call Sou			
Caller Name Caller Loc: ncident Type Incident Typ Dispatch Le	e: */Response In !pe: FIRE !ve1: B	formation , RESIDENT	TAL		Response Flan: Response Level:	Cell Sou			
Caller Name Caller Loc: neident Type Incident Typ Dispatch Let neident Data Incident Ca- Incident Key Incident Encident Encident Encident	A/Response In part of the second of the seco	Exident:  X 03/10/2008 03/10/2008 03/10/2008	21:32:40 3 21:32:44 3 21:34:41		Response Level:  Personnel ID JMEAL	Call Sou	CAD Way	kstation	
Caller Name Caller Loc: ncident Type Incident Typ Dispatch Let ncident Data Incident Cal	t/Response In  t/Response In  t/Pe: FIRE,  t/Ine Summan  till Rec.:  titry:  spatch:  tosed:	X 03/10/2008 03/10/2008 03/10/2008 03/10/2008	1 21:32:40 3 21:32:44		Response Level:	Call Sou	CAD Way		

21:52.58

AAC

12:29.16

AAC

16:10.47

CLS

12:29.36

CLS

16:19.03

WAI

11:30.31



Incident Number: 08-CALMU 001717

Incident Name: 800% 3

Event Number: 08002148

#### Detail Report-All Segments

Unit Status De	otails					
B1414	***************************************					
DSF 21:35:37	ENR 21:39:10	ONS 21:52:58	AIQ 2:45:13			
81416	4	·	<u> </u>	,		
DSP	ONS	ATQ	ł			
22:34:34	22:34:34	0:44:22				
DEL3			•			
DSF 8:25:58	ENR 9:04:47	RTQ 9:33:57	AIQ 9:46:00			
£12				,		
DSP	ENP.	ON3	RTQ	NIO.		
21:35:38	21:37:57	22:00:28	2:18:20	2:34:00	J	
E1472						
DSP 21:35:37	21:39:17	02:05:48	RTQ 15:54:05	ATQ 16:10:47		
R15		•		<del>*************************************</del>	<del>.f</del>	
DSP 21:40:17	RNER	ON5	AIQ			
	21:40:17	22:00:41	1:42:05	]		
E213						
DSP 22:00:36	BNR 22:00:36	ONS 22:02:13	RTQ 1:32:53	AIQ 1:42:54		
E216					-	
ENR 21;52;53	DSP 21:52:53	ATQ 22:00:29	***************************************			
E25			•			
Dsp 21:35:38	ENR 21:39:17	ONS 21:56:47	RTQ 3:05:15	AIQ 3:15:48	ENR 8:15:05	DSP 6:15:05
ONS 9:46:36	RTQ 9:45:57	AIQ 10:41:30	95P 11:31:07	ENTR 11:34:31	ONS 11:54:21	RTQ 11:54:24
AIQ 12:29:16			**************************************		· · · · · · · · · · · · · · · · · · ·	<del></del>
t3	<b></b>					
ENR 21:50:59	959 21:50:59	0HS 22:02:07	ATQ 23:32:19			
E513	1	·	I.	;		
959 22;21:35	ENR 22:37:27	ONS 22:49:04	RTQ 0:11:49	AIQ G:55:27	1	
0E8252		1	<u> </u>	1	J.	
ENR 21:51:10	DSP 21:51:10	ONS 21:57:20	RTQ 0:15:58	AIQ G:22:41		
Þ1422		1	<u> </u>	1	J	
DSP	QIA	1				
21:35:36	21:37:05	]				
RES15		-				
ENA 21:47:27	DSP 21:47:27	OHS 22:02:35	RTQ 1:17:23	AIQ 1:46:59		



Incident Number: 08-CALNU 001717 Incident Hame: SODA 3

Event Number: 08002148

TRK12							
ENR 21:38:19	DSP 21:38:19	ONS 22:00:28	RTQ 1:33;21	AYQ 2:34:00	The state of the s		
TP011438				L	,		
D5P 21:48;29	ENR 22:00:51	ONS 22:22:44	AIQ 23:11:36	ON5 23:12:12	DSP 23:12:12	AZQ 1:33:29	
VC15	h	<u> </u>	<u> </u>		<u> </u>		
OHS 22:04;22	DSP 22:04:22	RTQ 0:12:32	A10 0:22:32				
VC16	······	·	L	ł			
EHR 21:53:27	DSP 21:53;27	ons 22:64:52	RTQ 0:12:32	ATQ 0:22;36			
VOL13	***********			L	į		
DSP 21:35:38	AIQ 21:38:29						
VOL15		,					
DSF 21:35:38	ATQ 21:38:29						
HT15	£	,					
DSP 21:41:34	ENR 21:55:38	ONS 21:59:50	RTQ 0:06:05	AIQ 0:22:32			
H716	&	····	I	L.,,,,,,,,	,		
DSF 21:35:38	2NR 22:52:34	่	RTQ 1:21:12	AIQ 1:31:42			
	<del>'</del>				Į.		
Incident Remar) 03/10/2008 21:		CODE #9899					



Incident Number: 08-CALNU 001717
Incident Name: SODA 3
Event Number: 08002148

#### **Detail Report-All Segments**

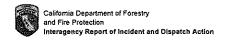
REC	حرب وينسور البران والمناوية والمناوية			
REC	03/10/2008	21;32:40	JHEAL .	LNUCAD02
LOCVER	03/10/2008	21:34:30	JNEAL	LNUCADO2
ENTRI	03/10/2008	21:34:41	JNEAT.	LNUCADO2
300G	03/10/2009	21:34:44		
P1422 (PRV)	#11		Voll3[Vol]#3, E12[ENG1]#4, Voll5[Vol]	#6,
SUGDEF	63/10/2008 ath: G 1 NCFM,			
DSP	03/10/2008		JNEAL	LNUCAD02
<none>&gt;</none>	51LVERADO TRL 03/10/2008	<u>-</u>	JRZAL	
_		Primary Tectical:NAPA CO TAC Alt		INUCADO2
PRIMIT	03/10/2008		JNEAL	LHUCADO2
81414				
DSP	63/10/2008	21:35:38	JPEAL	LNUCADO2
			oL) E12 (ENG1) VOL15 (VOL) P1422 (PRV)	
	ON NUMBER SCAN			
INCH	03/10/2008	21:35:38	JNEAL	LNUCAD02
Jurisdicti	on Number \$CAN	PA000549 Created		
INCH	03/10/2008	21:35:38	JNEAL	LNUCADO2
Fire Numbe	r \$0NE00115 Cr	an tod		
INCH	03/10/2008	21:35:38	JHEAL	TMACVD05
Site Numbe	x \$CALNUCO1717	Created		
TRNS	03/10/2008	21:35:41	JNEAL	LNUCAD02
ദ/വഴാ				
AIQ P1422	03/10/2008	21:37:05	jgahagan	LNUCADO3
ENR	03/10/2008	21:37:57	JHEAL	LNUCAD02
<b>2</b> 12				
FREQR	03/10/2008		Jneal	TMACVD03
Command: NA		Primary Tactical:NAPA CO TAC Alt	ernate Tactical: (none)	
DZ TRK12 (TRK	03/10/2008 2)	21:38:19	JNEAL.	LHUCAD02
AIQ	03/10/2008	21:38:29	JNZRL,	LNUCADO2
VOL13 VOL1	5			
ENR	03/10/2008	21:39:10	JNEAL	LNUCAD02
B1414				
enr	03/10/2006	21:39:17	JHEAL	LNUCADO2
21472				
z.nr	03/10/2008	21:39:17	JNEAL,	LNUCAD02
<b>25</b>				
DE	03/10/2008	21:45:17	JGAHAGAN	LHUCADO)
E15 (ENG1)				
PREQA	03/10/2008	21:40;17	JOABAGAN	LNUCADO3
Command: NA	PA CO FIRE:2	Primary Tactical: NAPA CO TAC Al	ternate Tactical: (none)	
MISC	03/10/2008	21:40:31	JNEAL.	LNUCAD02
per rp ful	ly involved at	ructure (command: M)		
STATUSX	03/10/2008	21;40:38	·····	
Voit WT16	Status timer e	spired after 5 MIN		
MISC	03/10/2008	21:40:44	JNEAL	LNUCADO2
sh 16 onro	uta for wt 16	(command: M)		
MISC :	03/10/2008	21:41:05	JNEAL	LHUCAD02
81414,stax	t 2nd wt (comm	and: H)		



Incident Number: 08-CALNU 001717

Incident Name: SODA 3 Event Number: 08002148

MISC 03/10/2008 21:41:17	JNEAL	LNUCADŮŽ
vol15 wt tones (command: M)	VNSAU	TWINCHINGS
FREQA 03/10/2008 21:41:34	Johragan	LNUCADO3
Command: HAPA CO FIRE: 2 Primary Tactical: HAPA CO TAC Alte-		211007200
DSP 03/10/2008 21:41:34	JGARAGAN	LNUCADO3
WT15 (W/T1)		
MISC 03/10/2008 21:41:43	JGRHAGAN	LNUCADO3
B1414,START2ND WT (copmand: M)		
HISC 03/10/2008 21:41:53	JHEAL	LNUCADO2
timer started at confirmation of structure (command: M)		· ·
HISC 03/10/2008 21:42:10	JHERL	LNUCAD02
ch10 enroute for wt16 (command: M)		
MISC 03/10/2008 21:46:14	JHEAL	LMUCADO2
JIM BOIT STARTING FOR PREVENTION (command: M)		
CHNG 03/10/2008 21:46:21	JGRHAGAH	LNUCADO3
Location: 5350 SILVERADO TRL , SODA CANYON> 2001 SODA C.	ANION RD , SODA CANTON (Atom: W18 ==	>
N19;Resparea: N18 ==> N19;		
STATURN 03/10/2008 21:46:38		
Unit WT15 Status timer expired after 5 MIH		
MISC 03/10/2008 21:46:47	JNEAL	ZHUCAD02
Bl414, start 2 additional engines (command: H)		
FREQA 03/10/2008 21:47:26	Jneal.	LNUCADO2
Command: NAPA CO FIRE: 2 Primary Tactical: HAPA CO TAC Alte	rnate factical: (none)	
DE 03/10/2008 21:47:27	JNEAL	LHUCAD02
RESIS (RES)		
MISC 03/10/2008 21:47:30	jgahagan	LIFUCADO3
B1414, START 2 MORE ENGINES / 2 ENGS STARTED FROM HAPA CITY	(command: H)	
MISC 03/10/2008 21:47:47	JNEAL	LHUCAD02
h30 advises off chimney rock (command: H)		
FREQA 03/10/2008 21:46;28	Joanagan -	LNUCADO3
Command: NAPA CO FIRE: 2 Primary Tactical: NAPA CO TAC Alte	rnate Tactical; (none)	
DSF 03/10/2008 21:48:29	jgahagan	LNUCAD03
TRN1438 (TRN)		
CHNG 03/10/2008 21:50:33	<b>ЈО</b> ЛНАОАН	LNUCADO3
Remarks Entered;		
DE 03/10/2008 21:50:59	jgabagan	LNUCADO3
E3 (ENG1)		
FREQA 03/10/2008 21:50:59	JGAHAGAN	LHUCADO3
Command: NAPA CO FIRE: 2 Frimary Tactical: NAPA CO TAC Alte	rnate Tactical: (none)	
MISC 03/10/2008 21:51:08	JHEAL	LNUCAD02
B1414, conf property 2001 soda canyon (command: M)		
FREQA 03/10/2008 21:51:09	Jgahagan	LNUCADO3
Command: NAPA CO FIRE: 2 Primary Tactical: NAPA CO TAC Alte	rnate Tectical: (none)	
Dž 03/10/2008 21:51:10	JGAHAGAH	LHUCADO3
OES252 (ENGL)		
MISC 03/10/2008 21:52:16	JPEAL	LNUCAD02
B1414, making access w property owner marked road with fuse	(command: M)	
EMR 03/10/2008 21:52:34	JWEAL	LHUCAD02
WIIG		
FREQA 03/10/2008 21:52:53	JNEAL	LHUCADO2
Command: NAPA CO FIRE: 2 Primary Tactical: NAPA CO TAC Alte	rnate Tactical: (none)	
DE 03/10/2008 21:52:53	JHEAL	1NUCAD02
E216 (ER03)		
FRINAME 03/10/2008 21:52:58	JNEAL	LNUCADO2
<none>&gt; BIERMANH, BARRY</none>		

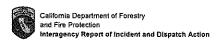


Incident Number: 08-CALNU 001717

Incident Name: SODA 3 Event Number: 08002148

#### Detail Report-All Segments

ONS 03/10/2008 21:52:58 81414	JNEAL	LNUCADO2
MISC 03/10/2008 21:53:14	JNEAL	LNUCAD02
B1414, fully inv sinle story residential (command: M)		
CIN 03/10/2008 21:53:14	JGARAGAN	LNUCAD03
SILVERADO TRL. 50Da_CA 64> 50DA 3		
FREQR 03/10/2008 21:53:27	JGAHAGAN	LNUCAD03
Command: NAPA CO FIRE: 2 Frimary Tactical: NAPA CO TAC Alternate Tactical: (n	one)	
DE 03/10/2008 21:53:27	JOAHAGAN	LNUCADO3
VC16 [CHF]		
STATUSX 03/10/2008 21:53:32		
Unit TRN1438 Status timer expired after 5 MIN		
MISC 03/10/2008 21:55:24	jneal	LNUCAD02
20 min time check (command: M)		
ENR 03/10/2008 21:35:38	jneal.	LHUCADÓ2
WT15		
MISC 03/10/2008 21:55:44	JGAHAGAN	LNUCAD03
20 MIN TIMER (command: M)		
ONS 03/10/2008 21:56:47	jgahagan	LNUCAD03
225		
ONS 03/10/2008 21:57:20	Jerragan	LNUCADO3
OE3252		
MISC 03/10/2008 21:58:46	Jneal	INUCADO2
B1414,powerlines down (command: M)		
MISC 03/10/2008 21:59:46	jneal	LNUCAD02
pge requested (command: M)		
CNS 03/10/2008 21:59:50	JGAHAGAN	LNUCADO 3
HT15		
ONS 03/10/2008 22:00:28	JHEAL	LNUCAD02
E12 ONS 03/10/2008 22:00:28		
ONS 03/10/2008 22:00:28	Jneal	LNUCADO2
Ato 03/10/2008 22:00:29	JGAHAGAN	LNUCAD63
8216	JUMPARIAN	PROCESSA
FRECA 03/10/2008 22:00:36	JGAHAGAN	LHUCADO3
Command: NAPA CO FIRE: 2 Frimary Tactical: NAPA CO TAC Alternate Tactical: (n		2HVCADU3
DE 03/10/2008 22:00:36	JGAHRGAN	LNUCADO3
1213 (ING3)		DIVENDUS
ONS 03/10/2008 22:00:41	JNEAL	LNUCADO2
#15		A1
MISC 03/10/2008 22:00:47	JGANAGAN	LHUCAD03
ALL UNITS ACK LINES DOWN (command: H)		
ENR 03/10/2008 22:00:51	JGAHAGAN	LNUCADÓ3
TRM1438		
MISC 03/10/2008 22:00:51	jneal	LNUCADQ2
all incomming units ack powerlines down (command: M)		
ONS 03/10/2008 22:02:07	JNEAL	LNUCADO2
ž3		
ONS 03/10/2008 22:02:13	JERADLEY.	LNUCADO1
Z213		
ons 03/10/2008 22:02:35	JHEAL	LHUCADO2
RES15		
FREQR 03/10/2009 22:04:22	JGAHAGAH	LHUCAD03
Command: NAPA CO FIRE: 2 Primary Tactical: NAPA CO TAC Alternate Tactical: (	ione)	
DOS 03/10/2008 22:04:22	JGRHAGAN	LNUCADO3
VC15 (CHF)		



Incident Number: 08-CALBU 001717

Incident Name: SODA 3 Event Number: 08002148

OHS 03/10/20 VC16	008 22:04:52	JNEAL	LHUCAD62
ONS 03/10/2	008 22:05:03	JOARAGAN	LHUCADO3
HT16			
ONS 03/10/2	009 22:05:48	JGARAGAN	LNUCADO3
E1472			
MISC 93/10/2	008 22:06:04	JHEAL.	LNUCADO2
B1414,fire also invol	ving chicken coop (command: M)		
MISC 03/10/2	008 22:13:44	Jabagan	THACTED 3
B1414,ALL CLEAR (comm			
MISC 03/10/2	008 22:16:29	JGAHAGAN	LNUCAD03
2ND 20 MINUTE TIMER (	•		
	008 22:17:25	JBRADLEY	LNUCAD01
30 min eta for pge (c			
MISC 03/10/2	008 22:21:15	jeraoley	LNUCADOL
B1414,STILL ACTIVE FI	RE (command: H)		
FREQA 03/10/2	008 22:21:34	MADAHADL	LNUCADO3
	2 Primary Tactical: NAPA CO TAC Al	ternate Tactical: (none)	
	008 22:21:35	<i>J</i> GAHAGAN	LHUCADO3
ES13 (BBU)			
ONS 03/10/2	008 22:22:44	JBRRDLEY	LNUCADO1
TRN1438			
	00B 22:26:38		
	r expired after 5 MIN		
FREQA 03/10/2	008 22:34:34	jgaergan	LNUCAD03
Command; NAPA CO FIRE;	2 Primary Tactical: HAPA CO TAC Al	ternate Tactical: (none)	
DOS 03/10/2	008 22:34:34	Joanagan	LNUCAD03
B1416 (BAT)			
ENR 03/10/2	008 22:37:27	JGAHAGAN	LHUCADO3
ES13			
MISC 03/10/2	009 22:38:39	JOAHAGAN	LNUCAD03
3RD 20 MIN TIMER (com	mand: M)		
MISC 03/10/2	008 22:38:45	Kadahadi	LMCAD03
B1414,REQ REHAB (comm	and: M)		
OHS 03/10/2	008 22:49:04	jgahagan	LNUCADO3
Z213			
MIEC 03/10/2	008 23:00:23	JOAHAGAN	LNUCADO3
4TH 20 MIN TIMER / ST	OF TIMER PER B1414 (command: M)		
PIRESTAT 03/10/2	008 23:01:09	Jgahagah	LNUCADO3
Fire status set to CO	HT		
A1Q 03/10/2	008 23:11:36	JERADLEY	LNUCADO2
TW11438			
FREQA 03/10/2	008 23:12:11	jbradlei	LNUCAD02
Command: HAPA CO FIRE:	2 Primary Tactical: NAPA CO TAC Al	iternate Tactical: (none)	
	008 23:12:12	JERADLKY	LHUCADO2
TRN1438 (TRN)			
	008 23:32:19	JERADLE Y	Latucado2
23			
RTQ 03/11/2	008 0:06:05	JERADLEY	LNUCAD02
WT15		<del></del>	
RTQ 03/11/2	008 0:11:49	JBRADLET	LNUCADO2
Z513			
RTQ 03/11/2	008 0:12:32	JBRADLEI	LMUCADO2
VC15			
	008 0:12:32	JBRADLEY	LNUCADO2



Incident Number: 08-CALMU 001717
Incident Name: SODA 3
Event Number: 08002148

#### Detail Report-All Segments

RTO	03/11/2008	W.156.50	JBRADLEY	
053252	03/11/2008	0:13:56	JBRADLEY	LNUCADÓ2
ATO	03/11/2008	0:22:32	JBRADLEY	
VCIS WT15	03/11/2006	V:22;32	PREMOTEX	LNUCADO2
AIQ AIG	53/11/2008	0:22:36	JBRADLEY	
VC16	03/11/2006	V:22:38	JERROLET	LHUCAD02
ATO	4 - 7 - 7 - 7 - 7 - 7 - 7 - 7 - 7 - 7 -	0;22:43		
	03/11/2008	0:22:41	JBRADLEY	LRUCADO2
OE5252				
X2UTATE	03/11/2008			
		pired after 30 MIN		
ATO	03/11/2008	0:44:22	JBRADLEY	LHUCADÓ2
B1416				
RIQ	03/11/2008	0:55:27	JBRADLE T	LHUCADO2
ES13				
RTQ	03/11/2009	1:17:23	JBRADLEY	LHUCADÓ2
RE315				
RTQ	03/11/2008	1:21:12	jbradlet	LNUCADO2
HT16				
AIQ	03/11/2008	1:31:42	JBRADLEY	LNUCADO2
WI16				
RTQ	03/11/2008	1:32:53	jeradley	LNUCAD02
2213				
RTQ	03/11/2008	1:33:21	JBRADLEY	LNUCADO2
78K12				
AIQ	03/11/2008	1:33;29	JERADLET	LNUCADO2
TRN1436				
AIQ	03/11/2008	1:42:05	Jeradley	LNUCAD02
E15				
AIQ	03/11/2008	1:42:54	Jeradley	LNUCADO2
Z213				
AIQ	03/11/2009	1:45:13	Jeradley	LNUCAD02
B1414				
PRIUNIT	03/11/2008	1:45:17	Jeradley	TWACTOOS.
¥25				
AIO	03/11/2008	1:46:59	jeradley	LHUCADD2
RES15				
STATUSX	03/11/2008			
		Mpired after 30 MIN		
ATG	03/11/2008	2:18:20	JBRADLEY	TMUCADES
R12				
AZQ	03/11/2008	2:34:00	jeradley	LNUCADO2
E12 TRE12				
RTO	03/11/2008	3:05:15	JERADLEY	LHUCAD02
E25				
AIG	03/11/2008	3:15:49	jeradley	LNUCAD02
E25				
PRIUNIT	03/11/2008	3:45:18	JBRADLEY	LNUCAD02
E1472				
PRPHAME	03/11/2008	4:15:18	JERADLEY	LNUCAD02
BIERMANN, B	ARRY> PRIVE	**		
MISC	03/11/2008	8:07:17	jaradley	TMACWD05
HAPA CITY B	AS 2 INVESTIGA	TORS TO AESIST, 30-45 MIN ETA (command: M)		,
FREÇA	03/11/2009		JGAHAGAN	LMUCADOX
		rimary Tactical: HAPA CO TAC Alternate Tactical:	(none)	
DE	03/11/2008	8:15:05	jgahagan	LHUCAD03
£25 (ENG1)				



Incident Number: 08-CALHU 001717 Incident Numbe: 30DA 3 Event Number: 08002148


03/11/2008	8:25:58	JARRADI	LNUCADO3
	7/87:77	NAMERONA	Theorem 6.3
03/11/2008	8:23:50	<b>Јаннав</b> у	LHUCADO3
			Mine death of 3
			······
		дохнасач	LNUCAD 03
		v animova.	THE CALL OF
01/11/2004	9:04:67	70282730	LNUCAD01
		* 611(110)2	DIOCADGS
03/11/2008	9:33:87	DDA1.t.ece	LNUCADO 4
		AL PLANTE	DITOCADO
03/11/2008	9:45:57	763 82 65 7	LNUCADO3
		o orthograph	DUGONDOS
03/11/2008	9:46:00	703 83 03 9	LNUCAD03
		v Grinners.	IMOCADO 3
03/11/2008	10:05:13	DD277PCP	LNUCADO4
		VI UNIVITA	THOUSAND A
		THE DEADO	LNUCADO1
03, 12, 1000	20.42.37	TREACADO	PROCEEDIT
03/11/2008	14-48-05	12-2	LNUCADO2
, **, **	20104.03	Janu	LNGCADO2
03/11/2008	16:10:47		LNUCADO2
V2, 11, 1000	*******	ONEAD	ENGCADU2
03/11/2008	16:10:47	74097	LHUCAD02
12, 22, 2000	23,27,1	OBERD	1340CMD02
03/11/2008	16:19:03	.Th/# 5.T.	LNUCAD02
,,		2020	DIIOCADO2
03/15/2008	11:30:31	RPALLESE	LHUCAD03
03/15/2008	11:30:34		
h: G 1 PRV, !	Path: G 1 NCFM, Path: G 1 TRN		
03/15/2008	11:30:34		
		[W/#1]#2, E12 ENG1 #3, VOL16 VOI	.5#7
			THACADO?
CO FIRE:2	Primary Tactical: HAPA CO TAG Alternat		
		RPALLESE	LNUCAD03
03/15/2008	11:31:07	RPALLESE	LHUCADO3
03/15/2008	11:32:35	RPALLESE	LNUCADO3
OKE IN THE ST	ME LOCATION AS LAST WEEKS SF (command		
		RPALLESE	LNUCADO3
03/15/2009	11:54:21	RPALLESS	LHUCADO3
**************************************	11:54:24	RPALLESE	LHUCADO3
43/13/2006			
43/13/2008			
03/15/2008	11:84:32	MBELMI	THUCKDO4
		MSELMI	THUCAD64
	O3/11/2008  CO PIRE:2 p	03/11/2008 8:25:58  03/11/2008 8:25:58  CO PERE:2 Primary Tactical:NAPA CO TAC Alternat 03/11/2008 8:31:01  atus timer expired after 5 MIN 03/11/2008 8:45:07  tus timer expired after 30 MIN 03/11/2008 8:46:36  03/11/2008 9:33:57  03/11/2008 9:33:57  03/11/2008 9:45:57  03/11/2008 9:45:57  03/11/2008 10:05:13  EST DAMACH \$400,000. (command: M) 03/11/2008 10:05:13  tus timer expired after 30 MIN 03/11/2008 10:41:30  03/11/2008 10:41:30  03/11/2008 10:41:30  03/11/2008 10:41:30  03/11/2008 10:30:47  03/11/2008 10:30:34  b: 0 1 FRV, Fath: 0 1 NCTM, Fath: 0 1 TRM 03/15/2008 11:30:34  07. VOL13(VOL)#1, E4472(ENG3)#2, E25[ENG1]#2, WT16 03/15/2008 11:31:07  03/15/2008 11:31:07  03/15/2008 11:31:07  03/15/2008 11:31:07	O3/11/2008 8:35:50  CO FIRE:2 Primary Tactical:MAPA CO TAC Alternate Tactical:(none)  O3/11/2008 8:35:01  atus timer expired after 5 MIH  O3/11/2008 8:45:07  tus timer expired after 30 MIH  O3/11/2008 8:46:36  O3/11/2008 9:33:57  O3/11/2008 9:35:57  O3/11/2008 9:345:27  O3/11/2008 9:45:27  O3/11/2008 9:46:00  JGAHAGAN  O3/11/2008 9:46:00  JGAHAGAN  O3/11/2008 9:46:00  JGAHAGAN  O3/11/2008 10:05:13  EST DAMAGE \$400,000. (command: M)  O3/11/2008 10:16:01  O3/11/2008 10:10:47  O3/11/2008 16:10:47  O3/11/2008 16:10:47  O3/11/2008 16:10:47  O3/11/2008 11:30:34  D3/15/2008 11:30:34  D3/15/2008 11:30:34  O3/15/2008 11:30:37  O3/15/2008 11:30:37  O3/15/2008 11:30:37  O3/15/2008 11:30:07  RPALLESE  OX/15/2008 11:31:07  RPALLESE



Incident Number: 08-CALNU 001717 Incident Name: 50DA 3 Event Number: 08002148

#### Detail Report-All Segments

Frenanc	03/15/2008	12:29:05	MSELMI	LNUCAD04
PRIVETT	> JOHNSON			
PRPNAME	03/15/2008	12:29:10	Maethi	LNUCADO4
JOHNSON				
AIQ	03/15/2008	12:29:16	RPALLESE	LHUCADO3
E25				
AAC	03/15/2008	12:29:16	RFALLESE	LIFUCADO3
CLOSE	03/15/2008	12:29:16	RPALLESE	THI/CYD03

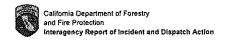


Incident Number: 08-CALHU 005694 Incident Name: SODA

Incident Name: SODA Event Number: 08006646

Location:	ATLAS PERK VI	ETARDS 6	3700 5002	CANTON RD , SO	DA_CANYON	Ai	partment:	
Lo Cross:	OLD FOSS VAL	EY RD			Hi Cross	: DEAD-END		
City:	SODA_CANTO	C	punty:	HAPA	Map Page	:: 389 F6		
Loc Con:						•		
Latitude:	38.450649	······································		Agency:	CANPA	Dispat	ch Zone:	9
Longitude:	-122.297774			Jurisdiction:	CANPA	Battal	ion:	1416
Legal:	15_T07H_R04W_H	ŧ		DPA Agency:	CALHU	Resp.	Area:	N26
UTM:	10 561275 4250	051				Atom:		H26
LEGAL	15 70	IN ROSW 1	4		0			
eporting Pa	rty Information					Caller thous	. 333900	
Caller Name Caller Loc:	:					Caller Phone Call Source:	: 333900 921	9
Caller Name Caller Loca ncident Type	e/Response Info				A Paragraphic Para	Call Source:		9
Caller Name Caller Loc: ncident Typ Incident Ty	e: : e/Response Info ype: FIRE, W				esponse Plan;	Call Source:		9
Caller Name Caller Loc: ncident Type Incident Ty Dispatch Le	e: : e/Response Info ype: FIRE, W				esponse Plan: esponse Level:	Call Source:		9
Caller Name Caller Loc: ncident Type Incident Ty Dispatch Le	e: e/Response Info ype: FIRZ, W evel: # e/Time Summery		7:59:04		•	Call Source:		9
Caller Name Caller Loc: ncident Typ: Incident Ty Dispatch Le ncident Dat	e:  e/Response Info  /pe: FIRZ, W  evel: #  e/Time Summery  111 Rec.: 07,	LOLAND	7:59:04 7:59:05		•	Call Source:		
Caller Name Caller Loc: acident Type Incident Ty Dispatch Le acident Dat Incident Ca	e:  c/Response Info  /pe: FIRE, W  avel: #  c/Time Summary  11 Rec.: 07,  eystroke: 07,	11.01AND			esponse Level:	Call Source:	921	station
Caller Name Caller Loci neident Typ Incident Ty Dispatch Le neident Dat Incident Cal Incident K Incident K Incident E Incident E	e:  e/Response Info  ype: FIRE, W  evel: #  e/Time Summery  11 Rec.: 07,  eystroke: 07,  ntry: 07,  ispatch: 07,	17/2008 17/2008	7:59:05		esponse Level: Personnel ID	Call Source:	921 CAD Work:	station DO3
Caller Name Caller Loc: ncident Typ- Incident Ti Dispatch Le ncident Dat- Incident Kaller Incident Kaller Incident En Incident En Incident Ci Incident Ci	e:  e/Response Info  ype: FIRE, H  yvel: #  e/Time Summery  ill Rec.: 07,  eystroke: 07,  try: 07,  ispatch: 07,  losed: 07,	17/2008 17/2008 17/2008 17/2008	7:59:05 8:00:36		Personnel ID	Call Source:	921 CAD Works	station DO3
Caller Name Caller Loci neident Typ Incident Ty Dispatch Le neident Dat Incident Cal Incident K Incident K Incident E Incident E	e:  e/Response Info  ype: FIRE, H  yvel: #  e/Time Summery  ill Rec.: 07,  eystroke: 07,  try: 07,  ispatch: 07,  losed: 07,	17/2008 17/2008 17/2008 17/2008	7:59:05 8:00:36 8:02:09		Personnel ID	Call Source:	921 CAD Works	station DO3

Status:	Contained:				Controlied:	
				r		
WAI	DSP	END	ONS	AAC	CLS	
8:00.36	8:02.09	6:07.28	8:20.48	12:23.07	12:23,40	



Incident Number: 08-CALNU 005694

Incident Name: SODA Event Number: 08006646

#### Detail Report-All Segments

			Deran Kehotte	503///07/10		
Unit Status Des	tails					
A&140						
DSP 8:02:05	AIQ 8:03:04					
B1414		•				
DSP 9:02:05	ENR 8:07:28	ONS 5:20:48	AZQ 8:51:22			
B1421		A	······	,		
DSP 8:10:14	ENR 8:10:14	0ฟ3 6:20:51	AYQ 8:36:12			
C104				•		
DSP 8:02:06	AIQ 8:20:58					
D1442	L	,				
72° 80':05	ENR 8:08:38	NTQ 8:22:52	AIQ 9:05:19			
D1446	<u> </u>	1	<u> </u>	,		
DSP 8:02:09	ENR 8:09:00	RTQ 8:23:00	ATQ 8:37:28			
E1467	<u> </u>		<del> </del>	,		
DSP 8:02:08	ENR 8:08:29	RTQ 5:24:09	A1Q 8:37:28			
E1472	·	<del>-1</del>	!	,		
pap 8:02:08	ENA 6:07:57	ACK 8:20:36	RTQ 8:23:46	RIQ 8:25:39	-	
2213					•	
DSF 8:02:07	ENR 8:07;48	ACK 8:20:33	ONS 8:25:32	RTQ 11:60:47	ATQ 12:10:26	
E216	<del>*************************************</del>	<del></del>	***************************************	· · · · · · · · · · · · · · · · · · ·		•
DSP 8:12:11	ENR 8:12:11	RTQ 8:21:01	AIQ 8:26:25			
R25	<del></del>			,		
D5P 6:02:07	表NR 8:07:46	ACK 8:20:31	ENR 8:25:46	ONS 8:29:37	305 8:37:02	R20 11:00:47
AV 11:08:42						
2316	•					
DSF 8:02:08	8:08:21	RTQ 8:21:13	ATQ 8:34:29			
<b>2318</b>			***************************************	•		
DSP B:02:09	EMR 8:08:21	RTQ 8:21:22	ENA 8:22:06	3CK 8:23:33	EHR 8:26:46	0NS 8:31:23
RPQ 11:00:47	AIQ 12:23:07			MIV-1		
Kon4		<b></b>				
DSP 8:02:09	2HR 8:17:36	RTQ 8:23:10	AIQ 8:29:20			

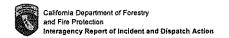


Incident Number: 08-CALNU 005694

Incident Number: 30DA

Event Number: 08006646

	Detail Report-All Segments	
271		
	xq 3:04	
T86	<del></del>	
	IQ 33:04	
<b>T</b> 90	NA MINISTER MANAGEMENT AND	
	1Q 13:04	
VC213		
	NR RYQ AIQ 3:20 8:22:38 8:37;37	
VOL13	······································	
	1Q 18:10	
vor1e	<u></u>	
	rq r1:02	
WT16	<del></del>	
	IQ 21:05	
Incident Remarks:		<del>,,,,,,,,,,,,,,,,,,,,,,,,,,,,,,,,,,,,,</del>
07/17/2008 8:00:36	i A	MCRABTRE
07/17/2008 8:07:37	caller from 3497 soda canyon rd nick vassos 4 3201 Soda Canyon	JPETERSE
07/17/2008 8:14:56	rd charles 477-2428 Multi Reports with structures threaten.	ESMITH
07/17/2008 8:24:26	Bi414 - 3700 blk of soda canyon, by the wintey, reported small spot along the readway, frist 2 angines go to the fire through	ESMITH
07/17/2008 8:25:20	the gate less than a 1/4 acres c-entinue in 3 angines	ESMITH
07/17/2008 8:38:01	E213 and E318 30 to 1 hour commitment, poss. power surge, no	ESMITH
	lines our down but people are notified, PG &E & scene e25 IC - 81414 AVA	ESMITH
07/17/2008 R·S1·32		
07/17/2008 8:51:32 07/17/2008 11:01:16	Incident terminated	ESMITH



Incident Humber: 08-CALNU 005694

Incident Name: 80DA Event Number: 08006646

## Detail Report-All Segments

REC	07/17/2008	7:59:04		MCRABTRE	LHUCADO3
LOCVER	07/17/2008	8:00:32		HCRABTRE	INUCADO3
ENTRY	07/17/2008	8:00:36		ncrabtre	LNUCADO3
5000	07/17/2008	8:00:41			
Nearby: T56.	T[A/T3]#1. ER	El.x[ENG1]#12, E1453.xT{	PNG31#24		
SUGDEF	07/17/2008	8:00:41			***************************************
Level 1, Pai					i i
3000	07/17/2008	8:00:41			
		1#1, T71[A/T3]#1, T86[A/			iG31#2,
		#2, voll3(vol)#3, vol16[ [ENG3]#18, p1446[pol2]#1			1
KXPIRE	07/17/2008		o, barratenesiers, a	olia [evuz] 45a	
	nt expired aft				i
PREOA				ESMITE	
					LNUCAD01
		rimary Tactical:NAPA CO	TAC Alternate Tactio		
DSP	07/17/2008			HTIMES	LNUCAD01
	atlas Pear vin				}
PRIUNIT	07/17/2008	8:02:09		SZMITE	TWACKDOT.
201414					
DSP	07/17/2008	8:02:09		eskite	LNUCADG1
B1414 (BAT)	AR140 (R/A) T	71 (A/T3) TS6 (A/T3) T90	(A/T2) C104 (MEL2) E	213 (ENG3) E25 (ENG1) W	116
(W/T1) VOL1:	3 (VOL) VOL16	(VOL) E1472 (ENG3) D2442	(DOE2) E316 (ENG3) E	1467 (ENG3) D1446 (DOE2)	X318
(XNG3) KON4	(CRN1) JURIS	DICTION NUMBER \$CARPAGOI	687		
INCH	07/17/2008	8:02:09		ESMITH	LNUCADOL
Jurisdiction	n Humber \$CAMP	A001687 Created			1
ZNCH	07/17/2008	6:02:09		RSMITH	LNUCADOI
Fire Number	\$0HE00643 Cre	ated			1
INCH	07/17/2008	8:02:09		eskith	INUCADO1
Site Number	\$CMLHU005694	Created			1
TRNS	07/17/2008	8:02:13		ESMITH	LNUCAD01
G/CMD	,,				
XIO	07/17/2008	0.02.01		RPALLESE	LHUCADO4
1 -		8:03:04		KENDEGE	LEGGEROUS
AA140 T90 T					
CIN	07/17/2008			MCRASTRE	LNUCAD03
l	VINEYARDS SODA				
INCOME	07/17/2006	0;05;36		MCRABTRE	LHUCAD03
NAP CO TAC					
INCOME	07/17/2008	8:06:02		MCRADTRE	LNUCAD63
WHITE 2					
STATUSX	07/17/2608	8:07:09		·····	
		expired after 5 MIN			
STATUSX	07/17/2008				
•		pixed after 5 MIN			
STATUSX	07/17/2008				
1					
1		xpired after 5 MIN			
STATUSK	07/17/200B				
		xpired after 5 MIN			
STATUSK	67/17/200B	8:07:10			
	Status times e	spired after 5 MIN			
STATUSX	07/17/2008	8:07:10		······································	
Unit 21472	Status timor e	spired after 5 MM			
STATUSK	07/17/2008	B:07:11			
Unit E25 St	atus timer ext	ired after 5 MIN			



Incident Number: 08-CALNU 005694

Incident Name: SODA Event Humber: 08006646

STATUSX 07/17/2008 8:07:11		
· · · · · · · · · · · · · · · · · · ·		
Unit E213 Status timer expired after 5 MIN		
STATUSK 67/17/2008 8:07:12		
Unit E316 Status timor expired after 5 MTN		
STATUSK 07/17/2008 8:07:12		
Unit E318 Status timer expired after 5 MIN		
STATUSX 07/17/2008 8:07:12		
Unit KON4 Status timer expired after 5 MIN		
STATUSX 07/17/2008 8:07:13		
Unit VOL13 Status timer expired after 5 MTN		
STATUSX 07/17/2006 8:07:13		
Unit WT16 Status times expired after 5 MIN		
STATUSK 07/17/2008 8:07:13		
Unit VOL16 Status times expired after 5 MIN		
ENR 07/17/2008 8:07:28	ESHITE	LWCAD01
B1414		
SUPP 07/17/2008 8:07:37	JPETERSE.	LNUCADO2
11,11,111		
ENR 97/17/2000 8:07:46	ESMITH	LNUCADO1
E25	Maria 4A	WITH THE PARTY A
ENR 07/17/2008 8:07:48	ESMITH	LNUCRDO1
2213	ESMITH	INUCADO1
ENR 07/17/2008 0:07:57	RSMITH	
	REMITH	LNUCADOL
B1472		
ENR 07/17/2008 8:09:21	ESMITK	LNUCADO1
E316		
ENR 07/17/2008 8:08:21	ESMITH	THRCT01
R318		
ENR 07/17/2008 \$:08:29	esmith .	LHUCADOL
E1467		
EMR 07/17/2008 8:08:38	<b>ESMITH</b>	LWDCAD01
D1442		
ZMR, 07/17/2008 8:09:00	HT IHZ	LHUCADO1
D1446		
FREQA 07/17/2008 8:10:13	MCRAETRE	LHUCADO3
Command: NAPA CO FIRE: 2 Primary Tactical: NAPA CO TAC Alternate Tactical:	(none)	
DE 07/17/2008 8:10:14	MCRABTRE	LNUCADD3
B1421 (BAT)		
FREQU 07/17/2008 8:10:53	JPZTERSE	LNUCADO2
CORMAND: NAPA CO FIRE/2 (Tx:154.860 Rx:154.415) ==> LCL E/2 (Tx:159.315 R		
FREQU 07/17/2000 8:10:53	JPZTERSE	LNUCADO2
TACTICAL: NAPA CO TAC (Tx:154.325 Rx:154.325) ==> WHITE 2 (Tx:154.265 Rx:		MANAGE
FREQR 07/17/2008 8:12:20	MCRABTRE	1NUCADO3
	DURABIRE	TWGCVDG2
Command:LCL E:2 Frimery Tactical:HHITZ 2 Alternate Tactical: (none) DE 07/17/2008 6:12:11	- Contract -	
	MCRABTRE	LNUCADO3
2216 (PNG3)		
MXSC 07/17/2008 0:12:57	HCRABTRE	THUCADO3
B1414, TOP OF SODA CANTON CLEAR OF FOG (command: M)		
DE 07/17/2008 9:13:20	MCRABTRE	LNUCAG03
VC213 (CBF)		
FREQA 07/17/2008 8:13:20	MCRABTRE	LNUCADO3
Command:LCL E:2 Primary Tactical:WEITE 2 Alternate Tactical:(none)		
CHNG 07/17/2008 6:14:56	ESMITH	LHUCADO1
Remarks Entered:		
ENR 07/17/2008 8:17:36	esmith	LNUCADO1
ROH4		
		<del></del>

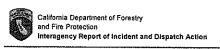


Incident Number: 08-CALNU 005694

Incident Name: SODA Event Number: 08005646

#### Detail Report-All Segments

			Detail Report-All Segments	
AZQ	07/17/2008	6:16:10	JPETERSE	LNUCADO2
VOL13				
ACK	07/17/2008	8:20:31	Jetterse	LATUCAD 02
E25				
ACK	07/17/2008	8:20:33	JPETERSE	LHUCADO2
E213				
ACK	07/17/2009	8:20:36	JPETERSE	LNUCADO2
22472				
0)/3	07/17/2008	6:20:48	JPETERSE	LHUCAD02
B1414				
FRENAME	07/17/2608	8:20:48	JPETERSE	LNUCADO2
ONS	> BIERMANN, BARR			
51421	07/17/2008	B;20;51	ESMITH	LHUCADO1
AIO	07/17/2008	6:20:58		
C104	07/17/2008	8:20:58	JPETERSE.	LHUCAD02
RTQ	07/17/2008	0:21:01	ESPLITA	
E216	0.71772000	0,44.01	ESMITH	LNUCAD01
AIG	07/17/2008	6:21;02	JFFFERSE	
VOL16	V1/11/2008	0.22,02	JPETENSE	LHUCAD02
ATQ	07/17/2008	6:21:05	JPETERSE	LHUCADO2
WT16	51,41,4000	0.22.03	JFATERSE	LHUCADO2
RIG	07/17/2008	B:21:13	ESMITH	LNUCADOI
E316	**, **, ****	2144140	Saruta	THOUNDAT
RTQ	07/17/2008	8:21:22	HILLES	LNUCADO1
£318	,,		nut 1	ENCADOI
ENR	07/17/2008	8:22:06	ЕЗМІТН	LHUCADO1
<b>2318</b>			201221	DISCRIPCT
aro	07/17/2008	8:22:38	ESMITH	LNUCADOI
VC213				
RTQ	07/17/2008	8:22:52	ESHITH	LNUCADOI
D1442				
RTQ	07/17/2008	B:23:00	ESMITH	LHUCADO1
D1446				
RTQ	07/17/2008	B;23:10	ZSMITH	LHUCADOI
KON4				
ACK	07/17/2008	8;23:33	ESMITH	LNUCADO1
E318				
RTQ	07/17/2008	8:23:46	JPETERSE	LHUCAD02
21472				
RTQ	07/17/2008	8:24:09	ESMITE	LNUCADO1
E1467				
Снио	07/17/2009	8:24:26	ESMITH	LNUCAD01
Remarks E				
CHNG	07/17/2556	8:25:20	ESMITR	LNUCAD01
Remarks E				
ONS	07/17/2008	8:25:32	B5MITR	THACYD01
E213				
AIQ	07/17/2008	8:25:38	ESPLITH	LHUCADO1
£1472				
YIO	07/17/2008	0:26:25	JPETERSE	LHUCADO2
Z216				
ENR E319	07/17/2008	8:26:46	JPETERSE	LNUCADO2
ENR	07/17/2008	8:26:46		
25 25	01/1//4008	0:20:90	JPETERSE	LNUCAD02
525				



Incident Number: 08-CALNU 005694

Incident Name: SODA Event Number: 08006646

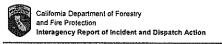
		Detail Report	All Segments	
AIG	07/17/2006	8:28:20	žsmith	LMUCAD01
KON4				
ONS E2S	07/17/2008	8:29:37	ermith	LNUCADO1
QNS	AR 744 783 24			
CHS E318	07/17/2008	9:31:23	JPETERSE	LHUCADD2
ATQ	07/17/2008	8:34:29	HTIMES	LNUCAD01
<b>2316</b>	,,		used 4:	INCKDO1
AIQ.	07/17/2008	6:36:12	MCAASTAS	LNUCADD3
81421				
ACS	07/17/2008	8:37:02	ESMITH	LARUCADO1
E25				
AIG	07/17/2008	8:37:28	JPETERSE	LNUCADO2
D1446 E1467				
AIQ	07/17/2008	8:37;37	JPETERSE	LNUCADO2
VC213				
CENG	07/17/2008	8:38:01	ESHITH	LNUCADO1
Remarks Ent	ered;			
AIQ	07/17/2008	B:51:22	MCRABTRE	LNUCAD03
B1414			***************************************	Zii Centro
PRIUNIT	07/17/2008	8:51:29	MCRABTRE	LIFUCADO3
<b>25</b>			17074W-FM	minomon
CENG	07/17/2008	8:51:32	BTIMZS	LNUCADO1
Romarks Ent	ored:		2002	THACKDAT
STATUSK	07/17/2008	8-52-52		
		expired after 30 MIH		
AIQ	07/17/2008		ESHITH	LNUCADO1
D1442			ROMITA	DRUGABUI
RTO	07/17/2008	13:00-47	ESMITH	
E213	***************************************		FORITH	LNUCAD01
RTO	07/17/2008	11:00:42	ESMITH	
E316	0., 2., 2000	22.00.31	arinea	LNUCADD1
RTQ	07/17/2008			
E25	01/11/2006	*******	ESMITH	LNUCADDI
CHHO	07/17/2006			
Cano Romarks Ent		11:01:16	eshith	LNUCADOL
PREMP	07/17/2008			
225	07/11/2008	11:08:42	JPETERSE.	LHUCADO2
ALTERNATION AND ADDRESS OF THE PARTY AND ADDRE	**************************************			
	07/17/2008			
Unit E213 5	tatus timer es	pired after 30 MTH		
Unit E213 5 STATUSK	07/17/2008	spired after 30 MTH 11:30:48		
Unit E213 5 STATUSK Unit E318 5	07/17/2008 tatus timer ex	spired after 30 MTH 11:30:48 spired after 30 MTN		
Unit E213 5 STATUSX Unit E318 5 FRENAME	D7/17/2008 tatus timer ex 07/17/2008	spired after 30 MTH 11:30:48 spired after 30 MTH 11:32:56	ZEKITH	TMACYDOT
Unit E213 S STATUSK Unit E318 S FRENAME BIERMANN, B	D7/17/2008  tatus timer ex  07/17/2008  ARRI> CSENC	rpired after 30 MTH 11:30:48  spired after 30 MTH 11:32:56  SWETH		
Unit E213 5 STATUSK Unit E318 5 FRENAME BIZRMANH, B	07/17/2008 tatus timer ex 07/17/2008 ARRT> CHENC 07/17/2008	rpired after 30 MTH 11:30:48  spired after 30 MTH 11:32:56  SWETH	ZENITH	THACKDOT
Unit E213 5: STATUSX Unit E318 S: FRENAME BIZEMANN, B: CHIG Remarks Ente	07/17/2008 tatus timor ex 07/17/2008 ARRY> CHENC 07/17/2008 ored;	mpired after 30 MTH 11:30:48 opised after 30 MTH 11:32:56 SMERH 11:33:08	ESHITH	LNUCADOI
Unit E213 5 STATUSK Unit E318 S FRENAME BIZRMANN, N CHNG Remarks Ente	07/17/2008 tatus timer ex 07/17/2008 ARRT> CHENC 07/17/2008	mpired after 30 MTH 11:30:48 opised after 30 MTH 11:32:56 SMERH 11:33:08		
Unit E213 5 STATUSK Unit E318 5 FRENAME BIZEMANN, h CHNG Remarks Ent- AIQ E213	07/17/2008 tatus timer es 07/17/2008 tatus timer es 07/17/2008 ARRY> CSENC 07/17/2008 ored; 07/17/2008	rpired after 30 MTH  11:30:48  spired after 30 MTH  11:32:56  12:10:26	ZGNITH JPETERSE	LNUCAD01
STATUSX Unit E318 S FRENAME	07/17/2008 tatus timor ex 07/17/2008 ARRY> CHENC 07/17/2008 ored;	rpired after 30 MTH  11:30:48  spired after 30 MTH  11:32:56  12:10:26	ESHITH	LNUCADO1
Unit E213 5 STRTUSK Unit E318 5 FRENAME BIERGENN, A CHIG Remarks Ente AIQ E213	07/17/2008 tatus timer es 07/17/2008 tatus timer es 07/17/2008 ARRY> CSENC 07/17/2008 ored; 07/17/2008	Ti:30:48 spired after 30 MYN Ti:30:48 spired after 30 MYN Ti:32:56 MEZH Ti:33:08 12:10:26	ZSMITH JPETERSE ESMITH	LNUCADO1  LNUCADO2  ENUCADO1
Unit E213 S STATUSK Unit E318 S FRENAME BIERMANN, BI CHNG Remarks Ent- AIQ E213	07/17/2008 tatus timer es 07/17/2008 tatus timer es 07/17/2008 ARRI> C8ENC 07/17/2008 07/17/2008	Ti:30:48 spired after 30 MYN Ti:30:48 spired after 30 MYN Ti:32:56 MEZH Ti:33:08 12:10:26	ZGNITH JPETERSE	LNUCADO1



Incident Number: 08-CALMU 007008 Incident Number: SODA, NAPA TAC Event Number: 08008092

#### **Detail Report-All Segments**

Location:	2882 SODA CANTOR	***	Ħ		Apartment:	
Lo Cross:	1000 BLK CHIMNEY			Hi Cross:	OLD FOSS VALLET RD	
city:	SODA_CANZO	County:	нара	Map Page:	409_F2	
Loc Com:						
Latitude:	38.426998		Agency:	CAMPA	Dispatch Zone:	9
Longitude:	-122.301941		Jurisdiction:	CANPA	Battalion:	1416
Legal:	28_T07N_R04H_H		DPA Agency:	CALNU	Resp. Area:	H26
UIM:	10 560931 4253424	·			Atom:	1126
LEGAL	28_T07N_1	104W_M	a	•		
	rty Information			·····		
APOLEING PA	rry intormation					
Caller Name	3:				Caller Phone:	
Caller Loc	9:	-1			Caller Phone: Call Source: NAPA	
Caller Loc neident Typ	o: o/Response Informat					
Caller Loc: ncident Typ Incident T	e: : : : : : : : : : : : : : : : : : :	ion to collision		sponse Plan:		
Caller Loc ncident Typ Incident Ty Dispatch Le	e: : : : : : : : : : : : : : : : : : :			sponse Plan: sponse Level:	Call Source: NAPA	
Caller Loc: ncident Typ Incident Ty Dispatch Le ncident Dat	e: »/Response Informat /Pe: MEO, TRAFF: »vei: H			-	Call Source: NAPA FWL6	
Caller Loc: ncident Typ Incident Ty Dispatch Le ncident Dat Incident Ca	e:  **/Response Informat  /pe: MED, TRAFF:  **Prefix 8  **/Time Summary  **111 Rec.:	tc collision		sponse Level:	Call Source: NAPA PWL6 1	
Caller Loc- ncident Typ- Incident Typ- Dispatch Le- ncident Dat- Incident Ca- Incident Re-	e:  //Response Informat  //Pe: MED, TRAFF:  EVEI: 8  //Time Summary  all Rec.:  Eystrake: 08/26/	C COLLISION 2008 22:36:57	Re	sponse Level: Personnel ID	Call Source: NAPA  FWL6  1  CAD Work	
Caller Loc- ncident Typ- Incident Typ- Dispatch Le- ncident Dat- Incident Ca- Incident Re Incident El	e:  p/Response Informat  pe: MED, TRAFF;  evel: H  p/Time Summary  sill Rec.:  pystroke: 08/26/  etry: 08/26/	2C COLLISION 22008 22:36:57 2008 22:37:27	Re	sponse Level: Personnel ID ESMITH	FWL6  1  CAD Work  LMUCE	1002
Caller Loci Incident Typ Incident Ti Dispatch Le Incident Called Incident Re Incident El Incident El Incident D	m/Response Informative:  MEO, TRAFF.  W/Time Summary  111 Rec.:  ystroke: 08/26/  ispatch: 08/26/	C COLLISION  2008 22:36:57  2008 22:37:27  2008 22:37:23	Re	sponse Level: Personnel ID	Call Source: NAPA  FWL6  1  CAD Work	1002
Caller Loci Incident Type Incident Type Dispatch Le Excident Date Incident Co Incident Re Incident E	pe: MEO, TRAFF: svel: H  o/Response Informat  per: MEO, TRAFF: svel: H  o/Time Summary  all Rec.: systrode: 08/26, stry: 08/26, stspatch: 08/26, dosed: 08/26,	2C COLLISION 22008 22:36:57 2008 22:37:27	Re	sponse Level: Personnel ID ESMITH	FWL6  1  CAD Work  LMUCE	1002
Caller Loci Incident Typ Incident Typ Dispatch Le Incident Dat Incident C Incident E Incident E Incident Dat	pe: MEO, TRAFF: svel: H  o/Response Informat  per: MEO, TRAFF: svel: H  o/Time Summary  all Rec.: systrode: 08/26, stry: 08/26, stspatch: 08/26, dosed: 08/26,	C COLLISION  2008 22:36:57  2008 22:37:27  2008 22:37:23	Re	sponse Level: Personnel ID ESMITH	FWL6  1  CAD Work  LMUCE	1002
Caller Loci neident Typ Incident Typ Dispatch Le neident Dat Incident Re Incident El Incident Di Incident C. Tire Informa Status:	primary  all Rec.: systrake: 08/26/ spatch: 08/26/ clased: 08/26/ tion	72008 22:36:57 72008 22:37:27 72008 22:37:23 72008 22:37:23 72008 23:25:34	Re	sponse Level: Personnel ID ESMITH	Call Source: NAPA  FWL6  1  CAD Work  LENUC: LENUCE	1002
Caller Loci neident Typ Incident Typ Dispatch Le neident Pat Incident Re Incident Re Incident Di Incident Di Incident Comment	primary  all Rec.: systrake: 08/26/ spatch: 08/26/ clased: 08/26/ tion	72008 22:36:57 72008 22:37:27 72008 22:37:23 72008 22:37:23 72008 23:25:34	Re	sponse Level: Personnel ID ESMITH	Call Source: NAPA  FWL6  1  CAD Work  LENUC: LENUCE	1002



Incident Number: 08-CALMU 007008
Incident Name: SODA, MARA TAC
Event Number: 08008082

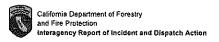
	Detail Report All Segulates
Unit Status Details	
1407	<del></del>
DSF ZNF 22:37:22 22:42	
:34	
DSP A10 22:37:23 22:47	2:18
1442	
psp A15 22:43:10 22:47	
1446	<del></del>
DSP ATO	n
22:43:11 22:47	
PELI	
DSP AZÇ 22:43:11 22:47	
EL2	
DSP AXC 22:43:11 22:47	D 1:18
:1454	
DSP AIG 22:43:11 22:47	
11470	
DSP A10 22:43:10 22:47	2:18
11472	
DSF ENF 22:37:23 22:46	
:1479	was a second sec
DSP ATC 22:43:10 22:47	0:10
51482	
DSP AXC 22:43:10 22:47	0
:213	<del>^</del> 5
DSP EN	n 1 mm 1 mm 1
22:51:22 22:51	
225	
DSP ENT 22:37:23 22:41	
/oL13	
05F AIG 22:37:23 22:47	
VOL16	
DSP AXC 22:43:10 22:47	
VT16	



Incident Number: 08-CALMU 007008 Incident Name: SODA, WARA TAC Event Number: 08008082

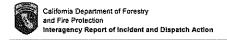
#### Detail Report-All Segments

DSP 22:43:09	AIQ 22:47:18		
Incident Ren	arts:		
08/26/2008	- C	erd Only	KSHITE
08/26/2008	22:48:21 Pas	: Napa - now reporting wech is on fire	ESMITH
08/26/2008		: Napa - Fire is out in VECH - B1407 agree to cancel the FWL sponse - tones were set	REMITE
08/26/2008	22:49:28 Ca:	cel the FML	emark
08/26/2008 :	22:53:42 Pe	: Napa - quy is up walking around outside vech	ESMITE
08/26/2008	22:55:23 22	13 stand By at Napa for coverage	ESMITH
08/26/2008	22:57:14 22	5 - single wech off roadway, roadway blocked	ESMITE
08/26/2008 :	22:59:07 Ic	- Non Injury, can cancel - Piner and Chp & scene	ESMITH
1			



Incident Number: 98-CALNU GG7008
Incident Name: SODA, HAPA TAC
Event Number: GB008082

			Derait Kehott-Wit Se	3	
LOCVER	08/26/2008	22:37:02		ESHITH	LNUCADD2
EHTRY	08/26/2008	22:37:17		ESMITH	LNUCAD02
SUGDEF	08/26/2008	22:37:19			
suaa	08/26/2008				
	07, CS4[HVR]	4, E1472.+[ENG3]#2,	E25.+(ENG1)#2, VOL1	3 [Aor] #3	
sugg	08/26/2008				
			1498.XT[ENG3]#24, El	491.T{ENG3}#24	
FREGA	08/26/2009			ESMITH	LNUCADO2
			A CO TAC Alternate	Tactical: (none)	
DSP	08/26/2008			ESMITH	LHUCADO2
	ODA CANYON AL	400			
INCH	08/26/2009			EAMITH	LNUCADO2
		A002048 Created			
DEF	08/26/2008			R.SMI.TH	LHUCADO2
		72 (ENG3) E25 (ENG)	l) VOL13 (VOL) JURIS	DICTION NUMBER \$CAMPAGGZ046	
PRIUNIT	08/26/2008	22:37:23		Esmith	LHUCADO2
B1407					
INCH	08/26/2008			E2417H	LHUCADO2
	\$CALNU007008				
Truis	08/26/2008	22:37:25		žsmith ————————————————————————————————————	THUCKDUS
<b>6</b> /ඌන					
CIN	08/26/2008	· ·		ESHITE	LHUCADO2
		·> SODA, NAPA TAG	;		
EHR	08/26/2009	22:41:01		ESMITH	LHUCAD02
B1407					
ENR	09/26/2009	22:41:19		ESMITH	LNUCAD02
E25					
BALANC	08/26/2008	22:42:06		ESMITE	LNUCADO2
B1407 T/FWL					
IHCH	06/26/2008			ESMITH	LNUCAD02
	SONECOSOS CE				
SUGG	06/26/2008			ZS4ITH	LNUCADO2
(RNG3)#11, E	1442 (DOZZ)#1:	L, E1454.+[ENG3]#12		L}#7, £1479.+(£NG3}#11, £148 .1{CRW1}#20, DEL2{CRW1}#20	
SUGDEF	08/26/2008			H2IM83	i, NUCADO2
	th: A 1 A/A, 1				
รบธิธ	08/26/2008			ESMITH	LNUCAD02
		193]#11, #1488.XT{#	r(A/T3)#1, AR110.T(A/ RG3]#24, E1491.T(ENG)	A)#2, T90.T[A/T2]#2, T91.T[A i]#24	/52]#2,
		expired after 5 MIN			
STATUSX	08/26/2008				
		expired after 5 MIN			
STATUSX	09/26/2008	-			
		ired after 5 MIN			
FREQA	08/26/2008			ESMITH	LHUCADO2
			PA CO TAG Alternate		NII VIII V
DSP	09/26/2008		J. Ind ALGERICA	ZSMITH	LNUCADQ2
	E1470 (ENG3)		(23G3) 21482 (23G3) C	239217 21442 (DOZ2) E1454 (ENG3) D14	
ENA	08/26/2008	22:46:26		BFRRIAS	1NUCAD03
E1472					



Incident Number: 08-Calmu 007008 Incident Name: SODA, NAFA TAC Event Number: 08008092

#### Detail Report-All Segments

Detail Nepott-All Segme	1105	
AIQ 08/26/2008 22:47:18	E SMITH	LINUCAD 02
DEL1 DEL2 D1442 D1446 E1454 E1470 E1479 E1482 C34 VOL13 VOL16 WT16		
CBNO 08/26/2008 22:48:21	esmith	LHUCADÓ2
Remarks Entered; Respid: FWLD ==> FWL6;		
CBMG 08/25/2008 22:49:03	ESMITH	LHUCAD02
Romarks Entered;		
CHNG 08/26/2008 22:49;28	ESMITH	LNUCAD02
Remarks Entered;		
FREQA 08/26/2008 22:51:21	BPARIAS	LNUCADO3
Command:NAPA CO FIRE: 2 Primary Tactical:NAPA CO TAC Alternate Tacti	.cal: (none)	
DE 08/26/2008 22:51:22	BYARIAS	LNUCADO3
E213 (ENG3)		
CHNG 08/24/2008 22:53:42	ESMITH	LHUCADO2
Remarks Entered;		
RTQ 08/26/2008 22:55:00	eshith	LNUCADG2
5213		
CHNG D8/26/2008 22:55:23	ESMITE	LNUCADO2
Remarks Entered;		
FRPHAME 08/26/2008 22:56:52	ESMITE	LMUCAD02
<none>&gt; BATEY, CHRIS</none>		
ONS 08/26/2008 22:56:52	ESMITE	LNUCADO2
<b>25</b>		
CBNG 08/26/2008 22:57:14	ESMITH	LNUCADU2
Remarks Entered;		
CHNG 08/26/2008 22:59:07	ESMITA	LNUCADO2
Romanks Entered;		
RTQ 08/26/2008 22:59:12	REMITH	LNUCAD02
£1472		
ONS 08/26/2009 21:01:10	ESMITH	LHUCADO2
B1407		
AIQ 08/26/2008 23:01:13	esmith	LMUCADO2
81407		
RTQ 08/26/2008 23:03:31	Esmith	LHUCADO2
E25		
STATUSK 08/26/2008 23:24:59		
Unit E213 Status timer expired after 30 MIN		
FRPHAME 08/26/2008 23:25:25	BFARIAS	LNUCADO3
BATEY, CERYS> CHENONITH		
AAC 08/26/2008 23:25:31	BFARIAS	LNUCAD93
AIQ 08/26/2008 23:25:31	BFARIAS	LNUCAD03
E25 E1472 E213		
CLOSE 08/25/2008 23:25:34	BFARIAS	LNUCADO3
REC	ESMITH	LHUCADO2



Incident Number: 09-CALMU 000312

Incident Name: SODA CARYON RD SODA\_CARY

Event Number: 09000370

	1156 SODA CANYON E	en da .sona ca	NTON		Apartment	. 1
Location: Lo Cross:	FELIE RANCH RD	w wa , soun_ca	W104	Hi Cress:	SHADY CAKS DR	
City;	SODA CANTO	County:	NAPA	Map Page:		
Loc Com:	VER ON FIRE	councy:		nap ruge.	427,04	
Latitude:	38.361127		Agency:	CAMPA	Dispatch Sone:	9
Longitude:	-122,284742		Jurisdiction:	CANPA	Battalion:	1416
Legal:	15 TOOR ROAW H		DPA Agency:	CALNU	Resp. Area:	1119
UTM:	10 562489 4246126				Atom:	H13
LEGAL	15_706H_R	34# <sup>™</sup> H	a			
eporting Par	ty Information					
Caller Name	: LAWSON ALLAN F				Caller Phone: 707-	255-7305
Caller Loc:	1156 SODA CANTO	N RD #A			Call Source: 911	
ncident Type	/Response Informat	ion				
Incident Ty	pe: FIRE, VEB P	RSEFWARD	7	sponse Plan:	FVPS	
Dispatch Le		-MVAN		sponse rian: sponse Level:	1	
	/Time Summary			spense perst.	*	
Incident Ca		2009 9:34:04		····		
Incident Ke				Personnel ID	CAD No.	rkstation
Incident En	•		•	HSELMI		CADOZ
Incident Di	_			MSRIMI		CAD02
Incident Cl		2009 10:05:30		1104244	2110	
ire Informat						
Status:		Contained	!:		Contralled:	
Time #ummary	**************************************					
WAI	DSP	EHR	1 ons I	aac l	CLS	
9:34.32	9:34.49	9:37.33	9:47.06	10:05.28	10:05.10	
	Dotails					
Unit Status :25 DSP 9:34:49	ENR 9:37:33	ONS 9:47:06	RTQ 9:57:49	AIQ 10:05:28		
D5P 9:34:49						
25 D5P						
DSP 9:34:49 FOLIS DSP 9:34:48	9:37:33 Arg 9:37:51		9:57:49			MSELMI



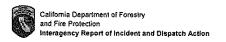
Incident Number: 09-CALNU 000312

Incident Name: SODA CANTON RD SODA CANY

Event Number: 09000370

#### Detail Report-All Segments

REC	01/15/2009	9:34:04	MSELMI	LNUCADO2
LOCVER	01/15/2009	9:34:06	MSELMI	LHUCADO2
entry	01/15/2009	9:34:32	Waetmi	LNUCADQ2
SUGDEF	01/15/2009	9;34:46		
	CoverBC - B141			
\$UGG	01/15/2009			······································
<del></del>	OL13(VOL)#1, E2			
PRECA	01/15/2009		MSELMI	LNUCADO2
		rimary Tactical (NAPA CO TAC Alternate		
qsq	01/15/2009		mselmi	LNUCADO2
	SODA CANYON RD	**		
INCH	01/15/2009		Meenni	LHUCAD02
	F \$CALNUOU0312			
INCH	01/15/2009		MSETHI	LHUCADO2
		A000082 Created		
DSP	01/15/2009	*	MSELMI	LNUCAD02
		URISDICTION NUMBER \$CAMPAGGGE2		
PRIUNIT	01/15/2009	9:34:49	MSELMI	LNUCADO2
AOP73				
INCH	01/15/2009		MSELMI	LNUCAD02
	e \$0ME00027 Cza			
TENS G/CMD	01/15/2009	9:34:50	MSELMI	THACMD05
ENR	01/15/2009	9:37:13	MSELMI	LNUCADO2
E25				B110-0112-0-E
AIQ	01/15/2009	9:37:51	HSELMI	LNUCADO2
VOL13	,	•		25672
2022	01/15/2009	9:38:28	Maeimi	LNUCADO2
SUPP	01/15/2009	9:38:50	MSELMI	LNUCADO2
FRENAME	01/15/2009	9:47:06	HSZLMI	LHUCADO2
<none>&gt;</none>	LATTA, AARON			
OHS	01/15/2009	9:47:06	IMISEM	LNUCADO2
E25				
RTQ	01/13/2009	9:57:49	MSELMI	LNUCADO2
E25		10:05:28	MSELICI	LNUCADO2
	01/15/2009			
λίφ	01/15/2009			
E25 AIQ E25 AAC	01/15/2009	10:05:26	MSRLMI	LNUCADO2



Incident Number: 09-CALNU 000445

Incident Name: SODA CANTON RD SODA\_CANT

Event Number: 09000523

Location:	3000BLK SODA C	AUTON PD SODE	CANTON (SODA CAN	YON ELEMENTARY SC	ROOT.) So	artment:	
Lo Cross:	4001 BLK SILVER			Hi Cross:		ar charme:	
City:	SODA CANYO	County:	HAPA	Map Page:			
Loc Com:	44211_4121124	ionity.	DALG	imp rage.	425_03		
			_				
Latitude:	38.356921		Agency:	CANPA	Dispate.		9
Longitude: Legal:			Jurisdiction:		Battali		1416
DTM:	22_T06H_R04H_H 10 562254 42456	••	DPA Agency:	CALNU	Sesp. A		115
***************************************					Acom:		219
LEGAL	22_T06N	-roar H		o			
Reporting Pa	rty Information						
Caller Name	: MICHAEL				Caller Phone:	2572923	
Caller Loc:	2439 SODA CAI	1 TON			Call Source:	911	
Incident Type	e/Response Inform	ation					
Incident Ty	pe: FIRE, WII	DLAND		esponse Plan:	FCS6		
Dispatch Le	evel: L			tesponse Level:	1		
Incident Date	e/Time Summary						
Incident Ca	11 Rec.: 01/2	1/2009 11:00:5	34				
Incident Ke		1/2009 11:00:5		Personnel ID		CAD Norkst	ation
1	systroke: 01/2	1/2009 11:00:5 1/2009 11:03:0	54	Personnel ID TRNECHT	,	CAD Workst	
Incident Ke	systroke: 01/2 htry: 01/2		54 >1		,		2
Incident Ke Incident Er	nystroke: 01/2 ntry: 01/2 ispatch: 01/2	1/2009 11:03:0	54 >1 13	TENECHT	,	LNUCADO	2
Incident Ke Incident Er Incident D	### ##################################	1/2009 11:03:0 1/2009 11:03:0	54 >1 13	TENECHT		LNUCADO	2
Incident Ke Incident Er Incident D: Incident C	### ##################################	1/2009 11:03:0 1/2009 11:03:0	54 >1 13 17	TENECHT	Controlled:	LNUCADO	2
Incident Ke Incident Er Incident D: Incident C: Fire Informa	systroke: 01/2 ntry: 01/2 ispatch: 01/2 losed: 01/2	1/2009 11:03:0 1/2009 11:03:4 1/2009 11:43:4	54 >1 13 17	TENECHT	***************************************	LNUCADO	2
Incident Ke Incident Di Incident Di Incident Ci Incident Ci Fire Informa Status:	systroke: 01/2 ntry: 01/2 ispatch: 01/2 losed: 01/2	1/2009 11:03:0 1/2009 11:03:4 1/2009 11:43:4	54 >1 13 17	TENECHT	***************************************	LNUCADO	2
Incident Ke Tucident Er Incident Di Incident C: Fire Informa Status: Fine Summary	eystroke: 01/2 ntry: 01/2 ispatch: 01/2 losed: 01/2 tion	1/2009 11:03:0 1/2009 11:03:0 1/2009 11:43:4 Contains	54 D1 13 147	TANECHT	Controlled:	LNUCADO	2
Incident Ke Incident Er Incident D: Incident C: Fire Informa Status: Fine Summary WAI	pystroke: 01/2 http: 01/2 ispatch: 01/2 closed: 01/2 tion  DSP 11:03.43	1/2009 11:03:0 1/2009 11:03:4 1/2009 11:43:4 Contains	54 D1 13 13 17 Sd;	THRECHT MATLSON	Controlled:	LNUCADO	2
Incident Ke Incident Er Incident C: Incident C: Fire Informa Status: Fine Summary WAI 11:03.01	pystroke: 01/2 http: 01/2 ispatch: 01/2 closed: 01/2 tion  DSP 11:03.43	1/2009 11:03:0 1/2009 11:03:4 1/2009 11:43:4 Contains	54 D1 13 13 17 Sd;	THRECHT MATLSON	Controlled:	LNUCADO	2
Incident Ke Incident Er Incident D: Incident C: Fire Informa Status: Fine Summary WAI 11:63.01 Unit Status	pystroke: 01/2 http: 01/2 ispatch: 01/2 closed: 01/2 tion  DSP 11:03.43	1/2009 11:03:0 1/2009 11:03:4 1/2009 11:43:4 Contains	54 D1 13 13 17 Sd;	THRECHT MATLSON	Controlled:	LNUCADO	2
Incident Ke Incident E: Incident C: Incident C: Fire Xnforma Status: Fime Supmary WAI 11:03.01 Unit Status	pystroke: 01/2 try: 01/2 ispatch: 01/2 losed: 01/2 tion  DSP 11:03.43 Petaile	1/2009 11:03:0 1/2009 11:03:4 1/2009 11:43:4  Contains  ENR 11:05.46	54 D1 13 13 17 Sd;	THRECHT MATLSON	Controlled:	LNUCADO	2
Incident Ke Incident El Incident Cl Incident Cl Fire Informa Status: Time Summary WAI 11:GJ.01 Unit Status DSP	pystroke: 01/2 ptry: 01/2 ptry: 01/2 losed: 01/2 tion  DSP 11:03.43 Details	1/2009 11:03:0 1/2009 11:03:4 1/2009 11:43:4  Contains  ENR 11:05.46	54 D1 13 13 17 Sd;	THRECHT MATLSON	Controlled:	LNUCADO	2
Incident Ke Incident E: Incident C: Incident C: Five Informa Status: Time Summary MAI 11:03.01 [Onit Status B1408 DSP 11:03:43	pystroke: 01/2 ptry: 01/2 ptry: 01/2 losed: 01/2 tion  DSP 11:03.43 Details	1/2009 11:03:0 1/2009 11:03:4 1/2009 11:43:4  Contains  ENR 11:05.46	54 D1 13 13 17 Sd;	THRECHT MATLSON	Controlled:	LNUCADO	2
Incident Ke Incident D. Incident D. Incident C. Fire Informa Status: Fine Summary WAI 11:03.01 Dult Status B1408 DSP 11:03:43	DSP 11:05:46	1/2009 11:03:0 1/2009 11:03:0 1/2009 11:43:4  Contains  ENR 11:05.46  AIQ 11:22:19	54 D1 13 13 17 Sd;	THRECHT MATLSON	Controlled:	LNUCADO	2
Incident Ke Incident E: Incident C: Incident C: Fire Incident C: Fire Toforma Status: Fine Summary WAI 11:03.01 Unit Status BA408 DSP 11:03:43 E1470 DSP 11:03:43	### 201/2  ### 201/2	1/2009 11:03:0 1/2009 11:03:0 1/2009 11:43:4  Contains  ENR 11:05.46  AIQ 11:22:19	54 D1 13 13 17 Sd;	THRECHT MATLSON	Controlled:	LNUCADO	2
Incident Ke Incident D. Incident D. Incident C. Fire Informa Status: Fine Summary WAI 11:03.01 Dult Status 31400 DSP 11:03:43 E1470 DSP 11:03:43	DSP 11:05:46 ENR 11:06:13	1/2009 11:03:0 1/2009 11:03:0 1/2009 11:43:4  Contains  ENR 11:05.46  ATQ 11:22:19	0 NS 11:17.11	THNECHT HOFILSON  ARC 12:43.28	Controlled:	LNUCADO	2
Incident Ke Incident E: Incident C: Incident C: Fire Incident C: Fire Toforma Status: Fine Summary WAI 11:03.01 Unit Status BA408 DSP 11:03:43 E1470 DSP 11:03:43	### 201/2  ### 201/2	1/2009 11:03:0 1/2009 11:03:4 1/2009 11:43:4  CORTAINS  ENR 11:05.46  ATQ 11:22:19  ATQ 11:14:32	01 13 13 147 17 17 18 18 18 18 18 18 18 18 18 18 18 18 18	TWNEGHT HMFLSON  ARC 12:43.28	Controlled:	LNUCADO	2




Incident Number: 09-CALMU 000445

Incident Name: SODA CANTON RD SCDA\_CANT

Event Number: 09000523

#### Detail Report-All Segments

Incident Re	marks:		<del></del>
01/21/2009	11:03:01	3 MILES FROM SILVERADO TRAIL, RIGHT HAND SIDE, LONG STRIAGHT LINE, LOOKS BUGE	TEMECHT
01/21/2009	12:06:49	NOT SODA CANTON ELEMENTARY	TENECHT
01/21/2009	31:23:12	NO SODA CANTON RESPONSE, 2 PAGES	TENECHT
01/21/2009	11:23:30	E25 REPORTS LEGAL CONTROL BURN	TRRECHT



Incident Number: 09-CALMU 000445

Incident Name: SODA CAMYON RD SODA\_CAMY

Event Number: 09000523

REC	01/21/2009 11:00:54	TENECHT	LNUCADG2
	, , , , , , , , , , , , , , , , , , , ,	2,000	Discount
LOCVER	01/21/2009 11:01:07	TKNECHT	LNUCAD02
ENTRY	01/21/2009 11:03:01	TKHECHT	LNUCAD02
DTFLW	01/21/2009 11:03:01	THNECHT	LNUCAD02
DETAILS TO			
SVGQ	01/21/2009 11:03:05		
	472.T[ENG3]#2, E1474.T[ENG3]#6, E1482.T[ENG3		1,
SUGDEF	NG3]#17, #1460.T[ENG3]#22, #1469.T[ENG3]#22, 01/21/2009 11:03:05	E1491.T(ENG3)#23	
SUGG	01/21/2009 11:03:05	****	
Primary: B	1421, VOL13(VOL)#1, E25.+(ENG1)#2, E1470.+X(	EHG3] #3	
DSP	01/21/2009 11:03:41	THYECKT	LNUCAD02
<none>&gt;</none>	SODA CANTON RD SODA_CANY		
Freqa	01/21/2009 11:03:41	TRABORT	1NUCADO2
	PA CO FIRE:5 Primary Tactical; NAPA CO TAC	Alternate Tactical: (none)	
PRIUNIT	01/21/2009 11:03:43	ткивсит	LNUCADO2
VOL13			
DZS	01/21/2009 11:03:43	TKNECHT	PMACYD05
	) E25 (ENG1) E1470 (ENG3) B1408 (BAT) JURIS	DICTION HUMBER \$CAMPA000119	
INCN	01/21/2009 11:03:43	TKNECRY	LNUCADO2
	on Number \$CAMPA000119 Created		
INCH	01/21/2009 11:03:43	TRHECHT	LNUCAD02
	r \$CALHUO00445 Created		
INCH	01/21/2009 11:03:43	TRHECET	LNUCADO2
	r \$0NE00045 Created		
TRNS	01/21/2009 11:03:45	TRHECHT	LNUCAD02
4/CMD			
INCOME NAPA CO TAI	01/21/2009 11:05:29	TINECHT	LMUCADO2
EHR	01/21/2009 11:05:46		
БИК 11408	~*/41/400% II:A3:48	TRUECHT	LHUCAD02
ziir	01/21/2009 11:06:13		
21478	ATITION TTING!TT	TKNECKT	THUCYD03
ENR	01/21/2009 11:06:13		
E25	Ve/ Re/ 2442 11.00.13	TRNECST	LNUCADO2
SUPP	01/21/2009 11:06:49	TRNECHT	LNUCADO2
	,,	THURST	TWOCKEOS
STATUSX	61/21/2009 11:06:44		
	Status timer expired after 5 MIN		
yid	01/21/2009 11:14:32	TKNECET	LNUCAD02
E1470		*********	mile Can VI
PRPHAME	01/21/2009 11:17:11	TRRECAT	THACAD05
<none>&gt;</none>	BERGUEREL, JUSTIN		
ON5	01/21/2009 11:17:11	TKNECHT	LNUCAD02
¥25			
Aio	01/21/2009 11:22:19	THNECHT	LNUCADO2
B1408	***		21.0010002
RTQ	01/21/2009 11:22:23	TRHECHT	ENUCADO2
E25			




Incident Number: 09-CALHU 000445

Incident Name: SODA CANTON RD SODA\_CANY

Event Number: 09000523

#### Detail Report-All Segments

ĀĪĢ	01/21/2009	11:23:27	PRILSON	LNUCADO 4
vol13				
SUPP	01/21/2009	11:23:30	TANECHT	LNUCADO2
Снис	01/21/2009	11:24:23	Trnecet	LNUCAD02
	3 ==> 1;Type: 3 3G: NPA ==> CHD;		AND ==> FIRE, FALSE ALARM/Rospid: 1	rwl5 ==>
CHRO	01/21/2009	11:24:53	TRHECHT	LIFUCADO2
Priority:	1 **> 5:Type: 7	TA ==> FCS:TypeDescr: FIRE, FALSE	ALARN DES FIRE SMORE CHECK Barnie	4- MTCC
==> FC36;1 XIQ	1 ==> 5;Type: R LOC DG: CHD ==> 01/21/2009	NPA;	ALARN ==> FIRE, SMOKE CHECK;Respic	4: MISC LHVCAD04
	.oc pa: CHD ==>	NPA: 11:43:28		
==> FC36;1 AIQ E25	01/21/2009	NPA: 11:43:28 11:43:28	MKILSON	ENUCADO4
==> FCS6;1 AIQ E25 AAC	01/21/2009 01/21/2009	NPA; 11:43:28 11:43:26 11:43:47	Mailson Mailson	LNUCADO4



Incident Number: 69-CALMU 001272

Incident Name: 500A Event Number: 09001517

Latitude: 38.411353 Longitude: -122.29553			·····		
Legal: 34_T07N_R0 UTM: 10 561504	4w_M	Agency: Jurisdiction: DPA Agency:	Canpa Canpa Canpa	Dispatch Eone: Battalion: Resp. Area: Atom:	9 1416 N19 N19
LEGAL 34	_T07%_R04W_M	0			·

	CAN MICHAEL & !	TARA		Caller Phone:	707-257-2923
Caller Loc: 2439 5	DDA CANYON RD			Call Source:	911
ncident Type/Response	Information				
Incident Type: #11	R, RESIDENTIA	4	Response Plan:	rsr3	
Dispatch Level: L			Response Level:	1	
ncident Date/Time Summ	ary				
Incident Call Rec.:	03/03/2009	5:22:29			
Incident Keystroke:	03/03/2009	5:22:31	Personnel ID	C	AD Workstation
Incident Entry:	03/03/2009	5:23:22	JHEAL		LHUCADO6
Incident Dispatch:	03/03/2009	5:23:47	Jueau.		LNUCADO6
	03/03/2009	6:53:47			

	Status:	tus: Contained:					
	Time Summary: WAI	DSF	ЕНЯ	сиз	AAC	cr2	
į	5:23.22	5:23.47	5:30.20	5:47,26	6:53.45	6:53.47	



Incident Number: 09-CALNU 001272

Incident Name: SODA Event Humber: 09001517

#### Detail Report-All Segments

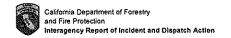
Unit Status Dei	ails					
1407						
DSP	PIG	•				
5:23:47	5:26:26	l				
1416		j				
DSP	ENR	ONS	RTQ	DIA I	ı	
5:25:44	5:30:20	5:47:26	6:17:29	6:40:04		
12		<u></u>			J	
DSP	EMR	Xos I	RTQ	AIG	ŀ	
5:23:47	5:30:20	5:57:48	6:17:29	6:34:12	ŀ	
1472					,	
DSP	ENR	l ons 1	RTQ	eno e	1 RTQ	Aig
5:23:46	5:30:20	6:05:37	6:11:01	6:14:04	6:17:29	6:31:16
:25					<b></b>	
DSP	XNR	l ons 1	RTQ	AIO	ł	
5:23:47	5:30:20	5:47:26	6:17:29	6:53:45		
RK12		<del></del>			3	
DSP	ZNR	RTQ	AIÇ	1		
5:37:24	5;37;46	5:56:34	6:06:02			
C15		t		,		
ENR	DSP	RTQ	AIQ	l		
5:46:52	5:46:52	6:12;25	6:19:18			
216				•		
DEP	ENR	ONS	RTQ	AIG	i	
5:48:16	5:48:16	6:05:30	6:12:34	6:19:18		
OL13		***************************************			,	
DSF	ACR	AIQ				
5:23:46	5:58:43	5:58;45				
orie		***************************************				
DSP	ACK	AIQ				
5:21:47	5:58:43	5:58:45				
T15	***************************************	••••••••••••••••••••••••••••••••••••••				
DSP	ACK	ENR	ONS	RTQ	ATO	l
5:34:56	5:42:31	5:48;06	6:05:42	6:12:13	6:38:40	
T16		······································		· · · · · · · · · · · · · · · · · · ·		•
DSP	AIQ	ł				
5:23:47	6:00:15	<b>[</b>				



Incident Number: 09-CALNU 001272

Incident Hame: 500A Event Humber: 09001517

Incident Re	marks;		
03/03/2009	5:28:12	HAPA CO TAC / WHITE 2 - TIMER STARTED AT DISPATCH	JNERL
03/03/2009	5:33:30	51416 - HAVE TRK 12 HOVE UP TO OAK RHOLL ADD ADTS WE	JWEAL
3/03/2009	5:36:21	PGE STARTED	JHEAL
03/03/2009	5:39:01	AMBL STARTED CODE 2	JHEAL
03/03/2009	5:45:40	CPT13 RSF TO HAFA STATION	JHEAL
03/03/2009	5:46:43	E12 E1472 STAGING AT GATE	JUZAL
03/03/2009	5:49:35	B1416 - Nothing Shoning LG Lingle Family RES have all stage at 500A Canion with 1472 and the trk	JHEAL
03/03/2009	5:57:28	Bi416 - NO CHANGE LIGHT SHORE IN RES - STILL INVEST - RELEASE TRK12 AND HOLD SUPP 13 AND 2ND WY AT MAPA	Jneal
03/03/2009	5:58;37	E12 AOS	JWEAL
03/03/2009	5:59:03	MED 28 STAGING AT SODA CANYON	JHEAL
03/03/2009	5:59:55	20 MIN TIMER	JNEAL
03/03/2009	6:14:02	B1416 - NO CHANGE SMELL DISSAPATING STAGE E12 AT SODA AND TRAIL AND 1472 REMAIN AT STAGING	JHEAL
03/03/2009	6:19:39	B1416 - NOTHING FOUND ALL UNITS RELEASED RETURNING	JNEAL,



Incident Number: 09-CALNU 001272

Incident Name: SODA Event Humber: 09001517

#### **Detail Report-All Segments**

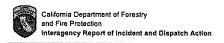
REC 03/03/2009 5:22:29	JNEAL	LNUCADO6
LOCVER 03/03/2009 5:22:41	Jneal,	LNUCADOS
ENTRY 03/03/2009 5:23:22	JHEAL	LNUCADO6
sugg 03/03/2009 5:23:25		
Alternate: E27.+[ENG1]#5, E26.+{ENG1]#6		
BUGDEF 03/03/2009 5:23:25		
Level 1, 1 CoverBC - B1416, Level 1, Path: G I PRV, Path: G	1 NCFM. Path: 6 1 TRN	
SUGQ 03/03/2009 5:23:25	*	
Nearby: E1470.ET(ENG3)86, E1474.T[ENG3]86, E1482.T[ENG3]86,	WT20.XT[W/T11#6. E1454.T[ERG3]#11.	
E1459.T[ENG3]#17, E1493.XT[ENG3]#17, E1460.T[ENG3]#22, E1466		
SUGG 03/03/2009 5:23:25	<del></del>	
Primary: VOL13(VOL)#1, E1472.+[ENG3]#2, E25.+[ENG1]#2, WT16	W/T1]#2, E12.+[ENG1]#3, B1407[BAT]	16,
VOL16(VOL)#7		
PRECA 03/03/2009 5:23:45	JEAL	LNUCADOS
Command: NAPA CO FIRE: 5 Frimary Tactical: NAPA CO TAC Alter:	ate Tactical:WHITE 2	
DSP 03/03/2009 5:23:45	JHEAL	LNUCADU 6
<none>&gt; SCDA CANTON RD SODA_CANY</none>		
PRIUNIT 03/03/2009 5:23:47	JNEAL	LNUCADO6
VOL13		
DSP 03/03/2009 5:23:47	Jneal	LHUCADO6
VOLUS (VOL) E1472 (ENGS) E25 (ENGS) WILG (M/TS) E12 (ENGS) S	1407 (BAT) VOL16 (VOL) JURISDICTIO	ON
NUMBER \$CANPAGGG363		
INCH 03/03/2509 5:23:47	JNEAL	LNUCADO6
Site Number \$CALNUO01272 Created		
INCH 03/03/2009 5:23:47	Jneal.	LNUCADO6
Fire Number \$0ME00098 Created		
INCH 03/03/2009 5:23:47	Jreal	LNUCADO6
Juriadiction Number \$CANPA000363 Created		
TRNS 03/03/2009 5:23:50	JREAL	LNUCADO6
o/cxo		
FREQA 53/03/2009 5:25:43	JHEAL	LNUCADOS
Command: NAPA CO FIRE:5 Primary Tactical: NAPA CO TAC Altere	rate Tactical: WHITE 2	
DSP 03/03/2009 5:25:44	JASHE	LNUCADO6
B1416 (BAT)		
AIQ 03/03/2009 5:26:26	JHEAL	LNUCAD06
B1407		
CHHG 03/03/2009 5:28:12	JNEAL	LINCADO 6
Remarks Entered;LOC DG: NFR **> CMD;		
STATUSX 03/03/2009 5:28:49		
Unit El2 Status timer expired after 5 MIN		
STATUSK 03/03/2009 5:28:50		
Unit 225 Status timer expired after 5 MIN		
STATUSX 03/03/2009 5:28:50		
Unit E1472 Status timer expired after 5 MIN		
STATUSK 03/03/2009 5:28:51		
Unit VOLIS Status times expired after 5 MIN		
ETATUSX 03/03/2009 5:28:51		
Unit Vollé Status timer expired after 5 MIN		
STATUSK 03/03/2009 5:28:51		
Unit WT15 Status timer expired after 5 MTR		
ENG 03/03/2009 5:30:20	Jeerl.	TRACTOR
21472		



Incident Number: 09-CALMU 001272

Incident Name: 50DA Event Number: 09801517


enr E25	03/03/2009	5:39:20	JNEAL	LNUCADO 6
NR.	03/03/2009	5:30:20	Jneal	THUCADOS
11416	40,40,200	3.331.23		Milocaboo
HR.	03/03/2009	5:30:20	JHEAL	LNUCADO 6
212	,,			22.043.000
RNG	03/03/2009	5:33:30	Jneal,	£xrucado6
teroarks Ent	ered:Loc bo: c	MD ==> NPA;		
SUGDER	03/03/2009	5;34:42	Jneal	LHUCADOS
SUGG Primary: WT	03/03/2009	5:34:42	JREAL	LWCAD06
FREQA	03/03/2009	5.34.55	JNEAL	LNUCADO6
-		rimary Tactical: NAPA CO TAC Alt		Director
DSP	03/03/2009		JIPAL	LNUCADO6
WT15 (W/T1)				
CHNG	03/03/2009	5:36:21	JREAL	LNUCADO 6
Romarks Ent				
PREÇA	03/03/2009	5:37:24	JREAL	LHUCADO6
-		rimary Tactical: NAPA CO TAC Alt		**************
DSP	03/03/2009		JNŽAI,	LNUCADOS
TRK12 (TRK2				
enr	03/03/2009	S:37;46	JNEAL	LNUCADO 6
TRK12				
CRNG	03/03/2009	5:39:01	THEAL	LNUCADO6
Romarks Ent	ered;			
STATUSX	03/03/2009	5:39:55		
	03/03/2009 tatus timer ex			
Unit WT15 S		5:39:55 pired after 5 HIN 5:41:31	JNEAL	LHUCADO 6
Unit WT15 S	tatus timer ex	pired after 5 HIN	JNEAL	THACAD06
Unit WT15 s ACR WT15	tatus timer ex	pired after 5 HIN	JNEAL JNEAL	LNUCADO6
STATUSX Unit WI15 S ACK WI15 CHNG Remarks Ent	03/03/2009 03/03/2009	pired after 5 HIN 5:41:31		
Unit WT15 S ACK WT15 CHNG	03/03/2009 03/03/2009	pired after 5 HIN 5:41:31		
Unit WT15 S ACK WT15 CHNG Remarks Ent	03/03/2009 03/03/2009 03/03/2009 ored; 03/03/2009	pired after 5 HIN 5:41:31 5:45:40	JNEAL	LNUCADOS
Unit WT15 S ACK WT15 CHNG Remarks Ent CHNG Remarks Ent	03/03/2009 03/03/2009 03/03/2009 ored; 03/03/2009	pired after 5 HIN 5:41:31 5:45:40	JNEAL	LNUCADOS
Unit WT15 S ACK WT15 CHNG Remarks Ent CHNG Remarks Ent FREQA	03/03/2009 03/03/2009 03/03/2009 ered; 03/03/2009 ered; 03/03/2009	pired after 5 HIN 5:41:31 5:45:40 5:46:43 5:46:51	JPEAL JPEAL JPEAL	LNUCADOS
Unit WT15 s ACK WT15 CHNG Remarks Ent CHNG Remarks Ent FREQA Command: HAP	03/03/2009 03/03/2009 03/03/2009 ered; 03/03/2009 ered; 03/03/2009	pired after 5 HIN 5:41:31 5:45:40 5:46:43 5:46:51 *rimary Tactical:NAFA CO TAC Alt	JPEAL JPEAL JPEAL	LNUCADOS
Unit WT15 2 ACK WT15 CHNG Remarks Ent CHNG Remarks Ent FREQA	03/03/2009 03/03/2009 03/03/2009 ored; 03/03/2009 ored; 03/03/2009	pired after 5 HIN 5:41:31 5:45:40 5:46:43 5:46:51 *rimary Tactical:NAFA CO TAC Alt	JMEAL JMEAL JMEAL JMEAL JMEAL	LNUCADOS  LNUCADOS
Unit WT15 s ACK WT15 CHMG Remarks Ent CHMG Remarks Ent FREQA Command: HAF DE VC15 (CHF)	03/03/2009 03/03/2009 03/03/2009 ored; 03/03/2009 ored; 03/03/2009	pired after 5 HIN 5:41:31 5:45:40 5:46:43 5:46:51 *rimary Tactical:NAFA CO TAC Alt	JMEAL JMEAL JMEAL JMEAL JMEAL	LNUCADOS  LNUCADOS
Unit WT15 S ACK WT15 CHMG Remarks Ent CHMG Remarks Ent FREQA Command: HAP DE VC15 (CRF) FREPHANCE	03/03/2009 03/03/2009 ered; 03/03/2009 ered; 03/03/2009 A CO FIRE: 5 3 03/03/2009	pired after 5 HIN 5:41:31 5:45:40 5:46:43 5:46:51 **Imary Tactical:HAFR CO TAC Alt 5:46:52	JMEAL  JMEAL  JMEAL  LOURAND TACTICAL: WHITE 2  JMEAL	LNUCADOS  LNUCADOS  LNUCADOS  LNUCADOS
Unit WT15 s ACK WT15 CHMG Remarks Ent CHMG Remarks Ent FREQA Command: MAF DE VC15 (CHF) FREMARE <none>&gt;</none>	03/03/2009 03/03/2009 03/03/2009 ered; 03/03/2009 ored; 03/03/2009 A CO FIRE:5 03/03/2009 PARKES, MIKE	pired after 5 HIN 5:41:31 5:45:40 5:46:43 5:46:51 **timary Tactical:NAFA CO TAC Alt 5:46:52 5:47:26	JMEAL JMEAL JMEAL JMEAL JMEAL JMEAL JMEAL	LHUCADOS  LHUCADOS  LHUCADOS  LHUCADOS
Unit W115 3 ACK WT15 CHMG Remarks Ent CHMG Remarks Ent FREQA Command: HAF DE VC15 (CRF) FREARME <none> OMS</none>	03/03/2009 03/03/2009 03/03/2009 03/03/2009 03/03/2009 03/03/2009 03/03/2009	pired after 5 HIN 5:41:31 5:45:40 5:46:43 5:46:51 **Imary Tactical:HAFR CO TAC Alt 5:46:52	JMEAL  JMEAL  JMEAL  LOURAND TACTICAL: WHITE 2  JMEAL	LNUCADOS  LNUCADOS  LNUCADOS  LNUCADOS
Unit WT15 3 ACR WT15 CHNG Remarks Ent CHNG Remarks Ent FREQA Command: HAR DE VC15 (CHF) FREMARE CHOMO> GNS B1416	03/03/2009 03/03/2009 03/03/2009 ered; 03/03/2009 ored; 03/03/2009 A CO FIRE:5 03/03/2009 PARKES, MIKE	pired after 5 HIN 5:41:31 5:45:40 5:46:43 5:46:51 **timary Tactical:NAFA CO TAC Alt 5:46:52 5:47:26	JMEAL JMEAL JMEAL JMEAL JMEAL JMEAL JMEAL	LHUCADOS  LHUCADOS  LHUCADOS  LHUCADOS
Unit W115 a ACK W715 CHNO Remarks Ent CHNO CHNO CHNO COMMAND HAP DE VC15 (CHF) FREPHAME CNOMES> ONS B1416 ONS	03/03/2009 03/03/2009 03/03/2009 03/03/2009 05/03/2009 A CO FIRE: 5 03/03/2009 03/03/2009 PARKE, MIKE 03/03/2009	pired after 5 HIN 5:41:31 5:45:40 5:46:43 5:46:51 **Index Tactical:HAFR CO TAC Alt 5:46:52 5:47:26	JMEAL  JMEAL  JMEAL  JMEAL  JMEAL  JMEAL  JMEAL	LNUCADOS  LNUCADOS  LNUCADOS  LNUCADOS  LNUCADOS
Unit WT15 S ACR WT15 CHNG Remarks Ent CHNG Remarks Ent FREQA Command: HAF DR VC15 (CHF) FREMAVE CNOBES> ONS B1416 ONS E25	03/03/2009 03/03/2009 03/03/2009 03/03/2009 03/03/2009 A CO FIRE: 5 3 03/03/2009 PARKE, MIKE 03/03/2009	pired after 5 HIN 5:41:31 5:45:40 5:46:43 5:46:51 **Inner Tactical:HAFA CO TAC Alt 5:46:52 5:47:26 5:47:26	JMEAL  JMEAL  JMEAL  JMEAL  JMEAL  JMEAL  JMEAL  JMEAL	LNUCADOS  LNUCADOS  LNUCADOS  LNUCADOS  LNUCADOS  LNUCADOS
Unit WT15 S ACK WT15 CHRG Remarks Ent CHRO COMMAND: ENT FREDA COMMAND: HAF FREDAVE CNOND>> ONS B1416 ONS E25 ENR	03/03/2009 03/03/2009 03/03/2009 03/03/2009 05/03/2009 A CO FIRE: 5 03/03/2009 03/03/2009 PARKE, MIKE 03/03/2009	pired after 5 HIN 5:41:31 5:45:40 5:46:43 5:46:51 **Index Tactical:HAFR CO TAC Alt 5:46:52 5:47:26	JMEAL  JMEAL  JMEAL  JMEAL  JMEAL  JMEAL  JMEAL	LNUCADOS  LNUCADOS  LNUCADOS  LNUCADOS  LNUCADOS
UNIT WIIS A ACK WITIS ACK WITIS CHNG Remarks Ent FREOX COMMAND FREOX COMMAND VIIS FRENAUE CONS B1416 ONS B255 B1416 ONS B256 ENR WIIS	03/03/2009 03/03/2009 03/03/2009 03/03/2009 03/03/2009 03/03/2009 03/03/2009 03/03/2009 03/03/2009 03/03/2009	pired after 5 HIN 5:41:31 5:45:40 5:46:43 5:46:51 **Interpretation of the first of	JMEAL	LMUCADOS  LMUCADOS  LMUCADOS  LMUCADOS  LMUCADOS  LMUCADOS  LMUCADOS  LMUCADOS
Unit WT15 3 ACK WT15 CHEG Remarks Ent CHHO Remarks Ent FREQA Command: HAF DE VC15 (CHF) FREHAME CHOND> ONS B1416 ONS E25 ENR WT15 FREGA	03/03/2009 03/03/2009 03/03/2009 0504; 03/03/2009 0504; 03/03/2009 03/03/2009 03/03/2009 03/03/2009 03/03/2009	pired after 5 HIN 5:41:31 5:45:40 5:46:43 5:46:51 5:46:52 5:47:26 5:47:26 5:47:26 5:49:26	JMEAL	LNUCADOS  LNUCADOS  LNUCADOS  LNUCADOS  LNUCADOS  LNUCADOS
UNIT WITS A ACK WITIS CHNG Remarks Ent FREMAR COMMAN HAP ENT ENT ENT ENT ENT ENT ENT ENT ENT COMMAN ENT ENT ENT ENT ENT COMMAN ENT ENT ENT ENT ENT ENT ENT ENT ENT EN	03/03/2009 03/03/2009 03/03/2009 05/03/2009 05/03/2009 05/03/2009 03/03/2009 03/03/2009 03/03/2009 03/03/2009 03/03/2009	pired after 5 HIN 5:41:31 5:45:40 5:46:43 5:46:51 5:46:52 5:47:26 5:47:26 5:47:26 5:48:06 5:48:15 brimary Tactical:HAFA CO TAC Alt	JMEAL	LNUCADOS  LNUCADOS  LNUCADOS  LNUCADOS  LNUCADOS  LNUCADOS  LNUCADOS  LNUCADOS
UNIT WIIS A ACK WITIS A WITIS CHING Remarks Ent CHING Remarks Ent FREQA Command: WAR FREQA Command: WAR FREQA Command: WAR FREQA COMMAND EXECUTE FREMANDE EXECUTE EXECUTE FREMANDE EXECUTE	03/03/2009  03/03/2009  03/03/2009  03/03/2009  03/03/2009  03/03/2009  03/03/2009  03/03/2009  03/03/2009  03/03/2009  03/03/2009  03/03/2009  03/03/2009  03/03/2009	pired after 5 HIN 5:41:31 5:45:40 5:46:43 5:46:51 5:46:52 5:47:26 5:47:26 5:47:26 5:48:06 5:48:15 brimary Tactical:HAFA CO TAC Alt	JMEAL	LMUCADOS  LMUCADOS  LMUCADOS  LMUCADOS  LMUCADOS  LMUCADOS  LMUCADOS  LMUCADOS
Unit WT15 3 ACK WT15 CHEG Remarks Ent CHHO Remarks Ent FREQA Command: HAF DE VC15 (CHF) FREHAME CHOND> ONS B1416 ONS E25 ENR WT15 FREGA	03/03/2009 03/03/2009 03/03/2009 0504; 03/03/2009 0504; 03/03/2009 03/03/2009 03/03/2009 03/03/2009 03/03/2009 03/03/2009 03/03/2009	pired after 5 HIN 5:41:31 5:45:40 5:46:43 5:46:51 5:46:52 5:47:26 5:47:26 5:47:26 5:48:06 5:48:15 5:48:15	JMEAL	LHUCADOS
Unit WT15 3 ACK WT15 CHMG Remarks Ent CHMG Remarks Ent FREOA Command:WAF DF VC15 (CHF) FRFNAVE <nono>&gt; ONS B1416 ONS E25 ENR WT15 FREOA Command:WAF DE VC216 (CHF) CONS DE VC216 (CHF)</nono>	03/03/2009 03/03/2009 03/03/2009 05/03/03/2009 05/03/2009 03/03/2009 03/03/2009 03/03/2009 03/03/2009 03/03/2009 03/03/2009 03/03/2009 03/03/2009 03/03/2009	pired after 5 HIN 5:41:31 5:45:40 5:46:43 5:46:51 5:46:52 5:47:26 5:47:26 5:47:26 5:48:06 5:48:15 brimary Tactical:HAFA CO TAC Alt	JMEAL	LNUCADOS  LNUCADOS  LNUCADOS  LNUCADOS  LNUCADOS  LNUCADOS  LNUCADOS  LNUCADOS
Unit W15 s ACK WF15 CHNG Remarks Ent FAPPARE WC15 (CHR) FAPPARE WC15 CHNG REMARKS FAPPARE WC216 (CHR) DR VC216 (CHR)	03/03/2009 03/03/2009 03/03/2009 05/03/03/2009 05/03/2009 03/03/2009 03/03/2009 03/03/2009 03/03/2009 03/03/2009 03/03/2009 03/03/2009 03/03/2009 03/03/2009	pired after 5 HIN 5:41:31 5:45:40 5:46:43 5:46:43 5:46:51 5:46:52 5:47:26 5:47:26 5:47:26 5:48:06 5:48:15 **Indary Tactical: WAPA CO TAC Alt 5:48:15 **Indary Tactical: WAPA CO TAC Alt 5:48:15	JMEAL	LHUCADOS
Unit W115 s ACK WF115 CHNG Remarks Ent CHNG Remarks Ent CEHO Remarks Ent CEHO FAEQA Command:WAF DE VC15 (CHF) FAFFHANG COMPA> GNS BA416 OUS E25 ENR WF115 FFEQA Command:HAF DE VC216 (CHF) COMMANDE VC216 (CHF) COMMANDE COMMAND COMMANDE COMMAND C	03/03/2009 03/03/2009 03/03/2009 0504; 03/03/2009 0504; 03/03/2009 03/03/2009 03/03/2009 03/03/2009 03/03/2009 03/03/2009 03/03/2009 03/03/2009 03/03/2009 03/03/2009 03/03/2009 03/03/2009	pired after 5 HIN 5:41:31 5:45:40 5:46:43 5:46:43 5:46:51 5:46:52 5:47:26 5:47:26 5:47:26 5:48:06 5:48:15 **Indary Tactical: WAPA CO TAC Alt 5:48:15 **Indary Tactical: WAPA CO TAC Alt 5:48:15	JNEAL	LHUCADOS
UNIT WITS A ACK WITTS A ACK WITTS A WITTS CHNG Remarks Ent CHNG Remarks Ent FREQA Command: WAP FREQA Command: WAP FREQA Command: WAP FREMARE CORP FREMARE E1416 ONS E25 ENR WITTS FREGA Command: MAP DE VC216 (CHF) FREMARE COMMAND: MAP DE REMARE DE REMARE REMARE DE REM	03/03/2009 03/03/2009 03/03/2009 0504; 03/03/2009 0504; 03/03/2009 03/03/2009 03/03/2009 03/03/2009 03/03/2009 03/03/2009 03/03/2009 03/03/2009 03/03/2009 03/03/2009 03/03/2009 03/03/2009	pired after 5 HIN 5:41:31 5:45:40 5:46:43 5:46:51 5:46:51 5:46:52 5:47:26 5:47:26 5:47:26 5:48:16 5:48:16 5:48:16 5:48:16 5:48:16 5:48:16	JNEAL	LHUCADOS  LHUCADOS



Incident Name: SODA Event Number: 09001517

#### Detail Report-All Segments

RTQ	03/03/2009	5:56:34	JNEAL	LNUCADO6
TRK12				
CRING	03/03/2009	5:57:28	Jucal	LNUCADO6
Remarks Ento:				
AOS	03/03/2009	5:57:48	JPEAL,	LNUCADOS
E12				
CHIG	03/03/2009	5:58:37	JNEAL	LATUCADO6
Romarks Enter				
ACK	03/03/2009	5:58:43	JHEAL	LNUCADO 6
VOL16				
ACK	03/03/2009	5:58:43	jheau	LNUCADO6
VOL13				
AIQ	03/03/2009	5:58:45	JHEAL	THUCKDOR
A0213 A0219				
CHNG	03/03/2009	5;59:03	JNEAL	LNUCADO6
Remarks Enter	red;			
CHING	03/03/2009	5:59:55	JHEAL	LNUCADO6
Romarks Ente:	red;			
AIQ	03/03/2009	6:00:15	Jneal,	LNUCADO6
WT16				
STATUEX	03/03/2009	6:00:21		i
Unit E1472 S	tatus timor o	spired after 30 MIN		i
ONS	03/03/2009	6:05;30	Jneat,	LNUCADO6
VC216				
ONS	03/03/2009	6:05:37	THEAL	LNUCAD06
E1472				
ONS	03/03/2009	6:05:42	JHEAL	LNUCADOS
WT15				
AZQ	03/03/2009	6;96;92	JNEAL	LNUCADOS
TRK12				
RTQ	03/03/2009	6:11:01	JHEAL,	LNFUCADO6
E1472				
RTQ	03/03/2009	6;12;13	JNEAL	LATUCADOS
WT15				
RTQ	03/03/2009	6:12:25	JUEAL	LNUCADO6
VC15				
RTQ	03/03/2009	6:12:34	JNEAL	LNUCADO6
VC216				
CENG	03/03/2009	5;14;02	Jezal	LHUCADO6
Remarks Ente:				
ONS	03/03/2009	6:14:04	Jneat,	LHUCADO6
E1472				
RTQ	03/03/2009	6:17:29	JNEAL	LNUCADOS
E1472			·· <del>·</del>	
ATQ	03/03/2009	6:17:29	JNEAL	LHUCADO 6
<b>E25</b>				
RTQ	03/03/2009	6;17;29	JNEAL	LHUCADO6
B1416				
RTQ	03/03/2009	6:17;29	JHEAL	LNUCADO6
X12	•			
ATO	03/03/2009	6:19:18	JNEAL	LHUCAD06
VC15 VC216			on which	But of Man of
CHNO	05/03/2009	6;19;39	JHERL	ENUCADO6
Remarks Enter				
AIO	03/03/2009	6;31;16	JNEAL	LHUCADO6
E1472				
				······



Incident Number: 09-CALNU 001272

Incident Wame: 50DA Event Number: 09001517

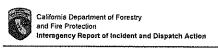
AIQ	03/03/2009	6:36:12	JYEAL	LNUCADO6
E12				
FRPHAME	03/03/2009	6:34:35	JNEAL	1AVUCADO6
PARKES, HI	KE> BANKS			
AIQ	03/03/2009	6:38:40	jnerl	LHUCADOS
HT15				
AIQ	03/03/2009	6:40:04	JNEAL	LNUCADO6
B1416				
STATUSX	03/03/2009	6:47:33	<del></del>	
Unit 225 5	tatus timer exp	ired after 30 MIN		
	03/03/2009	6:53;41	JNEAL	LMJCAD06
		6:53;41	JNEAL	LRUCADO6
FRPNAME HAWKS> 1		6:53:41	Jneal Jneal	LNUCADOS
Frename Hawrs> ' Aig	Woessner			
PRPHAME	Woessner			
Franks> ' Aiq E25	WOESSNER 03/03/2009	6:53:45	JHEAL,	LNUCADO 6



Incident Name: soba Event Number: 09008547

### Detail Report-All Segments

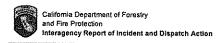
Location:	2929 SODA CANYON	-	ĸ		Apartment:	
Lo Cross:	1000 BLK CHIMIET			Hi Cross:	OLD FOSS VALLEY PD	
City:	SODA_CANYO	County:	napa	Map Page:	409_F2	
Loc Com:						
Latitude:	38.428594		Agency:	самра	Dispatch Zone:	9
Longitude:	-122.302266		Jurisdiction:	CANPA	Battalion:	1416
Legal:	28_T07N_R04H_M		DPA Agency:	CALNU	Resp. Area:	H26
UTM:	10 560901 4253600				Atom:	N26
Legal	29_707%_R	เจสต์ไห	o			
	rty Information					
					Caller Phone: 707-25	5-7212
Caller Name Caller Loc:	2929 30DA CANY				Caller Phone: 707-25 Call Source: 911	5-7212
Caller Loc:						5-7212
Caller Loc:	2929 SODA CANYO e/Response Informat	lon	Re-	sponse Pian:		5-7212
Caller Loc: acident Type Incident Ty	2929 SODA CANTO e/Response Informat /pe: FIRE, WILDI	lon		sponse Pian:	Call Source: 911	5-7212
Caller Loc: ncident Type Incident Ty Dispatch Le	2929 SODA CANTO e/Response Informat /pe: FIRE, WILDI	lon		•	Call Source: 911	5-7212
Caller Loc: prident Type Incident Ty Dispatch Le ncident Date	2929 SODA CANY n/Rosponse Informat rpe: FIRL, WILDI svel: B n/Time Summary	LAND	Res	•	Call Source: 911	5-7212
Cailer Lec: ncident Type Incident Ty Dispatch Le ncident Date Incident Ca	2929 SODA CANY.  a/Response Informat  /pe: FIRE, WILDI  svel: B  e/Time Summary  111 Rec.: 09/30/	ion LAMD 2009 15:38:30	. Rec	•	Call Source: 911	
Caller Loc: ncident Type Incident Ty Dispatch Le	2929 SODA CANY.  n/Rosponse Informat  /pe: FIRL, WILDI  nvel: B  n/Time Summary  111 Rec.: 09/30/  nystroke: 09/30/	10n LAMD 2009 15:38:30 2009 15:58:30		sponse Level:	Call Source: 911 FML6 1	station
Cailor Loc: Beident Type Incident Ty Dispatch Le neident Date Incident Ca Incident Ke	2929 SODA CANYA e/Response Informat  pe: FIRL, WYLDI  svel: B e/Time Summary  111 Rec.: 09/30/ systroke: 09/30/  stry: 09/30/	10n LAMD 2009 15:38:30 2009 15:58:30	Res	Sponse Level: Personnel ID	Call Source: 911 FML6 1. CAD Nork:	station
Cailor Loc: Beident Type Incident Ty Dispatch Le neident Date Incident Ca Incident Ke Incident En	2929 SODA CANYO  #/Response Informat  #/PE: FIRE, WILDI  #/Tibe Summary  #/II Rec.: 09/30/  #/yarroke: 09/30/  #/try: 09/30/  ispatch: 09/30/	2009 15:38:30 2009 15:38:30 2009 15:39:20	Re	Personnel ID	Call Source: 911 FML6 2 CAD Work: LNUCA	station
Caller Loc: ncident Type Incident Ty Dispatch Le ncident Pate Incident Ca Incident Ke Incident Di Incident Ci Incident Ci	2929 SODA CANYO  ### /### /#### /#### /###############	2009 15:38:30 2009 15:38:30 2009 15:39:20 2009 15:41:41	Re	Personnel ID	Call Source: 911 FML6 2 CAD Work: LNUCA	station
Caller Loc: ncident Type Incident Ty Dispatch Le Incident Pate Incident Ca Incident Ke Incident Di Incident Ci Incident Ci	2929 SODA CANYO  ### /### /#### /#### /###############	2009 15:38:30 2009 15:38:30 2009 15:39:20 2009 15:41:41	Res	Personnel ID YENGELBE	Call Source: 911 FML6 2 CAD Work: LNUCA	station
Caller Loc: ncident Type Incident Type Dispatch Le ncident Date Incident Ca Incident Ke Incident Ci	2929 SODA CANYO  ### /### /#### /#### /###############	2009 15:38:30 2009 15:38:30 2009 15:39:20 2009 15:41:41 2009 18:09:10	Res	Personnel ID YENGELBE	CALL SOURCE: 911 FML6 1 CAD WORK LINUCA	station
Caller Loc: Incident Type Incident Type Incident Type Incident Date Incident Called Called Incident Called Inc	2929 SODA CANYO  ### /### /#### /#### /###############	2009 15:38:30 2009 15:38:30 2009 15:39:20 2009 15:41:41 2009 18:09:10	Res	Personnel ID YENGELBE	CALL SOURCE: 911 FML6 1 CAD WORK LINUCA	station



Incident Number: 09-CALNU 007299

Incident Name: SODA Event Number: 09008547

Dar	15:41:41							
DSF	DSF   15:41:41   15:15:144   16:01:24   16:03:21   16:18:54	Unit Status De	tails					
DSP	DDIP	DSP						
10:41:41	15:41:41	31421	3			<u> </u>	J	
DSP	15:41:41							
15:41:41	15:41:42	2104						
DBF	DBF							
15:41:41	15:41:41							
DSF	DSF							
15:41:41	15:41:41	01442	1			ı		
DSP 15:41:41 15:42:57  DELA DEF AIQ 15:41:41 15:42:57  DATE AIQ 15:41:41 15:42:57  DATE AIQ 15:41:41 15:46:29 16:06:18 16:29:57  DATE AIQ 16:08:18 16:08:18  DATE AIQ 16:08:18 16:08:18  DATE AIQ 16:09:03  DATE AIQ 16:09:03  DATE AIQ 16:09:03  DATE AIQ 16:09:03  DATE AIQ 16:08:18	DSP					AIQ 16:25:16		
15:41:41	DEL4  DESP ATQ 15:41:41 25:42:57  E1454  DESP 15:42:41 15:46:29 16:06:38 16:29:57  E1470  DEF ENR AND AND 16:08:18  E1470  DEF ENR AND AND 16:08:18  E1479  DEF ENR AND AND 16:39 16:08:18  E1479  DEF ENR AND AND 16:35:23  E1482  DEF ENR AND AND 16:41:04  E15:41:41 15:46:04 15:59:05 17:51:02 18:09:03  E216  ENR DEP AND AND AND 16:07:09 16:31:31  E225  DEP ENR ONE AND AND AND AND AND AND 15:49:01 16:07:09 16:31:31  E216  ENR DEP ENR ONE AND AND AND AND AND AND AND AND AND 15:49:01 15:49:01 16:07:09 16:31:31  E216  ENR DEP ENR ONE AND	DEL1				······································	,	
DSF   LST   LST	DSF   15:41:41   25:42:57		A10 15:42:57					
15:41:41	15:41:41	DEL4						
DEF   15:42:41   15:46:29   16:06:30   16:29:57	DSF   ENR   15:46:29   16:06:38   16:29:57     E1470							
15:42:41	15:42:41	E1454	•					
DRF   ENR	DSF   ENR   15:46:17   16:06:19   16:08:18							
15:41:41	15:41:41	E1470				•		
DEF 15:41:41 15:45:44 16:06:30 16:35:23 14:92	DSP ENR RTQ AIQ 16:35:23   E1482   E14							
15:41:41	15:41:41	21479				•		
DSF ENR RTQ ATQ 15:41:41 15:47:12 15:05:35 16:41:04    13:493  DSF ENR ONS RTQ ATQ ATQ 15:09:03    15:41:41 15:46:04 15:59:05 17:51:02 18:09:03    12:16  ENR DSP RTQ ATQ ATQ ATQ ATQ 15:49:01 15:49:01 16:07:09 16:31:31    12:5  DSF ENR ONS AOS RTQ ATQ ATQ ATQ ATQ ATQ ATQ ATQ ATQ ATQ A	DSF 15:41:41 15:47:12 16:05:36 16:41:04  E1493  DSF ENR ONS RTQ ATQ 15:09:03 17:51:02 16:09:03  E216  ENR DAF RTQ ATQ 16:09:03  E216  ENR DAF RTQ ATQ 16:09:03  E216  ENR DAF RTQ ATQ 16:31:31  E25  DSF ENR ONS RTQ ATQ 16:54:54 27:11:06  EXR ONS AOS RTQ ATQ 15:49:01 16:07:09 16:31:31							
15:41:41	15:41:41	11492				f		
DSF	DSF 15:41:41 15:46:04 15:59:05 17:51:02 10:09:03							
15:41:41	15:41:41	E1493				!		
ENTR DSP RTQ AIQ 15:49:01 15:49:01 16:07:09 16:31:21  125  DSP ENTR ONS AOS RTQ AIQ 15:41:41 15:46:09 15:59:05 16:24:35 16:54:54 17:11:06  2316  ENTR DSP ATQ AIQ 16:03:26 16:03:26 16:07:47 16:13:18	ENR Day RTQ AIQ 15:49:01 15:49:01 16:07:09 16:31:31 E25 ENR ONS AOS RTQ AIQ 15:42:41 15:46:09 15:59:05 16:24:35 16:54:54 27:11:06 EXER Day BY AIQ 16:03:26 16:03:26 16:07:47 16:13:18							
15:49:01 15:49:01 16:07:09 16:31:31  225  DSP ZWR ONS AOS RTQ ATQ 15:41:41 15:46:09 15:59:05 16:24:35 16:34:54 17:11:06  2316  ZWR D4P ATQ 16:03:26 16:03:26 16:07:47 16:13:18	15:49:01 15:49:01 16:07:09 16:31:31  E25  DSP ENR ONS AOS RTQ AIQ 15:41:41 15:46:09 15:59:05 16:24:35 16:54:54 27:11:06 E316  ENR DSP ATQ AIQ 16:03:26 16:07:47 16:13:18	216				·	•	
DSP ZNR ONS AOS RTQ AIQ 15:41:41 15:46:09 15:59:05 16:24:35 16:54:54 17:11:08  2316  RNR DSP ATQ AIQ 16:03:26 16:03:26 16:07:47 16:13:18	DSP ZMR ONS AOS RTQ ATQ 15:42:41 15:46:09 15:59:05 16:24:35 16:54:54 17:11:06 2116  ENR DSP ATQ ATQ 16:03:26 16:03:26 16:07:47 16:13:18							
15:41:41	15:41:41 15:46:09 15:59:05 16:24:35 16:54:54 27:11:08  ENR DSP AND AND 16:03:26 16:07:47 16:13:18	\$25			·····	•		
ENTR DIP ATQ AIQ 16:03:26 16:03:26 16:07:47 16:13:18	ENR DSF PTQ AXQ 16:03:26 16:07:47 16:13:18					RTQ 16:54:54		
16:03:26 16:07:47 16:13:18	16:03:26 16:03:26 16:07:47 16:13:18	E316		······································	· ·			,
PAYDUTY	PAYDUTY							
		PRVDUTY				•		



Incident Mame: SODA Event Mumber: 09008547

## **Detail Report-All Segments**

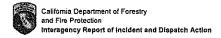
DSP 15:41:41	AIQ 15:41:42				
ST9255G		•			
DSP 15:43:06	ENR 15:48:00	ON3 16:01:37	AOS 16:24:35	RTQ 16:38:58	AIQ 17:55:25
T05					<u> </u>
D5P 15:41:41	ENR 15:51:44	RTQ 16:05:21	AIQ 16:19:54		
286				•	
DSP 15;41;41	ENR 15:51:44	RTQ 16:05:21	AIQ 16:18:54		
T90		·		,	
DSP 15:41:41	A1Q 15:54:38				
U28	·	,			
DSP 15:49:17	ONS 15:49:17	AIQ 17:51:06			
VC213					
DSP 15:48:51	ENA 15:48;51	AIQ 16:07:04			
VOL13					
DSP 15:41:41	AIQ 15:51:38				
vol16		•			
DSP 15:41:41	AIQ 15:51:38				
WT16	<u> </u>	•			
DSP 15:41:41	AIQ 16:08:00	DSP 16:14:13	OHS 16:14:13	RTQ 16:14:16	ATQ 16:52:25
Incident Remark	<b>t</b> :		*****		



Incident Number: 09-CALMU 007299

Incident Name: SODA Event Number: 09008547

LOCVER	09/30/2009 15:38:30	Pengelae	ынусаро2
REC	09/30/2009 15:38:30	FENGELBE	LNUCAD02
entry	09/30/2009 15:39:20	FENGELBE	LNUCADO2
SUGO	09/30/2009 15:39:24		
E25.+{ENG1	]#2, WT16(W/T1)#2, VOL13[VOL]#3, R1470.+(1 1]#6, VOL16[VOL]#7, R1482.+(ENG3]#11, R147	\$1, T90(8/T2]\$2, C101(HEL2)\$4, E1491.*X[E RNG]\$6, D1442.X[D0E2]\$6, DEL4.X[CRW1]\$6, 79.*{ENG3}\$11, ERVDUTX[PRV]\$11, E1454.*[EN	
Alternate: DEL6.x[CRW: SUGDEF	E12.+[ENG1]#4, E27.+[ENG1]#5, E26.+[ENG1] 1]#18, E1450.+[ENG3]#19, DEL5[CRH1]#20, DI 09/30/2009 15:39:24	#11, E1459.+{ENG3] #18, E1467.+{ENG3] #18, #12{CRH1] #20	
suga	09/30/2009 15:39:24		
Nearby: WT: SUGG	15.T{W/T1}#8, E1486.XT[ENG1]#12, E1469.+XT	r (ENG3)#23, E1498.+XT (ENG3)#24	
Primary: B: E1493.+X(E) DEL4.X(CRW	1421, AA140[A/A]#1, T86[A/T3]#1, T85[A/T3] NG3]#2, E25.+[ENG1]#2, WT16[W/T1]#2, VOL1:	#1, T90[A/T2]#2, C104.+{MEL2]#3, 5[VOL]#3, E1470.+[ZNG3]#6, D1442.X[DDZ2]#6 +*[ZNG3]#11, E1479.+{ENG3]#11, PRVOUTX[PRV	<b>1</b> 111,
sugg	09/30/2009 15:39:51		····
	15.7(W/T1)#8, 21486.XT(ENG3]#12, 21469.+X1	[ENG3]#23, E1498.+KT[ENG3]#24	
SUGG Alternate: DEL6.X[CRW; EXPIRE	09/30/2009 15:39:51 E12.+(ENGL)#4, E27.+(ENGL)#6, E26.+(EHGL) J#18, E1450.+(ENGL)#19, DEL5(CRW1)#20, DE 09/30/2009 15:40:23	\$11, 21459.+[2803] \$18, 21467.+[2803] \$18, 212[CRW1] \$20	
Pending ave	ont expired after 1 MIN 09/30/2009 15:41:40		***
	10,72,40		
SUGG Primary: B:	09/30/2009 15:41:40 1421, AA140(A/A)#1, TB6(A/T3)#1, TB5(A/T1)	#1, T90(A/T2)#2, C104.+[HEL2]#3,	
DEL4.X[CRM: 21454.+[EM	1}#6, DELL.X[CRH1]#6, VOL16[VOL]#7, E1462. 93]#12, D1441[DOZ3]#23	[VOL]#3, E1470.+{ENG3]#6, D1442,X{DOZ2]#6 +{ENG3]#11, E1479.+{ENG3}#11, PRVDUTX[PRV	, )#11,
SUGG Nearby: WT	09/30/2009 15:41:40 15.T(H/T1)88, E1486.XT(ENG3}812, E1469.+XT	F[ENG3]#23, E1498.+XT[ENG3]#24	
SUGG Alternato: DEL6.X[CRN]	09/30/2009 15:41:40 E12.+[ENG1]#4, E27.+[ENG1]#6, E26.+[ENG1] 1]#18, E1450.+[ENG3]#19, DEL5[CRW1]#20, DE	#11, E1459.+(ENG3)#18, E1467.+(ENG3)#18,	
PRIUNIT	09/30/2009 15:41:41	FENGELEE	LNUCAD02
B1421 D3P	09/30/2009 15:41:41		
B1421 (BAT) (W/T1) VOL: (ENG3) PRVI	; AA140 (A/A) TB6 (A/T); TB5 (A/T3) T90 (A 13 (VOL) E1470 (ENG3) D1442 (DOZ2) DEL4 (C DUTY (PRV) E1454 (ENG3) D1441 (DOZ3) JURI		E1479
INCH Jurisdictio	09/30/2009 15:41:41 on Number \$CANPACC2155 Created	YENGELBE	LNUCAD02
INCN	09/30/2009 15:41:41	Fengelbe	LNUCAD02
Site Numbe: DSP	c \$CALNU007299 Created 09/30/2009 15:41:41	FENGELBE	LNUCADO2
<non#> ~~&gt;</non#>	SODA CANYON RD SODA_CANY		2
	09/30/2009 15:41:41	PENGELBE	LNUCADO2



Incident Name: SODA Event Number: 09008547

#### **Detail Report-All Segments**

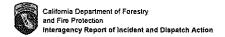
Detail Report All Se	ginents	
INCH 09/30/2009 15:41:41	PENGELBE	LNUCADO2
Fire Number \$0NE000799 Created		
TRNS 09/30/2009 15:41:42	Pengelbe	LATUCAD 02
6/CMD		
AIQ 09/30/2009 15:41:42	PERGELBE	LNUCADD2
PRVDUTI	13.01351	anocappe
KIR 09/30/2009 15:42:01	MSELMI	LNUCAD01
B1421	Parter	ENGCADUI
NIQ 09/30/2009 15:42:57	MZEIÐI	LNUCAD01
DEL1 DEL4		
FREQA 09/30/2009 15;43:06	MSELMI	LHUCADO1
Command: NAPA CO FIRE: 2 Primary Tactical: NAPA CO TAC Alternate		
DSP 09/30/2009 15:43:06	HSELMI	LNUCADO1
ST9235G (STG)		
CIN 09/30/2009 15:43:36	jgaragan	LNUCADO3
SODA CANTON RD SODA_CANT> SODA		
ENR 09/30/2009 15:45:02	MSBLMI	LHUCADO1
C164		
ENR 09/30/2009 15:45:44	HSELHI	LBUCADG1
E1479		
ENR 09/30/2009 15:46:04	MEELMI	LNUCAD01
21493		
ENR 09/30/2009 15:46:09	H3E1MI	LHUCADÓI
#25		necessary of a
ENR 09/30/2009 15:46:17	HSEERI	LNUCADO1
Z1470	Parent.	INCLASE
ENR 09/30/2009 15:46:29	мзермі	LMUCADO1
E1456	MARIMI	LEGGEDOL
STATUEX 09/30/2009 15:46:41		
Unit E1482 Status timor expired after 5 MIN		
STATUSX 09/30/2009 15:46:41		
Unit TS5 Status times expired after 5 MIN		
STATU5X 09/30/2009 15:46:41		
Unit T86 Status timer expired after 5 MIN		
STATUSK 09/30/2009 15:46:41		
Unit T90 Status timer expired after 5 MIR		
STATUSK 09/30/2009 15:46:41		
Unit VOL13 Status timer expired after 5 HIN		
STATUSX 09/30/2009 15:46:41		
Unit VOLIS Status timer expired after 5 MIN		
STATUSK 09/30/2009 15:46:41		
Unit WT16 Status timer expired after 5 MIN		
STATUSX 09/30/2009 15:46:41		<del></del>
Unit D1442 Status timer expired after 5 MIN		
STATUSK 09/30/2009 15:46:41		
Unit D1441 Status timer expired after 5 MIH		
STATUSK 09/30/2009 15:46:41		
Unit AA140 Status timer expired after 5 MIN		
EMR 09/30/2009 15:47;12	MURLATI	LHUCADOX
E1482		
ENR 09/30/2009 15:47:19	MSSIMI	LNUCAD01
D1442	* *** *********************************	m. com cr
ZWR 09/30/2009 15:47:51	MSELMI	LNUCADO1
D1441		NI-VUMD-V 2
ENR 09/30/2009 15:48:00	MSELMI	LHUCAD01
5792850	a to a same of	MILL A PERSON A TO



Incident Number: 09-CALMU 007299

Incident Name: SODA Event Number: 09009547

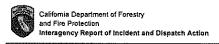
FPEQA	09/30/2009	15:48:50	MSELMI	LNUCAD01
		Primary Tactical: NAPA CO TAC		PHACMDAY
DZ DZ	09/30/2009		MSELMI	LNUCADOL
VC213 (CHF)	,,-		PRODUCE	MACADA
FREQA	09/30/2009	15.20.01		
			мяеции	LNUCADOL
DK DK		Primary Tectical:NAPA CO TAC		
	09/30/2009	15:49:01	MSETMI	LNUCAD01
E216 (ENG3)				
PREQA	09/30/2009		MSELMI	LNUCAD01
Command: NAP	CO FIRE:2	Primary Tactical:NAPA CO TAC	Alternate Tactical: (none)	
pos	09/30/2009	15:49:17	KSELKI	LNUCADO1
U26 (UTL)				
AIQ	09/30/2009	15:51:38	MSELMI	LMUCAD01
VOL13 VOL16			<del>-</del>	
ENR	09/30/2009	15 51 42	HSELNI	LNUCADDI
T86	03,30,2005	13,34,44	Manual	PHOCADOT
ENR	09/30/2009	15:51:44	MBELMI	LNUCADO1
<b>TB</b> 5				
ENR	99/30/2009	15:51:44	MSELMI	LNUCADO1
RA240				
рид	09/30/2009	15:53:33	FENGELBE	LNUCADO2
C104				
AIQ	09/30/2009	15;54:38	YENGELBE	LHUCADO2
T98				
ONS	09/30/2009	15:59:05	MSELATI	LHUCADO1
E25	-,,		rana (1	macena 7
ONS	09/30/2009	15.60.08		**************************************
E1493	23/20/1003	23,25,03	WSETWI	LHUCADO1
OH3	09/30/2009	16:01:20	MSEIMI	LNUCAD01
D1442				
ONS	09/30/2009	16:01:24	MSELMI	LNUCAD01
RA140				
OHS	09/30/2009	16:01:37	HSELMI	LNUCADO1
ST9255G				
PRIUNITY	09/30/2009	16:01:45	FENGELBE	LNUCADO2
B1421				
PRIVNIT	09/30/2009	16:01:45	Fenoelbe	LHUCAHO2
U28	20,20,200		* ENGLISE	MINCHIO2
ONS	09/30/2009	16,05,26		
	V>/ 30/2009	74.05.30	MSETMI	LNUCAD91
B1421				
FREQR	09/30/2009		MSELMI	LNUCADOI
		Primary Tactical:NAPA CO TAC	Alternate Tactical: (none)	
DZ	09/30/2009	16:03:26	меты	LNUCAD01
E316 (E363)				
FIRESTAT	09/30/2009	16:04:38	PENGELBE	LINUCADO2
U28 Fire st	stus set to C	OHT		
RTO	09/30/2009		MSELMI	LNUCADGI
AR140	.,,		a room marking	mire and *
RTQ	09/30/2009	36:05:21		***************************************
	231 201 5003	19:03:21	MSE190	LNUCAD01
T85				
RTQ	09/30/2009	16:05:21	MSETMI	Liveadoi
T86				
ACS.	09/30/2009	16:06:19	MSELMI	LNUCADOL
21470				
RTQ	09/30/2009	16:06:30	MSELKI	LNUCADOL
E1479				



Incident Name: SODA Event Number: D9008547

#### Detail Report-All Segments

RTQ	4446-11-44-1-44-1-4-4-1-4-4-4-4-4-4-4-4-			
E1482	09/30/2009 16:06:3	6	MSELMI	LNUCADOI
RIO	09/30/2009 16:06:3	·	MSELMI	LHUCADÓI
E1454	**, **, ****	•	rio de la companya della companya de	шисироз
RTQ	09/30/2009 16:06:4	6	HSELMI	LNUCAD01
D1441				
AIQ	09/30/2009 16:07:0	4	мяеция	LNUCADO1
VC213				
RTQ	09/30/2009 16:07:0	9	KSELNI	LEUCAD01
E216				
RTQ	09/30/2009 16:07:4	7	Fengelbe	LNUCAD02
E316				
DIA	09/30/2009 16:08:0	0	FENGELBE	LHUCADO2
WIIS				
AIQ	09/30/2009 16:08;1	.8	HSELMI	LHUCADO1
21470				
REINVIRE	09/30/2009 16:08:2	.0	Pengelbe	LHUCADO2
U28				
PRIUNIT	09/30/2009 16:08:2	v	FENGELBE	LMUCADO2
B1421	09/30/2009 16:08:3			
RTQ D1442	03/20/200% T8:08:3	7	HEELMI	LNUCAD01
Ato	09/30/2009 16:13:2	4	HSELMI	LNUCAD01
E316	Asianikona Yaitait	·	Control	PRIVENDI
DOS	09/30/2009 16:14:1	3	MSELMI	LINUCADO1
WT16 (W/T1)		•		ZIVOCIZO 2
FREQA	09/30/2009 16:14:1	3	MSELMI	LNUCADO1
_		Factical:WAPA CO TAC Alternate Tactical: (no		****
RTQ	09/30/2009 16:14:1		MSELMI	LMUCADO1
MAJE				
AIQ	09/30/2009 16:18:5	•	jgaeagan	LNUCADO3
AA140 T85 T				
	86			
AOS	86 09/30/2009 16:24:3	15	Fengelbe	LRUCADU2
Z25	09/30/2009 16:24:3			
R25			FENGELBE FENGELBE	LRUCAD02
225 205 2792550	09/30/2009 16:24:3	S	PERGELSE	LNUCAD02
R25 AGS ST9255G AIQ	09/30/2009 16:24:3	S		
R25 R05 ST9255G R1Q D1442	09/30/2009 16:24:3 09/30/2009 16:24:3 09/30/2009 16:25:1	13	PENGELBE MSELMI	LNUCADO2
R25 AOS ST9255G AIQ D1442 AIQ	09/30/2009 16:24:3	13	PERGPLAN	LNUCAD02
R25 A03 ST92550 A1Q B1442 A1Q B1421	09/30/2009 16:24:3 09/30/2009 16:24:3 09/30/2009 16:25:1	1.6	PENGELBE HSELNI JGARAGAN	FMCVQQ3
225 A03 ST92550 A1Q B1442 AIQ 81421 FREQA	09/30/2009 16:24:3 09/30/2009 16:24:3 09/30/2009 16:25:1 09/30/2009 16:26:1	13 13 14 14 14 14 14 14 14 14 14 14 14 14 14	PENGELSE  MSELDIT  JOAHAGAN  JOAHAGAN	LNUCADO2
ACS ST9255G AIQ D1442 AIQ 81421 FREQA Command: HAR	09/30/2009 16:24:3 09/30/2009 16:25:1 09/30/2009 16:25:1 09/30/2009 16:26:1 09/30/2009 16:26:2	13 14 16 16 17 18 18 18 18 18 18 18 18 18 18 18 18 18	PENGELBE  MSELMI  JGAHAGAN  JGAHAGAN  AND	LNUCADO2  LNUCADO3  LNUCADO3
R25 A03 ST92550 A1Q D1442 A1Q B1421 FREQA Command: HAF	09/30/2009 16:24:3 09/30/2009 16:23:1 09/30/2009 16:25:1 09/30/2009 16:26:1 09/30/2009 16:26:1 09/30/2009 16:26:3 09/30/2009 16:26:3	13 14 16 16 17 18 18 18 18 18 18 18 18 18 18 18 18 18	PENGELSE  MSELDIT  JOAHAGAN  JOAHAGAN	FMCVQQ3
E25 A08 ST92550 A10 D1442 A10 B1421 EREQA COMMAND: HAE DOS B1421 (BAT)	09/30/2009 16:24:3 09/30/2009 16:24:3 09/30/2009 16:25:1 09/30/2009 16:26:3 09/30/2009 16:26:3 09/30/2009 16:26:3 09/30/2009 16:26:3	13 14 14 16 17 18 18 18 18 18 18 18 18 18 18 18 18 18	FENGELBE  MSELBIT  JOAHAGAN  JOAHAGAN  no)  JGAHAGAN	LMCADO3  LMCADO3  LMCADO3
R25 A03 ST92550 A1Q D1442 A1Q B1421 FREQA Command: HAF	09/30/2009 16:24:3 09/30/2009 16:23:1 09/30/2009 16:25:1 09/30/2009 16:26:1 09/30/2009 16:26:1 09/30/2009 16:26:3 09/30/2009 16:26:3	13 14 14 16 17 18 18 18 18 18 18 18 18 18 18 18 18 18	PENGELBE  MSELMI  JGAHAGAN  JGAHAGAN  AND	LNUCADO2  LNUCADO3  LNUCADO3
E25 AGS ST9255G AIQ D1442 AIQ B1421 FREQA Command: HAE DOS B1421 (BAT) FRIUNIT	09/30/2009 16:24:3 09/30/2009 16:24:3 09/30/2009 16:25:1 09/30/2009 16:26:3 09/30/2009 16:26:3 09/30/2009 16:26:3 09/30/2009 16:26:3	13 14 14 150 TAG Alternate Tactical: (no 10 10 10 10 10 10 10 10 10 10 10 10 10	FENGELBE  MSELBIT  JOAHAGAN  JOAHAGAN  no)  JGAHAGAN	LMCADO3  LMCADO3  LMCADO3
E25 A05 ST92550 A10 D1442 A10 B1421 FREQA Command: HAR D05 B1421 (BAT) PRIUNIT B1421 B1421	09/30/2009 16:24:3  09/30/2009 16:23:1  09/30/2009 16:25:1  09/30/2009 16:26:3  A CO FIRE:2 Primary 2  09/30/2009 16:26:3  09/30/2009 16:26:3	13 14 14 150 TAG Alternate Tactical: (no 10 10 10 10 10 10 10 10 10 10 10 10 10	PENGELBE  NGELMI  JOAHAGAN  JOAHAGAN  DGAHAGAN  JOAHAGAN	LINUCADO3  LINUCADO3  LINUCADO3  LINUCADO3  LINUCADO3
E25 AGS ST9255G AIQ D1442 AIQ B1421 FREQA COMMAND: HARE DOS B1421 (BAT) PRIUNIT B1421 AIQ	09/30/2009 16:24:3  09/30/2009 16:23:1  09/30/2009 16:25:1  09/30/2009 16:26:3  A CO FIRE:2 Primary 2  09/30/2009 16:26:3  09/30/2009 16:26:3	13 16 16 16 16 16 16 16 16 16 16 16 16 16	PENGELBE  NGELMI  JOAHAGAN  JOAHAGAN  DGAHAGAN  JOAHAGAN	LINUCADO3  LINUCADO3  LINUCADO3  LINUCADO3  LINUCADO3
E25 AGS ST9255G AIQ D1442 AIQ D1442 AIQ FREQN CGMERANG: NAE DOS B1421 (BAT) FRIUNIT B1422 AIQ D1441	09/30/2009 16:24:3  09/30/2009 16:24:3  09/30/2009 16:25:1  09/30/2009 16:26:3  09/30/2009 16:26:3  09/30/2009 16:26:3  09/30/2009 16:26:3	13 16 16 16 16 16 16 16 16 16 16 16 16 16	FENGELSE  MSELDIT  JOANAGAN  JOANAGAN  JOANAGAN  JOANAGAN  FENGELSE	LNUCADO2  LNUCADO3  LNUCADO3  LNUCADO3  LNUCADO3  LNUCADO3
E25 AGS ST9255G A1Q D1442 A1Q B1442 FREQA Command: HAR DOS B1421 (BAT) PRIUNIT B1421 AIQ AIQ	09/30/2009 16:24:3  09/30/2009 16:24:3  09/30/2009 16:25:1  09/30/2009 16:26:3  09/30/2009 16:26:3  09/30/2009 16:26:3  09/30/2009 16:26:3	13 16 14 16 10 10 10 10 10 10 10 10 10	FENGELSE  MSELDIT  JOANAGAN  JOANAGAN  JOANAGAN  JOANAGAN  FENGELSE	LNUCADO2  LNUCADO3  LNUCADO3  LNUCADO3  LNUCADO3  LNUCADO3
E25 AGS ST9255G AIQ D1442 AIQ D1442 FRECA Command: NAR DOS B1421 (BAT) PRIUNIT B1421 AIQ D1441 AIQ E1454 AIQ E2216	09/30/2009 16:24:3  09/30/2009 16:23:3  09/30/2009 16:25:1  09/30/2009 16:26:3  A CO FIRE:2 Primary 2  09/30/2009 16:26:3  09/30/2009 16:26:3  09/30/2009 16:26:3  09/30/2009 16:27:2  09/30/2009 16:29:8	13 16 16 16 17 18 18 18 18 18 18 18 18 18 18 18 18 18	FENOZEBE  MSELDIT  JOAHAGAN  JOAHAGAN  DJAHAGAN  JOAHAGAN  FENOZEBE  MSELMI	LINUCADO2  LINUCADO3  LINUCADO3  LINUCADO3  LINUCADO3  LINUCADO3  LINUCADO3  LINUCADO3
E25 AOS ST92550 AIQ D1442 AIQ B1421 FREQA Command: HAE DOS B1421 (BAT) PRIUNIT B1421 AIQ D1441 AIQ E1454 AIQ E216 AIQ	09/30/2009 16:24:3  09/30/2009 16:23:1  09/30/2009 16:26:1  09/30/2009 16:26:3  09/30/2009 16:26:3  09/30/2009 16:26:3  09/30/2009 16:26:3  09/30/2009 16:26:3	13 16 16 16 17 18 18 18 18 18 18 18 18 18 18 18 18 18	FENOZEBE  MSELDIT  JOAHAGAN  JOAHAGAN  DJAHAGAN  JOAHAGAN  FENOZEBE  MSELMI	LINUCADO2  LINUCADO3  LINUCADO3  LINUCADO3  LINUCADO3  LINUCADO3  LINUCADO3  LINUCADO3
R25 AOS ST9255G AIQ D1442 AIQ B1421 FREQA COMMAND: HARE DOS B1421 (BAT) PRIUNIT B1421 AIQ D1441 AIQ E1454 AIQ E216 AIQ E1479	09/30/2009 16:24:3  09/30/2009 16:25:1  09/30/2009 16:26:3  09/30/2009 16:26:3  N CO FIRE: 2 Primary 2  09/30/2009 16:26:3  09/30/2009 16:26:3  09/30/2009 16:27:2  09/30/2009 16:27:2  09/30/2009 16:27:3  09/30/2009 16:23:3	13 16 16 17 18 18 18 19 19 10 10 10 10 10 10 10 10 10 10 10 10 10	FENGELSE  MSELST  JOANAGAN  JOANAGAN  PGARAGAN  JOANAGAN  FENGELSE  MSELMI  MSELMI	LNUCADO2  LNUCADO3  LNUCADO3  LNUCADO3  LNUCADO3  LNUCADO3  LNUCADO3  LNUCADO3  LNUCADO3
E25 AGS ST9255G AIG AIQ D1442 AIQ B1421 FREQN COMMAND (HAR DOS B1421 (BAT) PRIUNIT B1422 AIQ D1441 AIQ E1454 AIQ E216 ATQ E1479 STATUSX	09/30/2009 16:24:3  09/30/2009 16:25:1  09/30/2009 16:25:1  09/30/2009 16:26:3  09/30/2009 16:26:3  09/30/2009 16:26:3  09/30/2009 16:26:3  09/30/2009 16:27:2  09/30/2009 16:31:3  09/30/2009 16:31:3	13 13 14 14 15 16 16 16 16 16 16 16 16 16 16 16 16 16	FENGELSE  MSELST  JOANAGAN  JOANAGAN  PGARAGAN  JOANAGAN  FENGELSE  MSELMI  MSELMI	LNUCADO2  LNUCADO3  LNUCADO3  LNUCADO3  LNUCADO3  LNUCADO3  LNUCADO3  LNUCADO3  LNUCADO3
E25 AGS ST9255G AIG AIQ D1442 AIQ B1421 FREQN COMMAND (HAR DOS B1421 (BAT) PRIUNIT B1422 AIQ D1441 AIQ E1454 AIQ E216 ATQ E1479 STATUSX	09/30/2009 16:24:3  09/30/2009 16:25:1  09/30/2009 16:26:3  09/30/2009 16:26:3  N CO FIRE: 2 Primary 2  09/30/2009 16:26:3  09/30/2009 16:26:3  09/30/2009 16:27:2  09/30/2009 16:27:2  09/30/2009 16:27:3  09/30/2009 16:23:3	13 13 14 14 15 16 16 16 16 16 16 16 16 16 16 16 16 16	FENGELSE  MSELST  JOANAGAN  JOANAGAN  PGARAGAN  JOANAGAN  FENGELSE  MSELMI  MSELMI	LNUCADO2  LNUCADO3  LNUCADO3  LNUCADO3  LNUCADO3  LNUCADO3  LNUCADO3  LNUCADO3  LNUCADO3



Incident Number: 69-CALMU 607293

Incident Hame: SOBA Event Number: 09008547

	09/30/2009	16:30:58	Maethii	LNUCADO1
<b>25255</b> 0				
AIQ	09/30/2009	16:41:04	MSELMI	LNUCADÓ1
<b>21482</b>				
AlQ	09/30/2009	16:41:15	HSETAT	LNUCADO1
C104				
STATUSX	09/30/2009	16:44:17		
Unit WT16	Status timer ex	pired after 30 MIH		
AIQ	09/30/2009	16:52:25	MSELMI	LNUCADO1
WT16				
AIQ	09/30/2009	16:54:38	HSELHI	LNUCADOI
B1421				
PRIUNIT	09/30/2009	16:54:49	MSZ1341	LNUCADO1
Z1493				
RTQ	09/30/2009	16:54:54	HSELMI	LMUCADO1
E25				
STATUSK	09/30/2009	17:08:59		
Unit 37925	50 Status times	expired after 30 MIN		
AIQ		17:11:09	MSELMI	
WYA	09/30/2009			LMUCADOL
X25	03/30/2009		Nacrat.	LINICADGI
	09/30/2009		FENGELOE	LNUCADO1
e25 Frfname				
e25 Frfname	09/30/2009	17:46:33		
FRFNAME <none>&gt;</none>	09/30/2009 BENGUEREL	17:46:33	FENGELÖE	LNUCAD02
E25 FRFNAME <none>&gt; RTQ</none>	09/30/2009 BENGUEREL	17:46:33 17:51:02	FENGELÖE	LNUCAD02
E25 FRFNAME <none>&gt; RTQ E1493</none>	09/30/2009 BENGUEREL 09/30/2009	17:46:33 17:51:02	FENGELDE HSELMI	LHUCADO2
E25 FRFHAME <none>&gt; RTQ E1493 AIG</none>	09/30/2009 BENGUEREL 09/30/2009	17:46:33 17:51:02 17:51:06	FENGELDE HSELMI	LHUCADO2
E25 FRENADE <none>&gt; RTQ E1493 AIQ U28</none>	09/30/2009 BENGUEREL 09/30/2009 09/30/2009	17:46:33 17:51:02 17:51:06	FENGELOS MSELMI MSELMI	LNUCADO2  LNUCADO1  LNUCADO1
E25 FRENAME <none>&gt; RTQ E1493 AIQ U28 AIQ</none>	09/30/2009 BENGUEREL 09/30/2009 09/30/2009	17:46:33 17:51:02 17:51:06 17:55:25	FENGELOS MSELMI MSELMI	LNUCADO2  LNUCADO1  LNUCADO1
E25 FRENAME <none>&gt; KTQ E1493 AIQ U28 AIQ ST9255G</none>	09/30/2009 PENGUEREL 09/30/2009 09/30/2009	17:46:33 17:51:02 17:51:06 17:55:25	FENGELÖR HSELMI MSELMI MSELMI	LHUCADO1  LHUCADO1  LHUCADO1
E25 FRENAME <none>&gt; KTQ E1493 AIQ U28 AIQ ST9255G</none>	09/30/2009 PENGUEREL 09/30/2009 09/30/2009	17:46:33 17:51:02 17:51:06 17:55:25	FENGELÖR HSELMI MSELMI MSELMI	LHUCADO1  LHUCADO1  LHUCADO1
FRENAME <none>&gt; RTQ E1493 AIQ U28 AIQ ST9255G AAC</none>	09/30/2009 BENGUEREL 09/30/2009 09/30/2009 09/30/2009	17:46:33 17:51:02 17:51:06 17:55:25	FENGELDE MSELMI MSELMI MSELMI FENGELBE	LHUCADO2  LHUCADO1  LHUCADO1  LHUCADO1  LHUCADO2



Incident Name: SODA CANTON RD / SODA SPR

Event Number: 09009516

### **Detail Report-All Segments**

neident Loca	tion_				Incident :	Status: CLS
Location:	2000 SODA CANTON	RD / 1900 SOD	A SPRINGS RD , SOD	A_CANTON	Apartment:	:
Lo Cross:				Hi Cross:		
City:	SODA_CANYO	County:	HAPA	Map Page:	409_6?	
Loc Com:						
Latitude:	38.389910		Аделсу:	CANPA	Dispatch Zone:	9
Langitude:	-122.285424		Jurisdiction:	CAHPA	Battalion:	1416
Legal:	03 TOSH RO4W H		DPA Agency:	CALNU	Rosp. Area:	H19
UTM:	10 362405 4249319	)			Atom:	H72
LEGAL	63 <sup>7</sup> 20eh <sup>7</sup> 1	104M <sup>T</sup> H		0		
anarting De	rty Information					
Caller Name					Caller Phone: 51032	945555
Caller Loc:					Call Source: CHP	4 4 4 4
	e/Response Informat	ion		<del></del>	COAL DOCACE, CHE	
·····						<del></del>
Incident Tj	-	S CHECK		esponse Plan:	PCS6	
Dispatch Le			R-	esponse Level:	1	
Incident Date Incident Ca	o/Time Surmary	2009 14:10:1	e			
Incident Ke		2009 14:10:1 2009 14:10:1		Personnel ID	CAD Non	kstation
Incident E	•	2009 14:10:1 (2009 14:11:4		HSELMI		AD02
Incident Di	-	2009 14:12:1		HSELMI		AD02
Incident C	-	2009 14:52:4		F	ph. De	2,6552
Pire Informa		2117 2717271				
Status:		Containe	d;		Controlled:	
Time Summary	r:		Michigan Commission of the Com			
WAI	DSP	ENR	ARC	CLS		
14:11.40	14:12.14	14:15.18	14:52.35	14:52.41		
Unit Status	Dotails					
1479						
ENR 14:15:18	DSP 14:15:18	R#0 14:33:55	AIQ 14:52:35			
225						
DSP 14:12:14	AIQ 14:15:21					
/ol13						
DSP 14:12:14	ATQ 14:19:40					
Incident Res 10/28/2009						MSRLMI



Incident Number: 09-CALMU 008131

Incident Name: SODA CANTON RD / SODA SPR

Event Number: 09009516

			ail Report-All Segments	
REC	10/28/2009	14:10:16	MSELMI	LHUCAD02
LOCVER	10/28/2009	14:10:29	HSEINI	LNUCADO2
EHTRY	10/28/2009	14:11:40	него	LHUCAD02
SUGDEF	10/28/2009	14:12:12		
suga	10/28/2009	14:12:12		
Primary: Vol	L13{VOL}#1, E2	25.+[ENG1]#2		
SUCG	10/28/2009	14:12:12		
Alternate: )	2668.X(ENG3)	82, E1479.+x[ENG3]#2, E	2667.x[ENG3]#5, E2680.x[ENG3]#6, E1478.+x[ENG	3]#6,
			03;#19, %1167.X[%H03]#22	
FARQA	10/28/2009		MSELMI	LNUCADÓ2
			O TAC Alternate Tactical:WHITE 2	
DEF	10/20/2009		Marthi	THACADOS
	BODA CANTON RE			
TRNS	10/28/2009	14:12:14	MSELMI	LNUCADO2
S/CHD				
INCH	10/28/2009	14:12:14	MSELMI	FUACADOS
Pire Number	SONEDOGATE C	reated		
INCH	10/28/2009	14;12:14	MERIMA	LNUCADO2
Site Humber	\$CALNU008131	Created		
INCH	10/28/2009	14:12:14	Mariac	LNUCADO2
Junisdiction	n Number SCAN	FA002385 Created		
psp	10/28/2009	14:12:14	Meethe	LNUCAD02
VOL13 (VOL)	E25 (ENG1)	JURISDICTION NUMBER SCA	MTPA002385	
PRIUNIT	10/28/2009	14:12:14	Hzethi	LNUCAD02
VOL13				
FREQA	10/20/2009	14:15:17	MSELMI	LNUCAD02
Command: NAP			O TAC Alternate Tactical:WHITE 2	
DE	10/28/2009		MSELMI	LHUCAD02
E1479 (ENG3	)			
AIQ	10/28/2009	14:15:21	MSELML	LNUGAD02
E25				
STATUSK	10/28/2009	14:17:14		
		expired after 5 MIN		
AIG	10/28/2009		мяелыі —	LNUCAD02
VOL13	20,20,200			
RTQ	10/28/2009	14:33:55	MSELMI	LNUCADO2
E1479	10, 11, 1000		·	************
SUPP	10/28/2009	14:34:16	MSELMI	LHUCAD02
	20, 20, 2007			
FRPHAME	10/28/2009	14:45:47	мэеші	LNUCADO2
< <eaon></eaon>	REA			
AAC	10/26/2009	14:52:35	Meether	LBUCADO2
		14.51.25	THISEM	LNUCADO2
ATQ	10/28/2009	14:32;33		
ATQ 21479	10/28/2009	14:52;33		




Incident Name: SODA CANYON RD SODA\_CANY

Event Number: 10005172

### **Detail Report-All Segments**

ncident location					In	cident St	atus:	CLS
		RD ,SODA_CANYO	Pi .			artment:		
	TK CRIMMEA	ROCK RD		Hi Crass:	OLD FOSS V	ALLEY RD		
City: SODA_C	ANIO	County:	NAPA	Map Page:	409_74			
Loc Com:								
Latitude: 38.413	313		Agency:	CAMPA	Dispato	h Lone:	9	
Longitude: -122.2	95387		Jurisdiction:	CAMPA	Battali	ion:	1416	
Legal: 34_T07	N_R04W_M		DFA Agency:	CALNU	Resp. A	lrea:	N19	
UTM: 10 561	515 425191	0			Atom:		H19	
LEGAL	34_T07H_	RO4W_M	6	,				
Reporting Party Info	rmation							
Caller Name: JIM	GROLSON				Caller Phone:	738-11:	15	
Caller Loc:					Call Source:	911		
ncident Type/Respo	se Informa	tion						
Incident Type:	FIRE, SMOK	E CHECK	Re	esponse Plan;	FCS6			
Dispatch Level:	16		Re	sponse Level:	1			
ncident Date/Time								
Incident Call Rec	.: 06/20	/2010 11:27:33						
Incident Keystrok		/2010 11:27:33		Personnel ID		CAD Works		
Incident Entry:		/2010 11:29:17		KWATSON		LNUCA		
Incident Dispatch		/2010 11:29:33		KNATSON		LNUCA	100	
Incident Closed:	06/20	/2010 12:25:26			·····			
ire Information								·
Status:		Contained	;		Controlled:			
Time Summary:								
IAW	DSF	ZHR	ONS	AAC	CLS			
11:29.17	1:29.33	11:34.43	11:53.20	12:25.17	12:25,26			
Unit Status Details								
1493								
DSP	ENR	awo.	RTQ	AIQ				
11:29:33	1;34:4)	11:53:20	12:07:10	12:25:17				
213								
enr	dep	QIA	DSP	zwr j	RTQ	AIQ	1	
11:47:40	1:47:40	11:48:06	11:56:14	11:56;14	12:01:23	12:07:	i.a	
OL13			<del></del>					
DSP	AZQ	I						
11:29:33	1:39:04							
Incident Remarks:	1	*						
	ı							
6/20/2010 11:29:1		RTOL BURN					KWATSC	

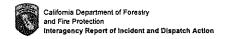


Incident Number: 10-CALNU 004125

Incident Name: SODA CANTON RD SODA\_CANY

Event Number: 10005172

REC	06/20/2010	11:27:33	Kwatson	LNUCADO1
LOCVER	06/20/2010	11:26:12	KWATSON	LNUCADO1
EHTRY	06/20/2010	11:29:17	KWATSON	THACADO!
sugg	06/20/2010	11:29:22		
Alternate:	E1493.+X[ENG3]	#3, E1482.+[ENG3]#6, E1454.	+{ENG3}#11, E1467.+{ENG3}#17, E1450.+[EN	a3}#19,
21469.+{ENG	33}#22, 21562 E	2863] #27		
sugg	06/20/2010	11:29:22		
	L13(VOL)#1, E2			
SUGDEF	06/20/2010	11;29:22		
TRIS	06/20/2010	11:29:33	KWATSON	LNUCADO1
G/CHED				
PRIUNIT	06/20/2010	11:29:33	KWATEON	LNUCAD01
VOL13				
556	06/20/2010	11:29:33	KWATSOH	LHUCADOI
vollà (vol)	E1493 (ENG3)	JURISDICTION HUMBER \$CANPA	001345	
INCH	06/20/2010	11;29:33	KWATSON	LNUCAD01
Jurisdicti	on Number \$CAN	A001345 Created		
INCH	06/20/2010	11:29:33	KWATSON	LNUCADOL
Site Number	r \$CALNUO04125	Created		
DSP	06/20/2010	11:29:33	коетани	LHUCADO1
<none>&gt;</none>	SODA CANYON RI	SODA_CANY		
freqa	06/20/2010	11:29:33	КНАТКОН	LNUCADOL
Command : NA	PA CO FIRE:5 1	Primary Tactical:NAPA CO TAC	Alternate Tactical: WRITE 2 Air to Air	
6 Air to 0	Sround: CALCORD			
INCH	06/20/2010	11:29:33	KHATSON	LNUCAD01
	r \$0NE000247 C:			
STATUSK	06/20/2010			
Unit VOLLI	Status timer	expired after 5 HIN		
STATUSK	06/20/2010	11:34:35		
	Status timer	expired after 5 MIN		
ENA	06/20/2010	11:34:43	KWATSON	LHUCADO1
E1493				
AIQ	06/20/2010	11:39:04	kwatson	LHUCAD01
Vol13				
DE	06/20/2010	11:47:40	JNEAL	THACTOOS
2213 (ENG3)	)			
FREGA	06/20/2010	11:47:40	Jneal	LNUCADO2
		Primary Tactical:NAPA CO TAC	Alternate Tactical; WHITE 2 Air to Air	:AIR TAC
	Fround: CALCORD			
DIA	06/20/2010	11:48:06	Kwatson	LNUCADO1
2213				
FRFHAME	06/20/2010	11:53:20	RWATSON	LNUCAD01
	HAWKS, STEVE			
ONS	06/20/2010	11:53:20	KWATSON	LNUCADOI
Z1493				
Prega	06/20/2010		JHEAL	LNUCADO2
		Primary Tactical:HAPA CO TAC	Alternate Tactical: WHITE 2 Air to Air	::AIR TAC
	Fround: CALCORD			
		11:56:14	JNEAL	LittleCAD02
DE	06/20/2010			
			KWATSOH	LHUCADO1



Incident Name: SODA CANYON RD SODA\_CANY

Event Number: 19005172

### Detail Report-All Segments

RTQ	06/20/2010	12:07:10	KWATSON	LNUCADO1
E1493	06/20/2010	12:07:14	NATSON	LNUCADO1
E213	00/20/2010	12:01:14	AMELSON	IMOCADDI
AIQ	06/20/2010	12;25:17	HATSON	LHUCAD01
E1493	06/20/2010	12:25:17	KWATSON	LNGCAD01
CLOSE	06/20/2010	12:25:26	RWATSON	LHUCADO1



California Department of Forestry and Fire Protection

Interagency Report of Incident and Dispatch Action

Incident Number: 10-CALNU 005148

Incident Name: SODA Event Number: 10006454

### Detail Report-All Segments

City:         30DA_CANTO         County:         NAPA         Map Page:         409_G6           Loc Con:         Loc Con:         Agency:         CANFA         Dispatch Ec           Latitude:         18.400401         Agency:         CANFA         Dispatch Ec           Longitude:         -122.293258         Jurisdiction:         CANFA         Battalion:           Legal:         03_TOSR ROWN         DPA Agency:         CALMU         Resp. Area:           UIN:         10_561711_4250478         Atom:         Atom:	te: 9 1416 N19
Longitude: -122.293258 Jurisdiction: CAMPA Battalion: Legal: 03_T06N_R04W_M DPA Agency: CALMU Resp. Area:	1416
Legal: 03_T06N_R04H_H DPA Agency: CALMU Resp. Area:	
	175 9
UTM: 10 561711 4250478 Atom:	*
	H19
LEGAL 03_TOEM_RO4M_M 0	
Seporting Party Information	<del></del>

Caller Name:	RIAN	Caller Phone:	530 945 6926
Caller Loc:		Call Source;	911

## Incident Type/Response Information

Incident	Type:	FIRE,	WILDLAND	Response	Plan:	FWL6
Dispatch	Level:	a		Response	Level:	1

### Incident Date/Time Summery

į	Incident Call Rec.;	07/19/2010	19:36:27			
į	Incident Keystroke:	07/19/2010	19:36:27	Personnel ID	CAD	Workstation
1	Incident Entry:	07/19/2010	19:37:48	MCRABTRE		LNUCADO2
1	Incident Dispatch:	07/19/2010	19:38:59	THEREADO		LNUCAD04
ı	Incident Closed:	07/19/2010	21:21:17			

#### Fire Information

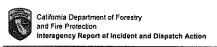
Status:	Contained:					
fine Suemary:						
WAI	DSP	znr.	2160	AAC	CLS	
19:37.48	19:38.59	19:42.14	19:52.38	21:20.36	21:21.17	



Incident Name: SODA Event Number: 1006654

## Detail Report-All Segments

Unit Status Do	tails			
AA140		•		
pur 19:38:58	ENR 19:46:26	ดหร 19:53:27	RTG 19:56:32	AIQ 20:08:25
81411				
DSP 19:38:58	2NA 19:42:27	ONS 20:00:04	AIQ 20:58:24	
C104				
DSP 19:38:59	ENR 19:45:38	RTQ 19:53:53	AIQ 20:05:01	
CH213	_			
ENR 19:42:14	DSP 19:42:14	RTQ 19:55:59	AIQ 20:00:56	
CPT216				,
ENR 19:46:06	DSP 19:46:06	RTQ 19:56:06	AIQ 20:00:56	
D1442				
DSP 19:38:59	ENR 19:43:19	RTQ 19:55:00	AIQ 21:20:36	
D1446	<b>'</b>		<del></del>	•
DSF 19:38:59	ENR 19:43:32	RTQ 19:54:53	ATQ 20:05:07	
DEL1	· <del></del>	L	· · · · · · · · · · · · · · · · · · ·	•
DSP 19:38:59	EHR 19:51:39	RTQ 19:55:46	AIQ 20:00:49	
DELZ			·	•
DSP 19:38:59	ENR 19:51:54	RTQ 19:55:46	AIQ 20:00:49	
21454				•
D5P 19:38:59	2HR 19:43:11	RTQ 19:54:17	AIQ 20:35:47	
E1470		•	·····	
DSP 19:38:59	ENR 19:43:05	RTQ 19:58:40	AIQ 20:38:07	
E1479			······································	
D5P 19:38:59	EHR 19:43:24	RTQ 19:54:32	AIQ 20:24:54	
#1482		·	h	
DSP 19:36:59	ENR 19:43:18	RTQ 19:54:26	AIQ 19:57:25	
E1493	***************************************	•	<u> </u>	
987 19:38:89	ENR 19:42:41	0%5 19:52:38	ATQ 21;17;43	
2216				•
ENR 19:44:35	DSF 19:44:35	RTQ 19:54:02	A10 20:01:58	
<b>225</b>				



Incident Number: 10-CAINU 005148
Incident Name: SODA

Incident Name: SODA Event Number: 10006454

psp 19:38:59	ENR 19:42:35	OHS 19:52:38	RTQ 20:34:20	ATO 20:50:40		
P1424					•	
ENR 19:44:27	DSP 19:44:27	ONS 19:56:19	AIQ 20:58:12			
PTL16			<u> </u>			
DSP 19:52:34	nnn 19:52:34	RTQ 19:54:43	AIQ 21:06:32			
185		·····	***************************************			
DSP 19:38:59	ENR 19:46:26	RTQ 19:56:29	AIQ 20:08:25			
T86			<del></del>			
DSF 19:38:59	ENR 19:46:26	RTQ 19:56:29	AIQ 20:08:25			
<b>T</b> 90		····	4			
05P 19:38:59	ENR 19:52:12	RTQ 19:56:29	A10 20:04:51			
Vol13			······································			
DSP 19:38:59	A10 19:44:45					
VOL16	·	,				
DSP 19:38:59	AIQ 19:44:43					
HT16		•				
DSP 19:38:59	ENR 19:47:14	RTQ 19:55:67	AIQ 20:23:57			
Incident Remar) 07/19/2010 19: 07/19/2010 19:	52:54 1/4	<u>L</u>	erlines slon rat	E OF SPREAD		MCRABTRE MCRABTRE

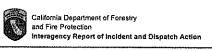


Incident Number: 10-CALNU 005148
Incident Name: SODA

Event Number: 10006454

#### Detail Report-All Segments

LOCVER 07/19/2010 19:37:26 NCRABTRE LNUCADO2  ENTRY 07/19/2010 19:37:40 HCRABTRE LNUCADO2  SUGDEF 07/19/2010 19:37:50  SUGG 07/19/2010 19:37:50  O7/19/2010 19:37:50  O7/19/2010 19:37:50  O7/19/2010 19:37:50  O7/19/2010 19:37:50  O7/19/2010 19:37:50  O7/19/2010 19:37:50  Alternate: E12.*(EMD1)83, E21.*(EMD1)83, E27.*(EMD1)818, E1453.*(EMD1)823, KOH1.7(CRM1)818, E1450.*(EMD1)818, E1450.*(EMD1)823, KOH1.7(CRM1)818, E1450.*(EMD1)823, KOH1.7(CRM1)818, E1450.*(EMD1)823, KOH1.7(CRM1)818, E1450.*(EMD1)823, KOH1.7(CRM1)818, E1450.*(EMD1)823, KOH1.7(CRM1)818, E1450.*(EMD1)83, E27.*(EMD1)85, E16.*(EMD1)86, DEL4[CRM1]818, E1450.*(EMD1)823, KOH1.7(CRM1)818, E1450.*(EMD1)823, KOH1.7(CRM1)818, E1450.*(EMD1)823, KOH1.7(CRM1)818, E1450.*(EMD1)823, KOH1.7(CRM1)818, E1450.*(EMD1)823, KOH1.7(CRM1)818, E1450.*(EMD1)823, KOH1.7(CRM1)818, E1450.*(EMD1)84,	REC	05/10/00/0	10.35.65	***************************************		
### D7/19/2010 19:37:50  #### D7/19/2010 19:37:50  ###################################	REC	01/19/5010	19:36:51		Marber	LNUCAD02
SUGGE	LOCVER	07/19/2010	19:37:26		MCRABTRE	LNUCADO2
SUGG	ENTRY	07/19/2010	19:37:48		MCRABTRE	LHUCADO2
Primary: B1411.X, Alido[A/A]#1, T05[A/T3]#1, T06[A/T3]#1, T00[A/T3]#2, C104.+[MEL2]#3, VOLI3[VOL]#1, E1491.+[EM03]#2, E154.+[EM03]#2, WILGOVI#1, E1491.+[EM03]#6, D1442.+[EM03]#6, D1442.+[EM03]#6, D1442.+[EM03]#6, D1442.+[EM03]#6, D1442.+[EM03]#6, P1491.*[EM03]#6, P1491.*[EM03]#7, P1491.*[EM03]#	SUGDEF	07/19/2610	19:37:50			
El493-4 EMG3 #2, E25.4 EMG3 #2, WI16 WTL #2, El470.4X EMG3 #1, D1446.4 E	SUGG	67/19/2010	19:37:50			
Nearby: E1472.XT(ENG3]#2, E216[ENG3]#7, DEL5.T[CRN1]#18, E1453.X[ENG3]#23, RCN1.T[CRN1]#23, RCN1.T[CRN1]#23, RCN1.T[CRN1]#23, RCN1.T[CRN1]#23, BUGG	E1493.+{ENG3} VOL16[VOL]#7 PRVDUTT[PRV]	#2, %25.+{% , E1454.+{EXG #99	901]#2, WT16[W/T1]: 33]#11, 21470.+X{E	#2, E1479.+[ENG3]#6, E	1482.+(ENG3)#6, D1442.+(DOE2}#	δ,
Alternate: E12.+[ENG1]#3, E212.+[ENG1]#3, E27.+[ENG1]#5, E26.+[ENG1]#6, DEL4[CRN1]#18, Z1450.+ [ENG3]#19, E1460.+[ZRG3]#22, Z1465.+[ENG3]#22, D1441.+[DOZ3]#22  EXPTER 07/19/2010 19:38:39  Pending event expixed after 1 HIN  FEEGA 07/19/2010 19:38:39  Pending event expixed after 1 HIN  FEEGA 07/19/2010 19:38:39  MCRABTER ENUCADO2  COMMANDIANEA CO FIRE:5 Primary Tactical:NAPA CO TAC Alternate Tactical:HBITE 2 Air to Air:AIR TAC  & Air to Ground:CALCORD  DSF 07/39/2010 19:38:59  MCRABTER LNUCADO2  INCH 07/19/2010 19:38:59  MCRABTER LNUCADO2  Site Number \$CALNUO05148 Created  DSF 07/19/2010 19:38:59  MCRABTER LNUCADO2  Jurisdiction Number \$CANPAGGI618 Created  DSF 07/19/2010 19:38:59  MCRABTER LNUCADO2  Jurisdiction Number \$CANPAGGI618 Created  DSF 07/19/2010 19:38:59  MCRABTER LNUCADO2  JURISDICTION NUMBER \$CANPAGGI618 Created  DSF 07/19/2010 19:38:59  MCRABTER LNUCADO2  JURISDICTION NUMBER \$CANPAGGI618 CREATED  MCRABTER LNUCADO2  PH411 (ARR) AN140 (AA) R55 (A/73) R56 (A/73) R50 (A/72) C104 (REL2) VOL13 (VOL) E1493 (ENG3) D1446 (D022) DL11 (CNM1) DL12 (CNM1) JURISDICTION NUMBER \$CANPAGGI618  MCRABTER LNUCADO2  PH708 07/19/2010 19:38:59  MCRABTER LNUCADO2  PH708 07/19/2010 19:38:59  MCRABTER LNUCADO2  TNNS 07/19/2010 19:39:40  JGAHAGAN LNUCADO1  NNCTM 07/19/2010 19:39:40  MCRABTER LNUCADO2  TNNS 07/19/2010 19:39:40  MCRABTER LNUCADO2  TNCOM 07/19/2010 19:42:14  MCRABTER LNUCADO2  TNCOM 07/19/2010 19:42:14  MCRABTER LNUCADO2  TNCOM 07/19/2010 19:42:14  MCRABTER LNUCADO2	Nearby: E1472	2 . NT (EDMS) #2		L5.T(CRW1)#18, E1453.X	[ENG3]#23, RON1.7[CRN1]#23,	
FREQA	Alternate: E: [EMG3]#19, E:	12.+(ENG1]#3 1460.+[ENG3]#	, E212.+(ENG1)#3, : 22, E1469.+(ENG3)		NO1}#6, DZL4[CRW1]#18, X1450.+	
Command:NAFA CO FIRE:5 Frimary Tactical:NAFA CO TAC Alternate Tactical:NBITE 2 Air to Air:AIR TAC 6 Air to Ground:CALCORD DSP 07/19/2010 19:38:38						
DSP   07/19/2010 19:36:58   MCRABTRE   LNUCADO2	Command: NAFA	CO FIRE:5		APA CO TAC Alternate		
INCH	DSP	07/19/2010			MCRANTRE	LATICADO2
The color   The	INCH	07/19/2010	19:38:59		MCRABTRE	LNUCAD92
DSP   07/19/2010 19:38:59   MCRABTRE   LNUCADD2	INCN	07/19/2010	19:38:59		MCRABTRE	LifuCab02
CRHG1  WT16 [M/T1] E1479 [RNG3] E1482 [ENG3] D1442 [DOZ2] VOL16 [VOL) E1454 [ENG3] E1470 [ENG3] D1446     CDOZ2] DEL1 (CRM1) DEL2 (CRM1) JURISDICTION NUMBER \$CAMPAGO1618     FRUNTT					NCRAETRE	LNUCADO2
### B1411 THOM 07/19/2010 19:18:59 MCRABTEZ LNUCADO2    PIRE Number 20HE000366 Created	(ENG1) WILE	{W/\$1} E1479	(ENG3) E1482 (ENG	3) D1442 (D022) VOL16	RL2) VOL13 (VOL) E1493 (ENG3) : (VOL) R1454 (ENG3) E1470 (ENG3	225 ) D1446
Fire Number (CNE000366 Created  TRNS 07/19/2010 19:39:00 MCRABTRE UNUCADO2  G/CMD  GIN 07/19/2010 19:39:40 JGAHAGAN UNUCADO1  BODA CANTON RD SODA_CANT> SODA  INCOM 07/19/2010 19:39:49 JGAHAGAN UNUCADO1  NHITE 2  FREDA 07/19/2010 19:42:14 MCRABTRE UNUCADO2  Command: NAPA CO FIRE:5 Frimary Tactical:NAPA CO TAC Alternato Tactical:HBITE 2 Air to Air:AIR TAC  6 Air to Ground:CACORD  DE 07/19/2010 19:42:14 MCRABTRE UNUCADO2		07/19/2010	19:36:59		HCRABTRE	LHUCADO2
TRNS 07/19/2010 19:39:00 MCRABTRE LNUCADO2 0/CMD  GIN 09/19/2010 19:39:40 JGAHAGAN LNUCADO1  BODA CANTON RD SODA_CANT> SODA  INCCMT 07/19/2010 19:39:49 JGAHAGAN LNUCADO1  WHITE 2  FREQA 07/19/2010 19:42:14 MCRABTRE LNUCADO2  Command: NAPA CO FIRE:5 Frimary Tactical:NAPA CO TAC Alternato Tactical:HHITE 2 Air to Air:AIR TAC 6 Air to Ground:CALCOND  DE 07/19/2010 19:42:14 MCRABTRE LNUCADO2					MCRABTRE	LNUCAD02
CIN 07/19/2010 19:39:40 JGRHAGAN LNUCAD01  BODA CANTON RD SODA_CANT> SODA  INCEDT 07/19/2010 19:39:49 JGRHAGAN LNUCAD01  WHITE 2  FREQA 67/19/2010 19:42:14 MCRABTRE LNUCAD02  Command: WAPA CO FIRE:5 Frimary Tactical: WAPA CO TAC Alternate Tectical: WHITE 2 Air to Air: AIR TAC  6 Air to Ground: CACOORD  DE 07/19/2010 19:42:14 MCRABTRE LNUCAD02	TRNS				MCRABTRE	LHUCAD02
INCODET	CIN			···	Jorbagan	Leveaco1
FREQA 07/19/2010 19:42:14 MCRABTRE ENUCADO?  Command:WAPA CO FIRE:5 Frimary Tactical:WAPA CO TAC Alternate Tactical:WHITE 2 Air to Air:AIR TAC  6 Air to Ground:CACORD  DE 07/19/2010 19:42:14 MCRABTRE INUCADO?	INCCM	<del>-</del>			JOANAGAN	LNVCAD01
DE 07/19/2010 19:42:14 MCRABTRE INHURADO2	FREQA Command: NAPA	CO FIRE:5		APA CO TAC Alternate		
			19:42:14		MCRABTRE	ENUCADO2
ENR 07/19/2010 19:42:27 MCRASTRZ ENUCADO2 81411	ENR	07/19/2010	19:42:27		MCRASTRZ	ENUCADO2
ENR 07/19/2010 19:42:35 HCRABTRE INUCADO2	ZHR	07/19/2610	19:42:35		HCRASTRE	LNUCAD02
ENR 07/19/2010 19:42:41 KCRANTRE INUCADO2	SHR	07/19/2010	19:42:41		MCRABTRE	LNUCADO2
ENR 07/19/2010 19:43:05 HCRABTRE LMUCAD02 E1470	EHR	07/19/2010	19:43:05		HCRABTRE	LNUCAD02



Incident Number: 10-CALNU 005148

Incident Name: SODA Event Number: 10006454

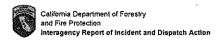
Detail Report-A	ll Segments	
ENR 07/19/2010 19:43:11	MCRABTRE	LHUCAB02
E1454		
ENR 07/19/2010 19:43:18	MCRABTRE	LNUCADO2
E1482		
PLCREQ 07/19/2010 19:43:18	PENGELBE	LNUCADO3
Req#:. Temporary ID:LNU54.001. Item:A/A. Catalog:Fixed Wing	Air Tactical. When	
Reeded:2010-07-19/19:42:58. Agency proference:. Place with:	CALNCC, FAR:, ROS notified.	
ROSRFR 07/19/2010 19:43:18	Fengelar	LNUCADO3
Fill requests sent for: AA140		
ENR 07/19/2010 19:43:24	MCRABIRE	LNUCAD92
ELATS		
ENR 07/19/2010 19:43:32	MCRABTRE	LNUCAD02
D1446		
PLCREQ 07/19/2010 19:43:37	FENGELBE	LHUCADOS
Req#:. Temporary ID:LNU54.002. Item:A/T3. Catalog:Airtanker	Type 3 (Multi-Engine). When	
Needed:2010-07-19/19:43:24. Agency preference:. Place with:	ALNCC. FAR: ROS notified.	
PLCREQ 07/19/2010 19:43:37	Yengelbe	LNUCAD03
Req8: Temporary ID:LNU54.003, Item: A/T3, Catalog: Airtanker	Type 3 (Multi-Engine). When	
Needed:2010-07-19/19:43:24. Agency proference:. Place with: ROSEFR 07/19/2010 19:43:37		1
	Fengelse	LNUCADO3
Fill requests sent for: T85,786  ZHR 07/19/2010 19:43:39		
D1442	MCRABTRE	LNUCAD02
PLCRNUM 07/19/2010 19:43:42	CISWKS	CISHKS
Req#:A-0001 assigned to temporary ID:LNU54.001. CAD-CIS 07/19/2010 19:43:42		
STRTUSK 07/19/2010 19:44:03 Unit C104 Status timer expixed after 5 MIN		
STATUSX 07/19/2010 19:44:03		
Unit AA140 Status timer expired after 5 MIN		
STATUSX 07/19/2010 19:44:03		
Unit DEL2 Status timer expired after 5 MIN		
STATUSX 07/19/2010 19:44:03		
Unit T85 Status timer expired after 5 MIN		
STATUSX 07/19/2010 19:44:03		
Unit TB6 Status timer expired after 5 MIN		
STATUSX 07/19/2010 19:44:03		
Unit T90 Status timer expired after 5 MIN		
STATUSX 07/19/2010 19:44:03		
Unit VOL13 Status timer expired after 5 MIN		
STATUEX 07/19/2010 19:44:03		······································
Unit VOLIS Status timer expired after 5 MIN		
STATUSK 07/19/2010 19:44:63		
Unit W716 Status timer expired after 5 MIN		
STATUSX 07/19/2010 19:44:03		
Unit DELI Status timer expired after 5 MIN		
ROSRFR 07/19/2010 19:44:24		
Fill requests sent for: TB6	Priceias	LHUCADO
PLCREG 07/19/2010 19:44:24	FEHGELBE	LHUCADO 3
Req#: Temporary ID:LNU54.003, Item: Catalog: historker. To	PENGELBE	LHUCADO3
Needed:2010-07-19/19:44:08. Agency profesence:. Flace with:	FENGELBE co 3 (Multi-Engine). When	
Req#: Temporary ID:LNU54.003. Item: Catalog:Airtankor, Ty Needed:2010-07-19/30:44:08. Agency proference: Flace with: FREQA 07/19/2010 19:44:27	PENGELSE po 3 (Hulti-Engine). When CALKCC. FAA: ROS motified. HCRADTRE	LHUCAD83
Nonded:2010-07-19/19:44:08. Agency proference: Flace with: FREQA 07/19/2010 19:44:27 Command:NAPA CO FIRE:5 Primary Tactical:NAPA CO TAC Alter	PENGELSE po 3 (Hulti-Engine). When CALKCC. FAA: ROS motified. HCRADTRE	LHUCAD83
Nonded:2010-07-19/19:44:08. Agency proference: Flace with: FREQA 07/19/2010 19:44:27	PENGELSE po 3 (Hulti-Engine). When CALKCC. FAA: ROS motified. HCRADTRE	LHUCAD83



Incident Name: SODA Event Number: 10006454

#### Detail Report-All Segments

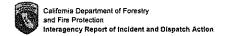
DE 07/19/2010 19:44:27	MCRASTRE	LHUCADO2
P1424 (PRV)	FARADIRE	PROCUDOS
FREQR 07/19/2010 19:44:35	MCAABTRE	LNUCADO2
Command: NAPA CO FIRE: 5 Primary Tactical: HAPA CO TAC Alternate Tactical: WHIT		
6 Air to Ground: CALCORD	MAL DO MALIMER 1	
DE 07/19/2010 19:44:35	HCRABTRE	LNUCAD02
E216 (ENG3)		
CAD-CIS 07/19/2010 19:44:38		pollrosi
Event Identifiers: CAD: LNU, Ago: CANPA, Event #:10006454, Request #:A-0002,	CAD temp Id: LNU54.00	-
Kind/Type needed:, Qual. needed:, Cat descr: , Cat Xlat: NO CAT, Ross Text: ,		
Requesting User Age:, Req. User:, Fill resource Ros ID: , Ros Name: , Res ETI	);, Res ETA:, Coll	
phone:, Remarks:		
PLCRHUM 07/19/2010 19:44:38	CIEWKS	CISWES
Req#:A-0002 assigned to temporary ID:LNU54.003.	***************************************	
AIQ 07/19/2010 19:44:43	HCRABTRE	CHUCADO2
VOL16		
AIQ 07/19/2010 19:44:45	MCRAETRE	LHUCAD92
AOTT3		
PLCREQ 07/19/2010 19:45:16	Fengelbe	LHUCADO3
Reqf: Temporary ID:LNU54.004. Item: A/T. Catalog: Airtankor, Any Type, When Needed: 2010-07-19/19:44:26. Agency preference: Place with: CAMEU, YAA: STS, RC	to marified	
Reserve 07/19/2010 19:45:16	PENGELBE	LNUCADO3
1 resources request(s) for A/T placed with CAMEU		
ENR 07/19/2010 19:45:38	MCRAETRE	LANGEADO2
C104		
FREQX 07/19/2010 19:46:06	MCRASTRE	LNUCADO2
Command: NAPA CO FIRE:5 Primary Tactical: NAPA CO TAC Alternate Tactical: NHII		
6 Air to Ground; CALCORD		
DE 07/19/2010 13:46:06	HCRASTRE	LNUCADO2
CPT216 (CPT)		
BNR 07/19/2010 19:46:26	MCRABTRE	LNUCAD02
T05		
ENR 07/19/2010 19:46:26	MCRABTRE	LNUCAD02
TB6		
ENR 07/19/2010 19:46:26	MCRABTRE	LNUCADO2
NA3 40		
ENR 07/19/2010 19:47:14	MCRABIRZ	LNUCADO2
WI16		
ROSCLS 07/19/2010 19:48:48	FENGELBE	inucado3
Place Request Record Closed for CADRequestID LNU54.002		
ZHR 07/19/2010 19:51:39	MCRABIRE	THICYDGS
DEL1		
ENR 07/19/2010 19:51:54	MCRABTRE	LNUCAD02
DEL2		
KNA 07/19/2010 19:52:12	MCRABTRE	LNUCADO2
790		
FREQA 07/19/2010 19:52:34	MCRABTRE	LNUCAD02
Command: HARA CO FIRE: 5 Frimary Tactical: HAPA CO TAC Alternate Tactical: WEI	TE 2 Air to Air:AIR	PAC
6 Air to Ground:CALCORD		4111141444
DR 07/19/2010 19:52:34	MCRABTRE	1NUCADO2
PTL16 (P2L)		
FRPWAME 07/19/2010 19:52:38	MCRABTRE	LHUCAD02
<none>&gt; CHENOWETH, DAN</none>		
ONS 07/19/2010 19:52:39	MCRABTRE	LNUCAD02
Z25 OHS 07/19/2010 19:52:38	HCRABTRE	LNUCADD2
2 2 2 2	HURABERE	PERCYDOX
E1493		



Incident Number: 19-CALNU 905148

Incident Name: SODA Event Number: 10006454

			Detail Report-All Segments	
синс	07/19/2010	19:52:54	MCRABTRE	LHUCAD02
Remarks Stat	ered;			
ONS BA140	07/19/2010	19:53:27	HCRABTRE	LNUCADO2
PRIUNIT	07/19/2010	16:53:20	THERCADO	LHUCADO4
21493	21,22,200	*******	2-101/02/-0	2,,,,,,,,,,,,,,,,,,,,,,,,,,,,,,,,,,,,,,
PRIUNITX	07/19/2010	19:53:49	THEREADO	LNUCADO4
81411				
RTQ	07/19/2010	19:53:53	MCRABTRZ	LNUCADO2
C104				
RTQ	07/19/2010	19:54:02	MCRASTRE	LNUCADO2
E216				
RIQ	07/19/2010	19:54:17	MCRABURE	LHUCADO2
RI454	07/19/2010	38187797	MCRABERE	LWUCADO2
£1482	01/19/2010	29:34:20	MCKAGTRZ	LNOCADUZ
RTQ	07/19/2010	19:54:32	MCRABTRE	LNUCADO2
E1479	. , , •		amenty rate & PMI	
RTQ	07/19/2010	19:54:43	MCRABTRE	ENUCADO2
PTL16				
RTQ	07/19/2010	19:54:53	MCRAGITE	LNUCADO2
D1446				
RTQ	07/19/2010	19:55:00	MCRABTRE	LNUCADO2
D1442				
RTO	07/19/2010	19:55:07	HCPASTRE	LHUCAD02
WT16	09 14 6 7604 8	**:**		
RTQ DEL2	07/19/2010	19:55:46	MCRABIRE	THOCMDO5
RTO	07/19/2010	19:55:46	HCRABTRZ	1NUCADO2
DELI	**********			44.44.44
RTQ	07/19/2010	19:55;59	MCRABTRE	LNUCADO2
C#213				
aro	07/19/2010	19:56:06	NCRABTRY	LNUCAD02
CPT216				
ONS	07/19/2010	19:56:19	HCRABTRE	LHUCADO2
P1424				
RTQ T85	07/19/2010	19:56:29	MCRABTRE	LNUCADO2
RTO	07/19/2010	19:56:29	MCRABTRE	LNUCADO2
T06				
RTQ	07/19/2010	19:56:29	MCRAETRE	LHUCAD02
790				
RTQ	07/19/2010	19:56:32	MCRABTRE	LHUCAD02
AA140				
CHNG	07/19/2010	19:56:51	MCRASTRE	LNUCADO2
Remarks An		10-25-08		
ATQ E1482	07/19/2010	TA12.1152	HCRABTRE	LNUCAD02
RTO	07/19/2010	19:58:40	MCRASTRE	LHUCADO2
21470	0,,15,1510	50.40	Weight	MINAMAE
ONS	07/19/2010	20:00:04	MCRABTRE	LHUCAD02
B1411				
PIR	07/19/2010	20:00:49	PCRASTRE	LAUCADO2
DEL2 DEL1				
AIQ	07/19/2010	20:00:56	MCRABTRE	LNUCADO2
CH213 CPT2	16			



Incident Name: SODA Event Number: 10006454

### Detail Report-All Segments

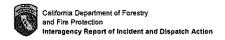
Detail Report Air Seg	11101113	
A1Q 07/19/2010 20:01:58	HCRABTRE	LNUCADO2
E216		
AIQ 07/19/2010 20:04:51	Fengelbe	LHUCAD03
T90		
AIQ 07/19/2010 20:05:01	<b>FENGELBE</b>	LHUCADU3
C104		
AIQ 07/19/2010 20:05:07	jarhagan	LNUCADÓI
D1446		
ROSCLS 07/19/2010 20:07:40	joahagan	LNUCAD01
Place Request Record Closed for RequestNumber A-0002		
ROSCLS 07/19/2010 20:07:40	JGAHAGAN	LHUCADOI
Place Request Record Closed for RequestNumber A-0001		
ROSCLS 07/19/2010 20:07:45	Joanagan	LNUCAD01
Place Request Record Closed for CADRequestID LNU54.004		
AIQ 07/19/2010 20:08:25	jghrgan	LAUCADO1
AR140 T85 T86		
AIQ 07/19/2010 20:23:57	MCRABTRE	LNUCAD01
WT16		
STATUSK 07/19/2010 20:24:21		
Unit E1454 Status timer expired after 35 MIN		
STATUSX 07/19/2010 20:24:33		
Unit E1479 Status timer expired after 30 MIN		
STATUSX 07/19/2010 20:24:45	<del> </del>	
Unit PTL16 Status timer expired after 30 MIN		
RIQ 07/19/2010 20:24:54	MCRABTEE	LNUCADO1
E1479		
STATUSK 07/19/2010 20:25:03		
Unit D1442 Status timer expired after 30 MIN		
STATUSK 07/19/2010 20:28:45		
Unit E1470 Status timer expired after 30 MIN		
RTQ 07/19/2010 20:34:20	MCRABTRE	LAUCADO1
E25		
AIQ 07/19/2016 20:35:47	ncrabtre	LNUCADO1
21454		
ATQ 07/19/2010 20:38:07	MCRABTRE	LNUCADO1
E1470		
ATQ 07/19/2010 20:50:40	MCRABTRE	LNUCADOI
R25		
A1Q 07/19/2010 20:58:12	MCRABTRE	LNUCADO1
P1424		
AIQ 07/19/2010 20:58:24	MCRABTRE	LNUCADO1
81411		
AIQ 07/19/2010 21:06:32	MCRABTRE	LNUCAD01
PTL16		
ATQ 07/19/2010 21:17:43	MCRABTRE	LNUCAD01
<b>Z1493</b>		
AAC 07/19/2010 21:20:36	TMERCADO	LHUCADO4
RIQ 07/19/2010 21:20:36	THERCADO	LNUCADO4
D1442		
FAPHANE 07/19/2010 21;21:15	TMERCADO	LHUCADO4
CHENOWETH, DAN> HAWAS		
CLOSE 07/19/2019 21:21:17	THERCADO	LHUCADO4



Incident Number: 10-CALMU 006093

Incident Hame: SODA Event Number: 10007593

Location:	SODA CANTON STORE	8 4006 SILVE	NADO TRE , SODA C	интон	Apartuent	£;
Lo Cross:	RAMP			Hi Cross:	•	
City:	SODA_CANYO	County:	napa	Map Page	: 429_G4	
Loc Com:						
Latitude:	38.357345		Agency:	CANPA	Dispatch fone	; 9
Longitude:	-122.287605		Jurisdiction	САНРА	Battalion:	1416
Legal:	55 TO 64 NO 41 H		DPA Agency:	CALNU	Resp. Area:	N19
UNM:	10 562242 4245705			·····	Atom:	N19
LEGAL	22_T06N_R	04H_M		B		
eporting Pas	rty Information					
Caller Name	9:				Caller Phone:	
Caller Loc:					Call Source: NAPA	
	e/Response Informat	ion			Call Source: NAPA	
	e/Response Informat			Response Plan:	Call Source: NAPA	
ncident Type	e/Response Informat /pe: FIRE, WILDI			Response Plan: Response Level:		***************************************
ncident Type Incident Ty Dispatch Le Scident Date	e/Response Informat /pe: FIRE, WILDI EVel: E e/Time Summery			•	PWL6	
ncident Type Incident Ty Dispatch Le scident Dete Incident Ca	e/Response Informat /pe: FIRE, WILDI svel: H e/fime Summary all Rec.;	AND		Response Lavel:	24L6 1	
ncident Type Incident Ty Bispatch De Scident Date Incident Co Incident Ke	e/Response Informat /pe: FIRE, WILDI nvel: B e/Time Summary all Rec.: pystroke: 08/16/	AND 2010 17:35:1:	3	Response Lavel:	PWL6 1 CAD Vo.	rkstation
neident Type Incident Ty Dispatch Le Scident Date Incident Ca Incident Ke Incident En	e/Response Informat /pe: FIRE, WILDI avel: B /filmo Summery all Rec.: avstroke: 08/15/ ncry: 09/16/	2010 17:35:1: 2010 17:36:2:	3	Response Level:  Personnel ID  MSELMI	EWI.6  1  CAD WO. LINU	rkstation CADO2
neident Type Incident Ty Dispatch Le Scident Date Incident Ca Incident Ke Incident Er Incident Di	e/Response Informat  /pe: FIRE, WILDI  Svel: R  e/Time Summery  111 Rec.:  Pystroke: 08/15/  ntry: 09/16/ ispatch: 08/16/	2010 17:35:1: 2010 17:36:2: 2010 17:36:4:	3 6	Response Lavel:	EWI.6  1  CAD WO. LINU	rkstation
ncident Type Incident Type Dispatch Le scident Dets Incident Ca Incident Ke Incident Er Incident Di Incident Ci	*/Response Informat  /pe: FIRE, WILDI  /pe: FIRE, WILDI  // In Summery  all Rec.:  // pystroke: 08/16/  // firey: 08/16/  // losed: 08/16/	2010 17:35:1: 2010 17:36:2:	3 6	Response Level:  Personnel ID  MSELMI	EWI.6  1  CAD WO. LINU	rkstation CADO2
Incident Type Incident Type Dispatch Le Encident Date Incident Ca Incident Ka Incident Encident Encident Di	*/Response Informat  /pe: FIRE, WILDI  /pe: FIRE, WILDI  // In Summery  all Rec.:  // pystroke: 08/16/  // firey: 08/16/  // losed: 08/16/	2010 17:35:1: 2010 17:36:2: 2010 17:36:4: 2010 19:14:3i	3 6 1 8	Response Level:  Personnel ID  MSELMI	TML6 1 CAD NO. LANG	rkstation CADO2
ncident Type Incident Typ Dispatch Le Beident Determinent Co Incident Ke Incident Ef Incident Ef Incident Ci Incident Ci Incident Ci Incident Ci Incident Status:	*/Response Informat  /pe: FIRE, WILDI  /pe: FIRE, WILDI  /pe: Branch  /fine Summery  sll Rec.:  /pystroke: 08/16/  fity: 08/16/  losed: 08/16/  tion	2010 17:35:1: 2010 17:36:2: 2010 17:36:4:	3 6 1 8	Response Level:  Personnel ID  MSELMI	EWI.6  1  CAD WO. LINU	rkstation CADO2
Incident Type Incident Type Dispatch betweeth Detection Incident Co Incident Ke Incident En Incident Di Incident Co Incident C	*/Response Informat  /pe: FIRE, WILDI  /pe: FIRE, WILDI  /pe: Branch  /fine Summery  sll Rec.:  /pystroke: 08/16/  fity: 08/16/  losed: 08/16/  tion	2010 17:35:1: 2010 17:36:2: 2010 17:36:4: 2010 19:14:3i	3 6 1 8	Response Level:  Personnel ID  MSELMI	TML6 1 CAD NO. LANG	rkstation CADO2



Incident Name: SODA Event Number: 10007593

### Detail Report-All Segments

Unit Status Dota	114		
AA140			
DSP	ACK	QIA	
17:35:40	17:40:45	17:41;45	
B1416			
DSP	ons l	aio 1	
17:36:40	17:41:10	18:06:13	
C104			
DSP	ACK	arg 1	
17:36:40	17:40:45	17:41:45	
D1442			
pse ]	aro	!	
17:36:40	17:43:23	AIQ 17:49:07	
D1446			
psp	I	(	
17:36:41	RTQ 17:43:42	AIQ 17:49:21	
DEL1			
	1		
DSP 17:36:40	AIQ 17:42:25		
DEL4			
DSP 17:36:40	ATQ 17:42:25		
#1450	······································		i
DSP	RTO	AIQ	
17:36:40	17:43:34	17:49:11	
21454			
DSP	AIQ		
17:36:41	17:43:23		
E1470			
DSP	eur.	RTQ 1	grk
17:36:40	17:41:59	17:45:08	16:19:27
R1479		·	<del></del>
DSP	ಸ್ವರ	ATQ	
17:36:40	17:42:55	18:19:17	
Z1482	··············		•
bsv	RTQ	NIQ	ļ
17:36:40	17:42:34	18:19:17	
<b>\$25</b>		······································	'
DSP	ENR	ONS	AOS   RTQ   AIQ
17:36:40	17:41:51	17:44:35	18:06:16 18:23:09 19:14:27
PRVDUTY			······································
Day	AIQ		
17:36:41	17:36:42		
785		1	
DSP	ACK	AIQ	
17;36:40	17:40:45	17:41;45	
796			



Incident Number: 10-CALMU 006093
Incident Number: SODA
Event Number: 10007593

ACE 17:49:45	A1Q 17:41:45
	1
ACK 17:40:43	AIQ 17:41:45
	1
QZK	1
17:43:38	<u> </u>
	_
AIQ	
17:43:36	j
Ato	1
1/:43:27	J
6:26 IN T	THE ORCHARD
	17:40:45  ACK 17:40:45  AIQ 17:43:38  AIQ 17:43:38



Incident Name: SODA Event Number: 10007593

#### Detail Report-All Segments

LOCVER 08/16/2010 17:35:37	MSEJAT	LNUCAD02
THTRY 00/16/2010 17:36:26	мерты	LNUCADO2
UGDEF 08/16/2010 17:36:29		***************************************
:Uasg 08/16/2010 17:36:29		
rimary: 51416, AA140[A/A]\$1, TES[A	/T3}&1, T86(A/T3]#1, T90(A/T2]#2, C104.+[HEL2]#3, VOL23[VOL]	<b>#1.</b>
	+[ENG3]#5, DEL1[CRH1]#5, E1450.+X[ENG3]#6, E1479.+[ENG3]#6,	•
	DL15[VDL]#7, WT15[W/T1]#8, E1454.+[ENG3]#11, D1446.+[DOE2]#1	7,
PRVDUTY[PRV]#99 SUGG 08/16/2010 17:36:29		
	]#6, E1459[ENG3]#17, KON4.T[CRW1]#23	
sugg 08/16/2010 17:36:29	) + 0, Elegatura   Ele   None: Elevaties	
	1]#5, #26.+[ENG1]#6, DEL2[CRW1]#11, DEL6[CRW1]#11, #1467.+	
(ENG3]#17, E1493.+x(ENG3]#17, DEL3[		
FREQA 08/16/2510 17:36:40	MISSIM	LNUCADO2
Command:NAPA CO FIRE; 5 Primary Tac 6 Air to Ground; CALCORD	tical:NAPA CO TAC Alternate Tactical:WRITE 2 Air to Air:AY	R TAC
DSP 08/16/2010 17:36:40	MSRIMI	LNUCADO2
Cnone>> SODA CANTON STORE SODA_C	λ	
INCH 06/16/2010 17:36:41	MSELIC	LHUCADO2
Site Number \$CALHU006093 Created		
INCN 08/16/2010 17:36:41	MSELMI	LNUCAD02
Jurisdiction Number \$CAMPA001869 Cr	exted	
DSP 08/16/2010 17:36:41	мзялит	LNUCADO2
	T86 (A/T3) T90 (A/T2) C104 (HEL2) VOL13 (VOL) E25 (ENG1) DEI	
	50 (ENG3) E1479 (ENG3) E1482 (ENG3) D1442 (DOZ2) VOL16 (VOL)	WI15
(W/T1) E1454 (ENG3) D1446 (DOE2) PR PRIUNIT 08/16/2010 17:36:41	VDUTY (PRV) JURISDICTION HUMBER \$CAMPACO1869 MSELMI	LNUCAD02
81416	FAD DANCA	DRUCKDU2
TRMS 08/16/2010 17:36;41	MSELAT	LMUCADO2
6/CHD		MA COMPUL
INCN 08/16/2010 17:36:41	MSELMI	
		LNUCADO2
Fire Number \$0NE000477 Created		inucado2
• •	MSZIMI	LNUCADO2
Fire Number \$CNECOD477 Created	MSELMI	
Fire Number \$ONEOOD477 Created ATO 06/16/2010 17:36:42 PRVDUTY	MSELAT FENGELOS	
Fire Number \$ONEOOD477 Created ATO 06/16/2010 17:36:42 PRVDUTY		LNUCADO2
Fire Number \$0NE000477 Created ATQ 08/16/2010 17:36:42 PRYPUTY CTH 08/16/2010 17:39:16* SODA CASHON STORK SODA_CA> SODA		LNUCADO2
Fire Number \$0NE000477 Created AIQ 08/16/2010 17:36:42 PRVDUTY CIH 08/16/2010 17:39:16 SODA CANYON STORE SODA CA> SODA INCCME 08/16/2010 17:40:03	FENGRLSE	LNUCADO2
Fire Number \$0NE000477 Created AIQ 06/16/2010 17:36:42 PRVDUTY CIH 06/16/2010 17:39:16* SODA CAHYON STORE SODA CA> SODA INCCMT 08/16/2010 17:40:03 WHITE FIRE 2	FENGRLSE	LNUCADO2
Fire Number \$0NE000477 Created ATQ 06/16/2010 17:16:42 PRYDUTY CTH 06/16/2010 17:39:16* SODA CANYON STORK SODA_CA> SODA INCCM: 08/16/2010 17:40:03 WHITE FIRE 2 ACK 08/16/2010 17:40:45*	Fengelsk Fengelse	LAUCADO4
Fire Number \$0NE000477 Created ATQ 08/16/2010 17:36:42 PRVPUTY CTH 08/16/2010 17:39:16* SODA CASHON STORE SODA_CA> SODA INCCM 08/16/2010 17:40:03 WHITE FIRE 2 ACK 08/16/2010 17:40:45* AAA140	Fengelsk Fengelse	LNUCADO4
Fixe Number \$0NE000477 Created AIQ 08/16/2010 17:36:42 PRYDUTY GIH 08/16/2010 17:39:16 SODA CANTON STORE SODA_CA> SODA INCCM: 08/16/2010 17:40:03 WHITE FIRE 2 ACK 08/16/2010 17:40:45 AAN140 ACK 08/16/2010 17:40:45	FENGELSE  FENGELSE  MSELMI	LNUCADO 4  LNUCADO 4  LNUCADO 4  LNUCADO 2
Tire Number 30NE000477 Created ATQ 08/16/2010 17:36:42 PRIVDUTY  CTH 08/16/2010 17:39:16 SODA CANYON STORM SODA CA> SODA INCCEM: 08/16/2010 17:40:03 HNITE FIRE 2 ACK 08/16/2010 17:40:45 AAA440 ACK 08/16/2010 17:40:45	FENGELSE  FENGELSE  MSELMI	LNUCADO2  LNUCADO4  LNUCADO4  LNUCADO2
Fire Number 30NE000477 Created ATQ 08/16/2010 17:16:42 PRYDUTY CTH 08/16/2010 17:39:16 SODA CANFON STORK SODA_CA> SODA INCCK: 08/16/2010 17:40:03 WHITE FIRE 2 ACK 08/16/2010 17:40:45 AAA140 ACK 08/16/2010 17:40:45 PSO 08/16/2010 17:40:45 ACK 08/16/2010 17:40:45 ACK 08/16/2010 17:40:45 ACK 08/16/2010 17:40:45	FENGELSE  FENGELSE  MSELET  MSELET	LNUCADO2  LNUCADO4  LNUCADO4  LNUCADO2  LNUCADO2
Fire Number \$0NE000477 Created ATQ 08/16/2010 17:36:42 PRYPUTY CIH 08/16/2010 17:39:16* SODA CANYON STORE SODA_CA> SODA INCCHC 08/16/2010 17:40:03 WHITE FIRE 2 ACK 08/16/2010 17:40:45 AAA140 ACK 08/16/2010 17:40:45 T90 ACK 08/16/2010 17:40:45 T90 ACK 08/16/2010 17:40:45	FENGELSE  FENGELSE  MSELET  MSELET	LNUCADO2  LNUCADO4  LNUCADO4  LNUCADO2  LNUCADO2
Tire Number 30NE000477 Created A2Q 08/16/2010 17:36:42 PRIVULTY CIH 08/16/2010 17:39:16 SODA CANFON STORM SODA CA> SODA INICCH: 08/16/2010 17:40:03 WHITE FIRE 2 ACK 08/16/2010 17:40:45 AAA140 ACK 08/16/2010 17:40:45 290 ACK 08/16/2010 17:40:45 786 ACK 08/16/2010 17:40:45	FENGELSE  FINGELSE  MSZLMI  MSZLMI  MSZLMI	LNUCADO2  LNUCADO4  LNUCADO4  LNUCADO2  LNUCADO2  LNUCADO2
Tire Number 30NE000477 Created ATQ 08/16/2010 17:16:42 PRYDUTY CTH 08/16/2010 17:39:16 SODA CANTON STORM SODA_CA> SODA THICCHE 08/16/2010 17:40:03 WHITE FIRE 2 ACK 08/16/2010 17:40:45 AALI40 ACK 08/16/2010 17:40:45 T85 T86 08/16/2010 17:40:45 T86	FENGELSE  FINGELSE  MSZLMI  MSZLMI  MSZLMI	LNUCADO2  LNUCADO4  LNUCADO4  LNUCADO2  LNUCADO2  LNUCADO2
Fire Number \$0NE000477 Created ATQ 08/16/2010 17:36:42 PRYDUTY CTH 08/16/2010 17:39:16* SOBA CANFON STORM SODA_CA> SODA INCCM* 08/16/2010 17:40:03 WHITE FIRE 2 ACK 08/16/2010 17:40:45* AAA140 ACK 08/16/2010 17:40:45* TSSSSSSSSSSSSSSSSSSSSSSSSSSSSSSSSSSSS	FENGELSE  FENGELSE  MSELMI  MSELMI  MSELMI  MSELMI  MSELMI	LNUCADO2  LNUCADO4  LNUCADO2  LNUCADO2  LNUCADO2  LNUCADO2
Tire Number 30NE000477 Created A2Q 08/16/2010 17:36:42 PRIVUTY CTH 08/16/2010 17:39:16 SODA CASHON STORK SODA_CA> SODA INICCH: 08/16/2010 17:40:03 WHITE FIRE 2 ACK 08/16/2010 17:40:45 AAA140 ACK 08/16/2010 17:40:45 T86 ACK 08/16/2010 17:40:45	FENGELSE  FENGELSE  MSELMI  MSELMI  MSELMI  MSELMI  MSELMI	LNUCADO2  LNUCADO4  LNUCADO4  LNUCADO2  LNUCADO2  LNUCADO2  LNUCADO2
Fire Number \$0NE000477 Created ATQ 08/16/2010 17:16:42 PRYDUTY CTH 08/16/2010 17:39:16 SOBA CAMPON STORM SODA_CA> SODA INCCM: 08/16/2010 17:40:03 WHITE FIRE 2 ACK 08/16/2010 17:40:45 AAA140 ACK 08/16/2010 17:40:45 T36 ACK 08/16/2010 17:40:45	FENGELOE  FENGELOE  MSZLMI  MSZLMI  MSZLMI  MSZLMI  MSZLMI  MSZLMI  MSZLMI	LNUCADO2  LNUCADO4  LNUCADO4  LNUCADO2  LNUCADO2  LNUCADO2  LNUCADO2  LNUCADO2  LNUCADO2
Tire Number 30NE000477 Created A2Q 08/16/2010 17:36:42 PRIVUTY CTH 08/16/2010 17:39:16 SODA CASHON STORK SODA_CA> SODA INICCHE 08/16/2010 17:40:03 WHITE FIRE 2 ACK 08/16/2010 17:40:45 AAA140 ACK 08/16/2010 17:40:45 T86 C104 ORS 08/16/2010 17:40:45 T818 T818 T818 T818 T818 T818 T818 T81	FENGELOE  FENGELOE  MSZLMI  MSZLMI  MSZLMI  MSZLMI  MSZLMI  MSZLMI  MSZLMI  MSZLMI	LNUCADO2  LNUCADO4  LNUCADO4  LNUCADO2  LNUCADO2  LNUCADO2  LNUCADO2  LNUCADO2  LNUCADO2
Fire Number 30NE00D477 Created AIQ 08/16/2010 17:36:42 PRIVDUTY CIH 08/16/2010 17:39:16 SODA CAHFON STORE SODA CA> SODA INCCHE 08/16/2010 17:40:03 HHITE FIRE 2 ACK 08/16/2010 17:40:45 AAX140 ACK 08/16/2010 17:40:45 PSO BI416 STATUSX 08/16/2010 17:41:40 Unit 01446 Status times expired act	FENGELOE  FENGELOE  MSZLMI  MSZLMI  MSZLMI  MSZLMI  MSZLMI  MSZLMI  MSZLMI  MSZLMI	LNUCADO2  LNUCADO4  LNUCADO4  LNUCADO2  LNUCADO2  LNUCADO2  LNUCADO2  LNUCADO2  LNUCADO2
Fire Number 30NE00D477 Created ATQ 08/16/2010 17:36:42 PREVDUTY CTH 08/16/2010 17:39:16 BODA CANFON STORE SODA_CA> SODA INICCHE 08/16/2010 17:40:03 WHITE FIRE 2 ACK 08/16/2010 17:40:45 PSO 08/16/2010 17:40:45 PSO 08/16/2010 17:40:45 PSO 08/16/2010 17:40:45 RCK 08/16/2010 17:40:45	FENGELOE  FENGELOE  FENGELOE  MEELMI  MEELMI  MEELMI  MEELMI  MEELMI  MEELMI  MEELMI	LNUCADO2  LNUCADO4  LNUCADO4  LNUCADO2  LNUCADO2  LNUCADO2  LNUCADO2  LNUCADO2  LNUCADO2



Incident Number: 10-CALNU 006093

Incident Name: SODA Event Number: 10007593

Detail Report-An deginents		
STATUSX 08/16/2010 17:41:40		
Unit DEL4 Status timer expired after 5 MIN		
STATUSK 08/16/2010 17:41:40	• • • • • • • • • • • • • • • • • • • •	
Unit E1450 Status timer expired after 5 HIN		
STATUSE 08/16/2010 17:41:40		
Unit D1442 Status timer expired after 5 MTN		
STRTUSK 08/16/2010 17:41:41		
Unit WT15 Status timer expired after 5 MIN		
STATUSK 08/16/2010 17:41:41		
Unit VOL16 Status times expired after 5 HIN		
STATUSX 0B/16/2010 17:41:41		
Unit VOL13 Status timer expired after 5 MIR		
STATUSK 08/16/2010 17:41:41		
Unit E25 Status timer expired after 5 MIN		
STATUSK 08/16/2010 17:41:41		
Unit E1482 Status timer expired after 5 MIN		
STATUSX 06/16/2010 17:41:41		
Unit E1479 Status timer expired after 5 MIN		
STATUSX 08/16/2010 17:41:41		
Unit E1470 Status timer expired after 5 MIN		
STATUSX 08/16/2010 17:41:41		
Unit E1454 Status timer expired after 5 MIN		
AIQ 08/16/2010 17:41:45	FENGELBE	LNUCADO4
AA140 T90 T86 T85 C104	***************************************	########
ENR 08/16/2010 17:41:51	FENGELBE	LHUCADO4
E25	JENGELEE	WAR CARDON
ENR 09/16/2010 17:41:59	FENGELDE	LNUCAD04
Z1470	* PAGETOR	ZNUCADON
ATQ 09/16/2010 17:42;25	MSELHI	LHUCADO2
DELI DELI	PISCEPT	THICHIOS
RTQ 08/16/2010 17:42:34	FENGELBE	LNUCADO4
E1482	a truck truck	DNUCADU4
RTQ 08/15/2010 17:42:55	FENGELBE	LHUCADO4
E1479	LEAGETRE	ANGCADO4
RTQ 08/16/2010 17:43:14	FENGELBE	LNUCADO4
X1450	**************************************	THOURDOA
RTQ 08/16/2010 17:43:23		
D1442	Pengelbe	LHUCADO4
A1Q 08/16/2010 17:43:23	7.2.2.2.2	
21454	MSETMI	LHUCADO2
NIQ 08/16/2010 17:43:27		
	FENGELBE	LNUCADO4
WX15 AXQ 08/16/2010 17:43:38		
	PENGELBE	INUCAD64
VOL16 VOL13 RTO 08/16/2010 17:43:42		
	Pergelbe	LNUCADO4
D1446		
FRPNAME 08/16/2010 17:44:35	AAMARO	LHUCAD01
<none>&gt; CHENCHETE, DAN</none>		
ONS 08/16/2010 17:44:35	AAMARO	LHUCADO1
225		
RTQ 08/16/2010 17:45:08	некімі	LNUCADO2
£1470		
A10 08/16/2010 17:49:07 D1442	KREIMI	LHUCADO2
AIQ 08/15/2010 17:49:11	мѕетыт	TWICKDOX



Incident Name: SODA Event Number: 10007893

AZQ	08/16/2010	17.46-04		
	08/18/2010	17:49:21	MSZLHI	LNUCADO2
D2446				
AIQ	08/16/2010	16:06:13	MSELMI	LNUCADO2
B1416				
ROS	08/16/2010	18;06:16	MSELMI	LNUCADQ2
2.25				
STATUSK	08/16/2010	18:12:34		
Unit E1482	Status times e	expired after 30 MIN		
STATUSE	08/16/2010	18:12:58		
Unit E1479	Status timer e	expired after 30 MIN		
STATUSK	08/16/2010	18:15:10		
Unit 21470	status timer e	expired after 30 MIN		
AIQ	09/16/2010	18:19:17	ма <b>ег</b> ₩	LNUCADO2
21462 E147	9 E1470			
RTQ	08/16/2010	18:23:09	MSELM	LNUCAD02
E25				
STATUSK	08/16/2010	18:53:10		
Unit E25 3	tatus timer exp	sized after 30 MIN		
AIQ	08/16/2010	19:14:27	MCRABTRE	LNUCAD02
125				
AAC	08/16/2010	19:14:27	MCRABTRE	LNUCAD02
CLOSE	08/16/2010	19:14:38	HCRABIRE	LNUCADG2
REC			MSEIMI	LHUCADO2

ļ				
			•	
-				
_				
_				
[				
- [				
-				
*				



Incident Number: 11-CALMU 000034
Incident Name: SODA CAMYON RD RAPA

Event Number: 11000036

d Dispatch Action

# **Detail Report-Segment Summary**

Incident Location			Incident 5	tatus: CL8
Location: 1080 SODA CANYON RD , Lo Cross: 4000 BLK SILVERADO TH City: MAPA Cou Loc Com:		Hi Cross: Map Page:	Apartment: FELIZ RANCH RD 429_G_4	
Latitude: 30.359921 Longitude: -122.284999 Legal: 15_706N_R04W_M UTM: 10 562457 4245992	Agency: Jurisdiction: DPA Agency:	Canpa Canpa Calnu	Dispatch Zone: Battalion: Resp. Area: Atom:	9 1416 H19 H19
LEGAL 15_TO 6N_RO4W_1	<b>x</b> 0			and the state of t
eporting Party Information				
Caller Hame: Caller Loc:			Caller Phone: Call Source: NRPA	
ncident Type/Response Information	an			
Final Incident Type: MEDICAL Dispatch Level: L	Initial Response Plan: MED3	Incident Type: Re	HEDICAL esponse Level: 1	
ncident Date/Time Summary				
Incident Call Rec.: Incident Keystroke: 01/01/2011 Incident Entry: 01/01/2011 Incident Dispatch: 01/01/2011	20:48:46 20:48:51	Personnel ID JNEAL JNEAL	CAD Works INUCA INUCA	D02
Incident Closed: 01/01/2011 ire Information	21:30:27			
	ntained:		Controlled:	
	Enowith		Total Acres Burned	:
Time Summary:				
WAI DSF	ONS AAC 56.02 21:30.10	CLS 21:30.27		
Unit Status Details 125				
	NQ 30:10			
OL13				
DSP AIQ 20:48:51 21:14:09				
Incident Remarks:				
01/01/2011 20:48:46				JVEAL



Incident Number: 11-CALNU 000570
Incident Name: SODA CANXON RD NAPA

Event Number: 11000753

ncident Loc	ation				Inclo	ient Status: CLS
Location:	1080 SODA CANYO	RI RD NAPA			Apart	ment:
Lo Cross:	4000 BLK SILVER	ADO TRL		Hi Cross:	FELIZ RANCH	RD
City:	napa	County:	napa	Map Page:	429_G_4	
Loc Com;						
Latitude:	38.359921		Agency:	CANPA	Dispacch	Zone: 9
Longitude:	~122.284999		Jurisdiction:	CANPA	Battalion	: 1416
Legal:	15_T06N_R04W_M		DPA Agency:	CALMU	Resp. Are	a: N19
UTM:	10 562467 42459	92			Atom:	1/1.9
LEGAL	15_7061_	RO4W_M	G			
eporting Pa	rty Information					
Caller Name	: HAPA				Caller Phone:	
Caller Loc:					Call Source:	napa
ncident Typ	e/Response Info	emation .				
	lent Type: MEDIC			Incident Type	: MEDICAL	
Dispatch Le		Respon	se Plan: MED3		lesponse Level:	1
	e/Time Summary					
Incident Ca						
	ystroke: 01/24			Personnel 1D	CAD	Workstation
Incident En		/2011 18:13:		eputman		LNUCAD01
Incident Di	•	/2011 18:13:		mseini		LNUCAD01
Incident CI		/2011 19:13:	51			
ire Informs	Clon					
Status:		Contained			Controlled:	
Fire Report Investigati	: Person: on Report Perso	HAWKS, ST	EVE		Total Acres B	urned :
Time Sumpary	r: 1					
WAI	DSP	ENR	ONS	AAC	CLS	
18:13.29	18:13.36	18:16.31	18:20.12	19:13.47	19:13,51	
Unit Status 25	Details					
DSP 18:13:36	ENR 18:16:31	ONS 18:20:12	RTQ 18:43:36	AIQ 19:13:47		
OL13		***************************************	***************************************			
DSP 18:13:36	AIQ 18:20:14					•
Incident Rez	parka:				<del></del>	
1/24/2011		35.00 miles				SPUTMAN



Incident Number: 11-CALNU 001323

Incident Name: SODA Event Number: 11001851

## **Detail Report-Segment Summary**

Location: Lo Cross: City: Loc Com:	3396 SODA CANTON RD ,NAPA DRIVEWAY NAPA County: ANTICA WINERY,3700 SODE	napa	Hi Cross: Map Page:	Apartment: DEAD-END 409_G_1	
~	38.434883 -122.294985 22_T07N_R04W_M 10_561531_4254303	Agency: Jurisdiction: DPA Agency:	CANPA CANPA CALNU	Dispatch Eone: Battalion: Resp. Area: Atom:	9 1416 F26 N26
LEGAL	22_T07N_R04W_M	Ø			

Reporti	ng Pi	irty	Inco	OZMA:	tion

Caller Name: page 200	Caller Phone:
Caller Loc:	Call Source:

### Incident Type/Response Information

Final Incident Type: FIRE,	RESIDENTIAL Initial	Incident Type: FIRE,	RESIDENTIAL
Dispatch Level: L	Response Plan: <b>FSR3</b>		Level: 1

## Incident Date/Time Summary

1	Incident Call Rec.:				
i	Incident Keystroke:	02/21/2011	13:47:17	Personnel ID	CAD Workstation
	Incident Entry:	02/21/2011	13:48:26	SPUTMAN	INUCAD01
1	Incident Dispatch:	02/21/2011	13:49:06	MCRABTRE	LNUCADO1
-	Incident Closed:	02/21/2011	19:54:55		

# Fire Information

Status:	Contained:	Controlled:
Fire Report Ferson:	HAKALA, JEFF	Total Acres Burned :
Investigation Report Person:		

Time	Summary:

WAI	DSP	ACK	enr	ONS	AAC	CLS	
13:48.26	13:49.06	13:52.10	13:53.24	14:07.05	19:54.51	19:54.55	



Incident Number: 11-CALNU 001676 Incident Name: SODA CANYON RD NAPA

Event Number: 11002335

cident Lo	cation				Incident St	atus: CLS
Location: Lo Cross: City: Loc Com:	1080 SODA CAN 4001 BLK SILV NAPA		napa	Hi Cross: Map Page:	Apartment: FELIZ RANCH RD 429_G_4	
Latitude: Longitude: Legal: UTM:	38.359921 -122.284999 15_T06N_R04W_ 10_562467_424		Agency: Jurisdiction: DPA Agency:	Canpa Canpa Califu	Dispatch Zone: Battalion: Resp. Area: Atom:	9 1416 H19 H19
LEGAL	15_70	SM_RO4W_M	o			
eporting P	erty Informati	on				
Caller Nam Caller Loc					Caller Phone; Call Source; NAPA	
Final Inci Dispatch L	dent Type: MED	TCAL Respon	Initial nse Flan: MED3	Incident Type	: MRDICAL espanse Level: 1	
Incident C	all Rec.: Ceystroke: 03/ Stry: 03/ Ispatch: 03/ Losed: 03/	08/2011 10:42 08/2011 10:42 08/2011 10:42 08/2011 11:10	:39 :54	Personnel ID MSELMI MSELMI	CAD Works LNUCAT LNUCAT	002
Status: Fire Repor		Contained CHENOWETE	•	<del></del>	Controlled: Total Acres Burned	:
Time Summar WAI 10:42.39	DSP 10:42.54	ENR 10:45.18	ONS 10:49.01	AAC 11:10.49	CLS 11:10.59	
Dnit Status 225 DSP 10:42:54 /OL13 DSP 10:42:54	ENR 10:45:18 AIQ 10:49:04	ONS 10:49:01	RTQ 11:06:10	ATQ 11:10:49		
Incident Ro	marks: 10:42:39	Distribution de la constance	annata na connetti			MSELMI



Incident Name: SODA CANYON RD HAPA

Incident Number: 11-CALNU 802396

Event Number: 11003260

Interagency Report of Incident and Dispatch Action Event Number: 1100

## **Detail Report-Segment Summary**

Incident Location			Incident	Status: CLS
Location: 1080 SODA CANYON RD ,NAFA Lo Cross: 4001 BLK SILVERADO TRL City: NAFA County: Loc Com:	NAPA	Hi Cross: Map Page:	Apartment FELIZ RANCE RD 429_6_4	ŧ
Latitude: 38.359921 Longitude: -122.28499 Legal: 15_T06N_R04W_M UTM: 10 562467 4245992	Agency: Jurisdiction: DPA Agency:	Canpa Canpa Calhu	Dispatch Zone: Battalion: Resp, Area: Atom:	: 9 1416 N19 N19
LEGAL 15_TOEN_RO4W_M	(	)		
Reporting Farty Information				
Caller Name: Caller Loc:			Caller Phone: Call Source:	
Incident Type/Response Information			WITHOUT	
Final Incident Type: MEDICAL  Dispatch Level: L Resp Incident Date/Time Summary	Initia Ponse Plan: MED3	l Incident Type:	MEDICAL esponse Level: 1	
		Personnel ID MSELMI MSELMI	CAD Work LNUC LNUC	AD02
Status: Contain Fire Report Person: CHENOWE Investigation Report Ferson:		., . ,	Controlled: Total Acres Burned	1:
Time Summary:  WAI DSP ENR 22:57.52 22:57.56 23:01.09	ONS 23:04.02	AAC 23:19.17	CLS 23:19.21	
Unit Status Details				
DSP ENR CNS 22:57:56 23:01:09 23:04:02	AIQ 23:19:17			
VOL13  DSP AIQ 22:57:56 23:01:17				
Incident Remarks: 03/29/2011 22:57:52				MSELMI



Incident Number: 11-CALMU 002499
Incident Name: SODA

Event Number: 11003394

Lo Cross:	ation 1900 SODA CANYON LOMA VISTA DR YOUNTVILLE	RD ,NAPA County:	NAPA	Hi Cr Map l		Apartment: SODA SPRINGS RD 408_J_6	Status: CLS
Loc Com:							
Latitude:	38,387950		Agency:	CANPA	•	Dispatch Zone:	9
Longitude:	-122.202413		Jurisdiction:	CANPA		Battalion:	1416
Legal:	20_T06N_R04W_M		DPA Agency:	CALNU		Resp. Area:	N19
UTM:	10 562669 424910	4				Atom:	N19
LEGAL	10 TOSH R	04W M		)			
		_					
eporting Pa	rty Information						
Caller Name	, ECC				Cá	ller Phone:	
Caller Loc:					Ca	11 Source: ECC	
ncident Typ	e/Response Infor	zation					
Final Incid	ent Type: MEDICAL		Initia	i Incident	Type:	MEDICAL	
Dispatch Le			se Plan: MED3			ponse Level: 1	
	e/Time Surmary						
Incident Ca						***************************************	* - * - * * * * * * * * * * * * * * * *
	ystroke: 04/02/2			Personnel	ID	CAD Work	
Incident En		2011 15:42:		SBRAVO		THAC	
Incident Di	•	2011 15:42:		SBRAVO		LNUCI	ND03
Incident CI		2011 16:35:	57				
ire Informa	CLON			****			
Status:		Contained	<b>:</b>		(	Controlled:	
Fire Report	: Person:	MACDONALD	, MATT			Total Acres Burned	±
	on Report Person	1					
Investigati							
	r: 1	***************************************					
Investigati Time Summary WAI	Vi Dap	ENR	l ons	AAC	1	crs [	



Incident Number: 11-CALNU 003127 Incident Name: SODA CARYON RD NAPA Event Number: 11004335

### **Detail Report-Segment Summary**

Location: 1080 SODA CANYON RD , HARA Lo Cross: 4001 BLK SILVERADO TRL City: NARA County:		man.		dent Status:	cus
Lo Cross: 4001 BLK SILVERADO TRL			Apaz	tment:	
Loc Com:	Napa	Mi Cross Map Pag			
Latitude: 38.359921 Longitude: -122.284999 Legal: 15_TOSN_ROWN_M UTM: 10 562467 4245992	Agency: Jurisdiction: DPA Agency:	CANPA CANPA CALNU	Dispatch Battalio Resp. Ar Atom:	n: 1416	
LEGAL 15_TO 6H_RO4W_M	ō				
Reporting Party Information					
Caller Name: NAPA Caller Loc:			Caller Phono: Call Source:	Napa	
Incident Type/Response Information				***************************************	
	initial onse Flan: MED3	Incident Ty	oe: MEDICAL Response Level:	1	
Incident Date/Time Summary Incident Call Rec.;	<del> </del>				************
Incident Keystroke:         04/28/2011         20:1           Incident Entry:         04/28/2011         20:1           Incident Dispatch:         04/28/2011         20:1           Incident Closed:         04/28/2011         20:4	7:57 B:01	Personnel ID SBRAVO SBRAVO	CA	D Workstation LMUCADO1 LMUCADO1	
Pire Information					
Status: Contains Fire Report Person: BENGUERE Investigation Report Person:	ed: EL, JUSTIN		Controlled: Total Acres l	Burned :	
Time Summary:					
WAI DSP ENR 20:17.57 20:18.01 20:20.24	ONS 20:25.40	AAC 20:47.32	CLS 20:47.37		
Unit Status Details					
DSP ENR CNS 20:18:01 20:20:24 20:25:40	AIQ 20:47:32	-			
PTL13	······································				
DSF ENR ONS 20:22:05 20:22:05 20:29:03	AIQ 20:47:32				
VOL13					
DSP AIQ					
20:18:01 20:18:41					



Incident Number: 11-CALNU 003441 Incident Name: SODA CANYON RD NAPA

Event Number: 11004722

Lo Cross: 1	320 SODA CANYON 199 BLK SHADY O APA		NAPA	Hi Cre Map F		Apartment: STA DR	•
Longitude: - Legal: 1	8.371263 122.282980 5_T06N_R04W_M 0 562634 424725	2	Agency: Jurisdiction: DFA Agency:	CANPA CANPA CALNU	Batt	atch Zone: alion: . Area:	9 1416 N20 N20
LEGAL	15_T06N_R	04# <u>H</u>	0				***********
	ty Information						
Callor Loc:	/Response Inform				Caller Pho Call Source		
Final Incide Dispatch Lev	nt Type: FIRE,	FALSE ALARM	Initial se Plan: MED3	Incident	Type: FIRE, RE Response Le		ALARM
Incident Key Incident Ent	patch: 05/10/2 sed: 06/23/2	2011 3:56: 2011 3:58:	35 26 23	Personnel JHEAL SBRAVO	ŢD.	CAD Work: INUCAI INUCAI	001
Incident Key. Incident Ent Incident Dis Incident Clo. Fire Informat. Status: Fire Report	stroke: 05/10/: ry: 05/10/: patch: 05/10/: sed: 06/23/: ion	2011 3:56: 2011 3:58: 2011 4:01: 2011 10:45: Contained PRIVETT	35 26 23 57	jneal	Controlle	iauca Iauca	901 902
Incident Key. Incident Ent Incident Dis Incident Clo. Fire Informat. Status: Fire Report	stroke: 05/10/: ry: 05/10/: patch: 05/10/: sed: 06/23/: ion  Parson: n Report Person	2011 3:56: 2011 3:58: 2011 4:01: 2011 10:45: Contained PRIVETT	35 26 23 57	jneal	Controlle	inuca inuca d:	901 902



Incident Humber: 11-CALNU 005295 Incident Name: SODA CANYON RD NAPA

Event Number: 11007084

## **Detail Report-Segment Summary**

ncident Location			Inci	dent Status:	CLS
Location: 3366 SODA CANYON RD ,NAPA Lo Cross: DRIVEWAY City: NAPA County: Loc Com:	нара	Hi Cross: Map Page:	DEAD-END	tment:	
Latitude: 38.435029 Longitude: -122.295462 Legal: 22_TOTK_RO4M_M UTM: 10_561490_4254319	Agency: Jurisdiction: DPA Agency:	CANPA CANPA CALNU	Dispatch Battalio Resp. Ar Atom:		
LEGAL 22_T07N_R04W_M	0			,	
Reporting Party Information			·		
Caller Name: NAPA Caller Loc: Incident Type/Response Information			Caller Phone: Call Source:	нара	
Final Incident Type: MEDICAL	Initial se Plan: <b>MED3</b>	Incident Type	: MEDICAL desponse Level:	: 1	
Incident Call Roc.: Incident Keystroke: 07/09/2011 9:25: Incident Entry: 07/09/2011 9:26: Incident Dispatch: 07/09/2011 9:26: Incident Closed: 07/09/2011 10:12: Fire Information	10 :14	Personnel ID SBRAVO SBRAVO	CA	D Workstation LNUCAD02 LNUCAD02	
Status: Contained Fire Report Person: BASQUE, B Investigation Report Person:			Controlled: Total Acres	Burned :	
Time Summary:  WAY DSP ENR 9:26.10 9:26.14 9:29.12	ONS 9:54.48	AAC 16:12,20	CLS 10:12.29		
Unit Status Details				***************************************	
DSP ENR ONS 9:26:14 9:29:12 9:54:48	AIQ 10:12:20				
DSF AIQ 9:26:14 9:27:10					
Incident Remarks: 07/09/2011 9:26:10	Anna ann an Aire			SBRAV	0



Interagency Report of Incident and Dispatch Action

Incident Number: 11-CALNU 006428 Incident Name: SODA CANYON RD NAPA

Event Number: 11008484

ncident Location	Incident Status: CLS
Location: 1110 SODA CANYON RD ,NAPA Lo Cross: FELIZ RANCH RD City: NAPA Loc Com:	Apartment: HI Cross: 1199 BLK SHADY OAKS DR Map Page: 429_G_4
### ##################################	diction: CANPA Battalion: 1416
LEGAL 15_TOGR_ROAM_M	0 .
Reporting Party Information	
Caller Name: NAPA Caller Loc:	Callex Phone: Call Source: NAPA
Incident Type/Response Information	
Final Incident Type; MEDICAL Dispatch Level: M Response Flan.	Initial Incident Type: HEDICAL : MED3 Response Level: 1
Incident Date/Time Summary Incident Cail Rec.:	· · · · · · · · · · · · · · · · · · ·
Incident Keystroke: 08/15/2011   13:43:59	Personnel ID CAD Workstation SPUTMAN LAUCABOL SPUTMAN LAUCABOL
Tire Information	
Status: Contained:	Controlled:
Fire Report Person: BASQUE, BEN Investigation Report Person:	Total Acras Burned :
	NS AAC CLS
13:44.30   13:44.47   13:49.12   13:5	51.25 14:28.19 14:28.27
Unit Status Details	
DSF ENR CNS AT 13:44:47 13:40:12 13:51:25 14:2	IQ 88:19
VOL13	
DSP AIQ 13:44:47 13:51:29	
Incident Remarks: 08/15/2011 13:44:30	SPUTMAN



DSP

6:34.22

ENR

6:34.25

ONS

7:49.59

Incident Number: 11-CAING 006603

Incident Name: SODA Event Number: 11008703

### Detail Report-All Segment

					Incident S	
Lo Cross:	3090 SODA CANYO HAPA	,	NAPA	Hi Cross: Map Page		
Longitude: Legal:	38.430064 -122.301474 28_T07M_R04W_M 10_560969_42537	64	Agency: Jurisdiction: DPA Agency:	Canpa Canpa Calnu	Dispatch Zone: Battalion: Resp. Area: Atom:	9 1416 N26 N26
LEGAL	28_T07N_	RO4W_M		)		
Caller Loc:						
Final Incid	e/Response Info	WILDLAND			Call Source: 911	
Final Incid Dispatch La	dent Type: FIRE. evel: H e/Time Summary	WILDLAND Respon	se Plan; FWL6			
Final Incid Dispatch La	tent Type: FIRE, evel: H  te/Time Summary til Rec.: 08/20 evstroks: 08/20 etry: 08/20 spatch: 08/20	WILDLAND Respon	se Plan; FWL6 17 17 44 58		FIRE, WILDLAND	D02
Final Incic Dispatch Le Incident Dat Incident Ca Incident Ke Incident Sn Incident Di Incident Ci Fire Informa	dent Type: FIRE.  svel: H  se/Time Summary  iil Rec.: 08/20  svytroks: 08/20  stry: 08/20  spatch: 08/20  losed: 08/21  ttion	WILDLAND  Respon  /2011 19:17: /2011 19:17: /2011 19:19: /2011 19:20: /2011 13:35:	se Plan; FWL6  17  44  58  28	Personnel ID SPUTMAN TANECHT	e: FIRE, WILDLAND Response Level: 1  CAD Work- LNUCA	D02
Final Incid Bispatch La Incident Dat Incident Ca Incident Ke Incident Di Incident Di Incident Ci Fire Informa Status: Fire Report	tent Type: FIRE, evel: H te/Time Summary til Rec.: 08/20 tvystroke: 08/20 try: 08/20 try: 08/20 tosed: 08/21 ttion CONT	WILDLAND  Respon  /2011 19:17: /2011 19:19: /2011 19:20: /2011 13:35:  Contained WEST, RUS	se Pian; FWL6  17  17  44  58  28  ; 08/20/2011	Personnel ID SPUTMAN TANECHT	e: FIRE, WILDLAND Response Level: 1  CAD Work- LNUCA	D02 D01
Final Incid Bispatch La Incident Dat Incident Ca Incident Ke Incident Di Incident Di Incident Ci Fire Informa Status: Fire Report	tent Type: FIRE, evel: H  te/Time Summary til Rec.: 08/20 evstroks: 08/20 etry: 08/20 etry: 08/20 espetch: 08/20 cosed: 08/21 ttion  CONT  Person: ton Report Perso	WILDLAND  Respon  /2011 19:17: /2011 19:19: /2011 19:20: /2011 13:35:  Contained WEST, RUS	se Pian; FWL6  17  17  44  58  28  ; 08/20/2011	Personnel ID SPUTMAN TANECHT	e: FIRE, WILDLAND RESDONSE LEVEL: 1  CAD Work LINUCA LINUCA COntrolled:	D02 D01

19:39.06 AAC 13:35.20

CLS

13:35.28



Incident Number: 11-CALNU 007370

Incident Name: SODA Event Number: 11009650

Location:	2000 SODA	CANYON	RD / 1000	CHIMNEY ROCK F	D NAPA		Apartment.	,
Lo Cross:					Hi Cros		1000 - 100111	•
Cityı	NAPA		County:	NAPA	Map Pa		5	
Loc Com:						·		
Latitude:	38,394693			Agency:	CANPA		oatch Zone;	
	-122.28961	5		Jurisdiction			talion:	1416
Legal:	03 TOSN RO			DPA Agency:	CALNU		o. Area:	N19
utm:	10 562035		7			āto		NI9
LEGAL .	03	T06H_R	04%_ы		0			
eporting Pa	arty Inform	stion					<del>· · · · · · · · · · · · · · · · · · · </del>	<del></del>
Caller Name						Caller Ph	one:	
Caller Loc						Call Sour	ce: NAPA	
ncident Typ	oe/Response	Infor	mation					
Final Incid	dent Type: 1	ZD, T	RAFFIC COI	LISION Initia	al Incident Ty	pe: MED, TR	AFFIC COLL	ISION
Dispatch L	evel: H		Resp	onse Plan: MTC3	•	Response L	evel: 1	
ncident Dai	te/Time Sum	sary		TT NINVIIIW III			***************************************	***************************************
Incident C								
	eystroke: (			54:17	Personnel II	,	CAD Work	station
Incident E		39/14/	2011 9:5	14:59	RWATSON		LNUCA	AD02
Tanidage "								
	•	09/14/		55:09	TLOVIE		TM003	1D01
Incident C.	losed: (		2011 9:5 2011 11:5		JLOVIE		754003	W01
Incident C.	losed: (				JLOVIE		124003	D01
Incident C. ize Inform	losed: (			57:12	JLOVIE	Controll		<b>1</b> 001
Incident C. ize Inform Status:	losed: (		2011 11:5 Contain	57:12 ed:	JLOVIE		ledi	
Incident C. ize Informa Status: Fire Repor	losed: ( ation  t Person:	9/14/	Contain	57:12 ed:	PLOVIE			
Incident C. ire Inform Status: Fire Repor Investigat	losed: ( ation  t Person: ion Report	9/14/	Contain	57:12 ed:	JLOVIE		ledi	
Incident C. ize Informa Status: Fire Report Investigat Fime Summar	losed: ( ation  t ferson: ion Report	9/14/	Contain NEWBERR	57:12 ed:		Total Ac	ledi	
Incident C. ize Informa Status: Fire Report Investigat Fime Summer WAI	losed:	Person	Contain NEWBERR	oril2	AAC	Total Ad	ledi	
Incident C. ize Informa Status: Fire Report Investigat Fime Summar	losed: ( ation  t ferson: ion Report	Person	Contain NEWBERR	57:12 ed:		Total Ac	ledi	
Incident C. ire Inform Status: Fire Report Investigat Fimo Summar WAI 9:54.55	t Person: ion Report y: psp 9:55.	Person	Contain NEWBERR	oril2	AAC	Total Ad	ledi	
Incident C. ire Inform Status: Fire Report Investigat. Time Summar WAI 9:54.55 Duit Status	t Person: ion Report y: psp 9:55.	Person	Contain NEWBERR	oril2	AAC	Total Ad	ledi	
Incident C. ize Inform Status: Fire Report Investigat Fimo Summar WAI 9:54.59 Dnic Status C1404 DSP	t Ferson: ion Report  y: DSP 9:55:	Person	Contain NEWBERR: ENR 9:58.27	57:12	AAC	Total Ad	ledi	
Incident C. ire Inform Status: Fire Report Investigat Cimo Summar WAI 9:54.59 Unit Status C1404	t Ferson: ion Report  y:  DSP 9:55.	Person	Contain NEWBERR: ENR 9:58.27	57:12	AAC	Total Ad	ledi	
Incident C. ire Inform Status: Fire Report Investigat. Fimo Summar WAI 9:54.59 Dnit Status C1404 DSP 9:55:09	t Ferson: ion Report  y: DSP 9:55:	Person	Contain NEWBERR: ENR 9:58.27	57:12	AAC	Total Ad	ledi	
Status: Fire Report Investigat. Fine Summar WAI 9:54.59 Onic Status C1404 DSP 9:55:09	t Ferson: ion Report  Y:     DSP 9:55.	Person	Contain NEWBERR:  ENR 9:58.27	57:12 ed: x ONS 10:05.55	AAC	Total Ad	ledi	
Incident C. ire Inform Status: Fice Report Investigat. Fimo Summar WAI 9:54.59 Dnit Status C1404 DSP 9:55:09	t Ferson: ion Report  y: DSP 9:55:	Person	Contain NEWBERR: ENR 9:58.27	57:12 ed: X ONS 10:05.55	AAC	Total Ad	ledi	
Incident C. ire Inform Status: Fire Report Investigat. Fino Summar WAI 9:54.59 Dnic Status C1404 DSP 9:55:09	t Person: ion Report  y: DSP 9:55. Details Lincol:	Person	Contain NEWBERR: ENR 9:58.27 AIQ 10:12:26	57:12 ed: X ONS 10:05.55	AAC	Total Ad	ledi	
Incident C. ire Inform Status: Fire Report Investigat. Fino Summar WAI 9:54.59 Dnic Status C1404 DSP 9:55:09	t Person: ion Report  y: DSP 9:55. Details Lincol:	Person	Contain NEWBERR: ENR 9:58.27 AIQ 10:12:26	57:12 ed: X ONS 10:05.55	AAC	Total Ad	ledi	
Incident C. ize Inform Status: Fire Report Investigat. Fine Summar WAI 9:54.59 Pric Status C1404 DSP 9:55:09	t Person: ion Report  y: DSP 9:55. Details Lincol:	Person  38	Contain NEWBERR: ENR 9:58.27 AIQ 10:12:26	57:12  ed:  Y  ONS 10:05.55  AIQ 11:47:24	AAC	Total Ad	red: pres Burned	
Incident C ire Inform Status: Fire Report Investigat: Time Summer WAI 9:54.59 Daie Status CL404 DSP 9:55:09 1470 DSP 9:55:09	t Ferson: ion Report  Y:	Person  38	CONTAIN  CONTAIN  ENR  9:58.27  AIQ  10:12:26  ONS  10:08:13	57:12  ed:  Y  ONS 10:05.55  AIQ 11:47:24	11:56.59	Total Ac	red: pres Burned	
Incident C ire Inform Status: Fire Report Investigat: Time Summer WAI 9:54.59 Daie Status CL404 DSP 9:55:09 1470 DSP 9:55:09	t Ferson: ion Report  Y:	09/14/:	CONTAIN  CONTAIN  ENR  9:58.27  AIQ  10:12:26  ONS  10:08:13	77:12  ed: Y  ONS 10:05.55  AIQ 11:47:24  AOS 10:27:25	11:56.59	Total Ac	red: pres Burned	
Incident C ire Inform Status: Fire Report Investigat. Fine Summer WAI 9:54.59 Drit Status C1404 DSP 9:55:09 1470 DSP 9:55:09 TL13 DSP 9:58:57	t Ferson: t Ferson: ton Report Y:	09/14/:	2011 11:5  Contain  NEWBERR:  ENR 9:58.27  AIQ 10:12:26  ONS 10:05:13	77:12  ed: Y  ONS 10:05.55  AIQ 11:47:24  AOS 10:27:25	AAC 11:56.59	Total Ac	red: pres Burned	
Incident Cire Inform Status: Fire Report Investigat. Fine Summer WAI 9:54.59 Unit Status C1404 DSP 9:55:09 1470 DSP 9:55:09 TL13 DSP	t Ferson: t Ferson: ton Report Y:	09/14/:	2011 11:5  Contain  NEWBERR:  ENR 9:58.27  AIQ 10:12:26  ONS 10:05:13	77:12  ed: Y  ONS 10:05.55  AIQ 11:47:24  AOS 10:27:25	AAC 11:56.59	Total Ac	red: pres Burned	



Incident Number: 11-CALNU 007449 Incident Name: SODA CANTON RD NAPA

Event Number: 11009745

## **Detail Report-Segment Summary**

Incident Loc	cation					Incident :	Status: CLS
Location: Lo Cross: City: Loc Com:	1202 SODA CANYO FELIZ RANCH RD NAPA	N RD , NAPA County:	NAPA	HL Cr		Apartment 1199 BLK SHADY OAK 429_G_3	
Latitudo: Longitude: Legal; UTM:	38,365848 -122,285180 15_T06N_R04W_M 10_562447_42466	50	Agency: Jurisdiction: DPA Agency:	CANPA CANPA CALNU		Dispatch Zone: Battalion: Resp. Area: Atom:	9 1416 H19 W19
LEGAL	15_T06N_	RO4W_M	e	,			
Reporting Pa	arty Information						ANV.L
Caller Name						aller Phone:	
Caller Loc					C	all Source: NAPA	
ncident Ty	oe/Response Info	rmation					
	dent Type: MEDIC			Incident			
Dispatch L		Respon	se Plan: MED3		Re.	sponse Level: 1	
	te/Time Summary						
Incident C	<i>ali Kec.:</i> evstrok <b>e: 09/1</b> 7	/2011 8:42:	10	Personnel	TD.	CAD Work	
Incident E.		/2011 8:42:		JNEAL	20	LNUC	
Incident D				SBRAVO		THICH	
Incident C			54				
ire Inform	ation						
Status:		Contained	•		·	Controlled:	
Fire Repor	t Parson.	BENGUEREL	•			Total Acres Burned	
	ion Report Perso					local Motes Bulled	•
							······································
Time Summax WAI	DSP	ONS	l aac 1	CLS	1		
8:42.45	8:43.06	8:51.21	9:55.50	9:55.54			
			<u> </u>	***************************************			
Doit Status 1454	Details						
DSP 9:01:46	AIQ 9:14:23						
11470							
DSP B:43:06	ONS 8:51:21	AIQ 9:55:50					
VOL13			2				
DSP 8:43:06	ATQ 8:51:28						
Incident Re	marks; 8:42:46			Character (Car	countries.		JNEAL
	NOONS		NATIONAL SPECIAL PROPERTY OF	AND PARTY OF THE P	DESTRUCTION OF	<b>74</b>	



Interagency Report of Incident and Dispatch Action

Incident Number: 11-CALNO 007563 Incident Name: SODA CANYON RD HAPA Event Number: 11009877

Description	Lo Cross: City: Loc Com:	3366 BODA CANYO DRIVEWAY NAPA	ON RD , NAPA County:	нара	Hi Cross: Map Page:	DEAD-END	ertment:	***************************************
### Party Information  #### Caller Name:  #### Caller Name:  #### Caller Flone:  #### Call Source:  #### Call Source:  #### Call Source:  ##### Call Source:  ##### Call Source:  ###################################	Latitude: Longitude: Legai: UTM:	-122.295462 22_T07N_R04W_M	319	Jurisdiction:	Canpa	Battal Resp.	ion;	1416 N26
Call Source:   Call	LEGAL	· 22_x07N	_R04W_M	0				
Caller Loc:								
Prince   P							-	
Final Incident Type: MEDICAL   Initial Incident Type: MEDICAL   Dispatch Level: R   Response Flan: MED3   Response Level: 1						Call Source	:	
Dispatch Level:   Response Flan: MED3   Response Level: 1								
Incident Date/Time Scamary								
Incident Call Rec.			Respon	se Plan: MED3	· · · · · · · · · · · · · · · · · · ·	Response Leve	i; 1	
Incident Keystroke: 09/20/2011 15:00:01   Personnel ID   CAD Workstation   Incident Entry: 09/20/2011 15:00:30   JLOVIE   INUCAD02   Incident Dispatch: 09/20/2011 15:00:56   JLOVIE   INUCAD02   Incident Closed: 09/20/2011 16:31:35								
Incident Entry:			/2011 15:00:	:01	Personnel ID		CAD Works	tation
Incident Closed: 09/20/2011 16:31:35		•						
Status	Incident D	ispatch: 09/20	/2011 15:00:	56	JLOVIE			
Controlled:   Controlled:   Controlled:   Fire Report Person:   CRENOWORTH			/2011 16:31	35				
Fire Report Person:  Investigation Report Person:  Fime Summary:  War DSF ENR ONS AAC CLS 15:00.30 15:00.56 15:03.13 15:22.21 16:31.29 16:31.35  Drit Status Details 2213  ENR DSF ONS RTQ AIQ 15:03:50 15:03:50 15:22:21 15:36:50 16:31:29  225  DSP ENR ONS RTQ AIQ 15:00:56 15:03:13 15:22:21 15:36:50 16:31:29  COL13  DSF AIQ	ire Inform	ation						
Investigation Report Ferson:  Time Summary:  WAI DSP ENR ONS AAC CLS 15:00.30 15:00.56 15:03.13 15:22.21 16:31.29 16:31.35  DRIE Status Details 2213  ZNR DSP ONS RTQ AIQ 15:03:50 15:03:50 15:22:21 15:36:50 16:31:29  125  DSP ENR ONS RTQ AIQ 15:00:56 15:03:13 15:22:21 15:36:50 16:31:29  70L13  DSP AIQ	Status:		Contained	:		Controlled	,	
Investigation Report Ferson:  Time Summary:  NAI DSP ENR ONS AAC CLS 15:00.30 15:00.56 15:03.13 15:22.21 16:31.29 16:31.35  Drit Status Details 2213  22NR DSP ONS RTQ AIQ 15:03:50 15:03:50 15:22:21 15:36:50 16:31:29  225  DSP ENR ONS RTQ AIQ 15:00:56 15:03:13 15:22:21 15:36:50 16:31:29  70L13  DSP AIQ	Fire Report	t Person:	CHENOWORT	H		Total Acre	g Eurned	
WAI	Investigat.	ion Report Pers	on:					•
WAI								
15:00.30	Witness Commence	The Contract of the Contract o		i ouro f		67 B		
Unit Status Details  2213  ZNR DSP ONS RTQ AXQ 15:03:50 15:03:50 15:22:21 15:36:50 16:31:29  225  DSP ENR ONS RTQ AIQ 15:00:66 15:03:13 15:22:21 15:36:50 16:31:29  7013  DSF AIQ {	THE REPORT OF THE PARTY OF THE							
DSP	WAI			1 " 1	<b>I</b>			
15:00:56	WAI 15:00.30 Unit Status 2213	15:00.56 Details	15:03,13	15:22.21	16:31.29			
DSF   XIQ	WAI 15;00.30 Unit Status 1213 ENR 15:03:50	15:00.56 Details	15:03,13	15:22.21	16:31.29			
	WAI 15:00.30 Unit Status 1213 ENR 15:03:50	15:00.56    Details	0NS 15:22:21	15:22.21 RTQ 15:36:50	ATQ 16:31:29			
	WAI 15:00.30 Unit Status 1213 ENR 15:03:50 125 DBP 15:00:56	15:00.56    Details	0NS 15:22:21	15:22.21 RTQ 15:36:50	ATQ 16:31:29			
	WAI 15:00.30 Unit Status 2213 ENR 15:03:50 225 DEP 15:00:56 COL13 DEF	15:00.56    Details	0NS 15:22:21	15:22.21 RTQ 15:36:50	ATQ 16:31:29			



Incident Number: 11-CALMU 007722
Incident Name: SODA

Event Number: 11010066

Interagency Report of Incident and Dispatch Action

## Detail Report-Segment Summary

Incident Loc	ation				Incident i	itatus: CLS
Location:	2441 SODA CANYON RE	,NAPA			Apartment:	.
Lo Cross:	1000 BLK CHIMNEY RO	CK RD		Hi Cross:	DRIVEWAY	1
-	NAPA C	ounty:	NAPA	Map Page:	409_₹_4	1
Loc Com:						l
Latitude:	38,412393		Agency:	CANPA	Dispatch Zone:	9
Longitude:			Jurisdiction:	CANPA	Hattalion:	1416
	34_T07N_R04W_M		DPA Agency:	CALNU	Resp. Area:	¥13
UTM:	10 561538 4251808	~~~~			Atom:	N19
LEGAL	34_T07H_R041	a_̃ਸ	ø			***
Reporting Pa	rty Information					
Caller Name	.:				Caller Phone:	
Caller Loc:					Call Source: MAPA	
	e/Response Informat	ion				
Final Tools	ent Type: MED, TRAE	FIC COLLT	STON Initial	Incident Tuno	: MED, TRAFFIC COLL	Islou
Dispatch Le			e Plan: MTC3		lesponse Level: 1	
	o/Time Summary				···	
Incident Ca						
Incident Ke	ystroke: 09/25/201	1 11:41:	51	Personnel ID	CAD Work	station
Incident En	try: 09/25/201	1 11:43:	03	JNEAL	LNUCI	
Incident Di			26	FENGELBE	INUC	AD02
Incident Cl		1 13:14:	24			
Fire Informa	tion					<del></del>
Status:		Contained:	•		Controlled:	1
Fire Report	: Person;	SCHEPENS			Total Acres Burned	;
Investigati	lon Report Ferson:					
Time Summar						
WAI	DSD	EMR	ONS	AAC }	CLS	
11:43.03	11:45.26 1	1:47.27	11:53.35	13:14.12	13:14,24	
Unit Status 81415	Details					
ENR	psp	ONS	pig			
11:49:38	11:49:38 1	1:53:35	12:21:27			
E1469						
ENR 11:47:27	DSP 11:47:27 1	ONS 1:59:44	AOS 12:19:41	RTQ 12:25:55	AIQ 12:42:38	
225						
DSP 11:47:27	ENR 11:47:27 1	ONS 2:02:56	RTQ 12:28:44	ATQ 13:14:12		
RES12				-		
DSP 11:50:10	ENR 11:50:59 1	RTQ 1:54:09	A10 12:03:19			
VOL13						
DSP 11:45:26	AIQ 11:52:44					



Incident Remarks: 09/30/2011 12:50:40

Incident Number: 11-CAINU 007891 Incident Name: SODA CANYON RD HAPA

JLOVIE

Event Number: 11010290

Cocation: Concerniants Cocation:	1110 SODA CANYO FELIZ RANCH RI HAPA		NAPA	Hi Cross: Map Page:	1199 BLK SH	rtment: DY CAKS DR
Latitude: Longitude: Legal: UTM:	36.361296 -122.284700 15_T06H_R04W_H 10_562492_4246	.45	Agency: Jurisdiction: DPA Agency:	Canpa Canpa Calmu	Dispatch Battalio Resp. Ar Aton:	
LEGAL	15_T06N	RO4W_M	e			
epoxting Pa	rty Information					
Caller Name Caller Loc	· ·				Caller Phone; Call Source:	
ncident Typ	os/Response Inf	rmation				
Dispatch L	dent Type: MEDIC evel: M te/Time Summary		Initial nse Plan: MED3	Incident Type:	MEDICAL esponse Level	: 1
Incident C Incident K Incident E Incident D Incident C ire Inform	eystroke: 09/30 ntry: 09/30 ispatch: 09/30 losed: 09/3	/2011 12:49 /2011 12:50 /2011 12:50 /2011 13:08	:40 :47	Porsonnel ID JLOVIE JLOVIE	CA	D Workstation LNUCADO2 LNUCADO2
Status: Fire Repor		Containe CHRISITS			Controlled: Total Acres	Burned :
Investigat	ion Report Pers	on:				
Time Summax WAI 12:50.40	DSP 12:50.47	ENR 12:52,59	ONS 12:55.35	AAC 13:08.12	CLS 13:08.16	
	: Details	· · · · · · · · · · · · · · · · · · ·				
Unit Status 112						



Incident Number: 11-Cainu 008236 Incident Name: SODA CANYON RD NAPA Event Number: 11010684

## **Detail Report-Segment Summary**

Location:	3366 SODA	Carron	ип мара			Anartm	enti
Lo Cross:	DRIVEWAY	Ç.	iw ,idaii		Hi Cross:	DEAD~END	
	NAPA		County:	NAPA	Map Page:		
Loc Com:	1047		country.		nap rage,	*******	
200 OVI21							
Latitude:	38.435029			Agency: .	CAMPA	Dispatch Z	one: 9
Longitude:		62		Jurisdiction:	CANPA	Battalion:	1416
Legal:	22 TOTH R			DPA Agency:	CALNU	Resp. Arca.	
UTM:	10 561490		9	***************************************		Atom:	N26
LEGAL	22	_T07K_R	104W_H	C		****	
eporting Pa	rty Infor	mation					
Caller Name						Caller Phono:	
Caller Loca						Call Source: W	\PA
ncident Typ		Infor	mation				
		**************	~~~~				
Final Incid		HEDICA			Incident Type:		
Dispatch L			Rospo!	ise Plan: MED3		esponse Level: 1	
ncident Dat		MEALY					
Incident Co		10/10/1	0011 11:10		Personnel ID	010	Workstation
			2011 11:12		CDUNCAN		NOTESTALION NUCADO2
Incident Et			2011 11:13		CDUNCAN		NUCADO2 NUCADO2
Incident Di Incident Ci			2011 11:13 2011 11:50		CDUNCAN	14	NUCADUZ
		10/10/	2011 11:58	: 32			
ire Informa	reion						
Status:			Contained	í;		Controlled:	
Fire Report	c Person:		DCHENOWES	CH.		Total Acres Bul	ned :
investigat.	ion Report	Person	1:				
Time Summar	Y: DSF			ONS	AAC ]	cus I	
WAI 11:13.21	11:13		ENR 11:16.23	11:31.55	11:58.48	11:58.52	
11:13.21	11:13	.48	11;16,23	11:31.55	11:58.48	11:38.52	
Unit Status	Details	7		•			
H13	***************************************	- Carlot					
DSP	[ END	<b>1</b>	ONS	l ato			
11:20:35	11:20		11:31:55	11:50:42			
25				1	•		
DSP	ENF		EMO	AIQ 11:58:48			
11:13:48	11:16	:23	11:38:21	11:58:48			
70L13							
	AIG	. 1					
מפת							
DSP 11:13:40	11:20	:41					
	11:20	:41					
		:41		<del></del>			



Incident Number: 11-CAINU 008553
Incident Name: SODA CANYON RD NAPA

Event Number: 11011087

Interagency Report of Incident and Dispatch Action

Incident Location	n				In	cident Status: CLS
Location: 3540 Lo Cross: DRI City: NAPA Lac Com:	VEWAY	RD ,NAPA County:	napa	Hi Cross Map Page	: DEAD-END	artment:
	.293041 07h_R04W_M 61701 425428		Agency; Jurisdiction: DPA Agency:	CAMPA CANPA CALNU	Dispate Battal Resp. 1 Atom:	
Reporting Party	22_T07N_F	o au Es		,		
Caller Name: Caller Loc: Incident Type/Re	sponse Infor	mation			Caller Phone Call Source:	
Final Incident Dispatch Level Incident Date/Ti	Type: FIRE,	PALSE ALARM	Initia se Flan: MED3	l Incident Typ	e: FIRE, SMOR Response Leve	
Incident Call I Incident Keysti Incident Entry: Incident Dispat Incident Closec Fire Information	roke: 10/22/ 10/22/ ich: 10/22/ i: 10/22/	2011 1:59: 2011 2:06:/ 2011 2:03:	56 49 52	Fersonnel ID SPUTMAN SPUTMAN	(	CAD Workstation IANUCAD01 IANUCAD01
Status: Fire Report Per Investigation i	rson:	Contained: MILLOSOVIC			Controlled: Total Acres	
Time Summary: WAI 2:00.49	DSP ,2:03.52	ENR 2:08.49	ons 2:43.26	жас 3:56.12	CLS 3:56.16	
Unit Status Dat	DSP	IAO	RTQ i	] oia		
2:13:11 E1470	2:13:11	2:13:19	3:21:15	3:39:26		
DSP 2:03:52	ENR 2:08:49	ONS 2:43:26	RTQ 3:22:15	AIQ 3:56:12		
E213	ENR	IAO	RTQ	AIQ		
2:20:49	2:20:49	3:07:22	3:22:15	3:39:26		
DSP 2:03:52	A10 2:13:17					



Incident Number: 11-CALNU 008609 Incident Name: SODA

Event Number: 11011149

# **Detail Report-Segment Summary**

DSP 9:38:03 9:38:00 10:18:31 9:38:00 9:38:00 9:38:00 10:18:31 9:38:00 9:38:00 9:38:00 10:18:31 9:38:30 9:38:30 9:38:30 9:38:30 9:38:30 9:38:30 9:38:30 9:38:30 9:38:30 9:38:30 9:38:30 9:38:30 9:38:3	Incident Loc	eation				Incident	Status: CLS
Loc Cross: DRIVERNX	Location:	3465 SODA CA	NYON RD , NAPA			Apartment	
Cate   Company   Canty:   NAPA	Lo Cross:	DRIVEWAY			Hi Cross:		,
Lacticude: 38.434740	City:	NAPA	County:	NAPA			
Longitude: -122.294031	Loc Com:		•				
Legal: 22_TOTN_ROAW_M	Latitude:	38.434740		Agency:	Canpa	Dispatch Zone:	: 9
10 561615 4254288	Longitude:	-122,294031		Jurisdiction:	CANPA	Battalion:	1416
Reporting Party Information	Legal:	22_207N_R04W	_н	DPA Agency:	CALNU	Resp. Area:	N26
Caller Name: NAPA	UTM:	10 561615 42	54288			Atom:	M3 6
Caller Name: NAFA Caller Loc: Call Source: NAFA Call Source: NAFA Call Call Roc: CAD Norkstation LNCADO1 LNC	LEGAL	22_T0	7n_R04N_M	Ø	i		
Caller Loc:   Call Source: NAFA	Reporting Pa	arty Informat	ion	<del></del>		· · · · · · · · · · · · · · · · · · ·	······································
Princident Type   FA, PERSON			-				***************************************
Final Incident Type: FA, PERSON						Call Source: NAPA	
Dispatch Level: 1	Incident Typ	e/Response I	nformation				
Dispatch Level: L   Response Plan: MIS3   Response Level: 1	Final Incid	dent Type: PA	, PERSON	Initial	Incident Type	MEDICAL	
Incident Call Red:							
Incident Neystroke: 10/24/2011 9:28:05   Personnel ID   CAP Workstation   Incident Entry: 10/24/2011 9:29:10   SPUTMAN   INUCAD01   Incident Dispatch: 10/24/2011 9:29:49   SPUTMAN   INUCAD01   Incident Closed: 10/24/2011 12:02:52	ncident Dat	te/Time Summa	ry	***************************************	***************************************		
Incident Entry: 10/24/2011 9:29:10   SPUTMAN   INUCAD01   Incident Dispatch: 10/24/2011 9:29:49   SPUTMAN   INUCAD01   INUCAD01   Incident Closed: 10/24/2011 12:02:52   Incident Closed: 10/24/2011 12:02:52   Incident Closed:	Incident C	ill Rec.:	· · · · · · · · · · · · · · · · · · ·				
Incident Dispatch: 10/24/2011 9:29:49   SPUTMAN   INUCAD01	Incident Ke	eystroke: 10	/24/2011 9:28	: 05	Personnel ID	CAD Work	station
Incident Closed: 10/24/2011 12:02:52  The Information  Status: Contained: Controlled: Fire Report Person: REA Total Acres Burned: Investigation Report Person:  Time Summary: WAI DSP ENR ONS AAC CLS 9:29.10 9:29.49 9:34.52 9:58.46 12:02.37 12:02.52  DDif Status Details  1405  DSP AV 9:35:03 9:36:00  1416  DSP SHR AIQ 9:38:00 9:38:06 9:48:22  11470  DSP ENR RTQ AIQ 9:35:03 9:37:30 9:52:05 10:18:31  125  DSP SP SP SNR	Incident E	ntry: 10	/24/2011 9:29	:10	Sputman	LMUC	ADO1
Status:	Incident D.	ispatch: 10	/24/2011 9:29	149	Sputman	TMOC	AD01
Status:   Contained:   Controlled:   Fire Report Person:   REA	Incident C.	losed: 10	/24/2011 12:02	:52			
Fire Report Person:  Threstigation Report Person:  Time Summary:  WAI DSP ENR ONS AAC CLS 9:29.10 9:29.49 9:34.52 9:58.46 12:02.37 12:02.52  DBit Status Details  DSP AV 9:38:00 9:38:00  31416  DSP ENR AIQ 5:48:22  Z1470  DSF ENR AIQ 9:38:06 9:48:22  Z1470  DSF ENR P:38:00 9:37:30 9:52:05 10:18:31  225  DSP ENR ONS AIQ AIQ 9:58:46 9:58:48 11:09:19 12:02:37	ire Informa	tion					
Fire Report Person:  Investigation Report Person:  Time Summary:  WAI DSP ENR ONS AAC CLS 9:29.10 9:29.49 9:34.52 9:58.46 12:02.37 12:02.52  DDif Status Details  DSP AV 9:38:00 9:38:00  31416  DSP ENR AIQ 9:38:00 9:38:06 9:48:22  RI470  DSP Side Side Side Side Side Side Side Side	Status:		Containe	d:		Controlled:	
Time Summary:	Fire Pener	Porcons	SFA				
WAI	•					iotal Acres Burned	:
9:29.10 9:29.49 9:34.52 9:58.46 12:02.37 12:02.52    Drif Status Details		202					
DSP				1 '			
DSP	9:29.10	9:29.49	9:34.52	9:58.46	12:02.37	12:02.52	
9:35:03 9:38:00  9:416  DSP ENR AIQ 9:38:00 9:38:06 9:48:22  21470  DSP ENR RTQ AIQ 9:35:03 9:37:30 9:52:05 10:18:31  225  DSP ENR ONS AOS RTQ AIQ 9:29:49 9:34:52 9:58:46 9:58:48 11:09:19 12:02:37  ///////////////////////////////////	<i>U</i> nit <i>Status</i> 31405	Deteils					
DSP							
9:38:00 9:38:06 9:48:22	B1416	1 3.20.00					
DSF S13:03 9:37:30 9:52:05 10:18:31  E25  DSF ENR ONS AOS RTQ AIQ 9:59:49 9:34:52 9:58:46 9:58:48 11:09:19 12:02:37  FOLI3  DSF AIQ			AIQ 9:48:22	1			•
9:35:03 9:37:30 9:52:05 10:16:31  125  DSP ENR ONS AOS RTQ AIQ 9:29:49 9:34:52 9:58:46 9:58:48 11:09:19 12:02:37  70L13  DSP AIQ	Z1470	l		J			
DSP ENR ONS AOS RTQ AIQ 9:29:49 9:34:52 9:58:46 9:58:48 11:09:19 12:02:37							
9:29:49 9:34:52 9:58:46 9:58:48 12:09:19 12:02:37  DSP   AIQ	25						
DSP ! AIQ !				AOS 9:58:48			
DSP ! AIQ !	VOL13	1	<del>¹</del>				
	ged	AIQ 9:38:59					



Incident Number: 11-CALNU 008632

Incident Name: SODA CANYON RD NAPA

Event Number: 11011177

Location:	3482 800A C	APAN, DR NOYNA				Apartment	
Lo Cross:	DRIVENAY			#1 Cr	033:	DEAD~END	
City:	NAPA	County:	Napa	Map :	Page:	409 G 1	
Loc Com:							
Latitude:	38.434725		Agency:	CAMPA		Dispatch Zone	· q
Longitude:	-122,293807	,	Jurisdiction			Battallon:	1416
Legal:	22 TO7N R04	W M	DPA Agency:	CALNU		Rosp. Area:	N26
UTM:	10 561634 4					Atom:	N26
LEGAL	22_1	FO7H_RO4W_M		Ĉ			
eporting Pa	rty Informa	tion					
Caller Name						Caller Phone:	
Callar Loc					(	all Source: 911	
	e/Response						***************************************
		TRE, FALSE ALARI	i Initi	il Incident	Type:	FIRE, SMOKE CHECK	τ
Dispatch L			nse Plan: MED3		Re	sponse Level: 1	
	e/Time Summ						
	ill Nec.: 1		5:34				
	ystroke: 1		5:35	Personnel	ID		kstation
Incident Er			7:02	INEAL			AD02
Incident D			3:31	JNEAL		LNDC	AD02
Incident C.		0/25/2011 7:11	0:16			***************************************	
ire Inform	tion	······································	., ,, ,,				
Status:		Containe	d:			Controlled:	
Fire Report	r Person:	NEWBERRY	:			Total Acres Burned	4 :
Investigat	ion Report F	erson:		•			- •
104 0				***************************************			
Time Summer WAI	77.2				,		
6:17.02	DSP 6:18.3	ENR	AAC	CLS	1		
6:17.02	6:18,3	1 5:22.44	7:09.54	7:10.16			
Unit Status	Dotails						
112							
DSP	DIA	1					
6:18:31	6:22:0	8					
1470	······································						
ERR	DSP	] EAO	l RTC	) AIQ	1		
6:22:44	6:22:4		6:51:57	7:09:54			
213							
DSP 6:22:54	ENR 6:22:5	TAO 6:48:00	RTQ 6:51:57	7:09:54	1		
/OL13	1		1	1			
	YIO	- 1					
DSP 6:18:31	6:22:5	:n 1					



Incident Number: 11-CALNU 008714

Incident Name: SODA Event Number: 11011279

## **Detail Report-Segment Summary**

	ation					iii ii ii ii	tatus: CLS
	1202 SODA CANYO	N RD , NAPA				partment:	
Lo Cross:	FELIZ RANCH RD		NAPA	Hi Cro		SHADY OAK	S DR
City: Loc Com:	MAZA	County:	MANA	map es	ga: 429_G_3		
OC LOW:							
Lacitude:			Agency:	CANPA		ch Cone:	
	-122.285100		Jurisdiction:		Satta.		1416
	15_T06N_R04N_M		DPA Agency:	CALNU	-	Area:	N19
UTM:	10 562447 42466	50			Atom:		H19
LEGAL	15_7061.	RO4W_M	G	i			
eporting Pa	rty Information						
Caller Name			-4.5856		Caller Phon		
Caller Loc:			US-2000		Call Source	: 911	
	e/Response Info				***************************************		· · · · · · · · · · · · · · · · · · ·
	dent Type: PA, P			Incident T	ype: PA, PERSC		
Dispatch Le		Respon	se Plan: NIS3		Response Lev	e1: 1	
	te/Time Summary	/2011 8:08:	22				
	eystroke: 10/29			Personnel I	D	CAD Work	station
Incident Er				SBRAVO	-	LNUCA	
Incident D:				SBRAVO		LNUCA	
Incident Ci			:53				
ire Informa	ation						
Status:		Contained	l:		Controlle	i;	
Fire Report	r Person:	BENGUEREL	. JUSTIN		Total Acre	s Burned	
•	ion Report Perso						
Time Summar	v.						
WAI	DSP	ENR	ONS	AAC	CL5	1	
8:10.14	B:10.27	8:13.11	B:21.44	8:27.06	9:05.53	_	
Unit Status 1470	Details	Comment of the Commen					
DSP 8:10:27	ENR 8:13:11	ONS 8:21:44	AIQ 8:27:06				
212							
- E 4 A	i ena l	AIQ			•		
DSP 8:20:20	8:20:40	8:21:48	J				
DSP 8:20:20		8:21:48	J				
DSP 8:20:20		8:21:48 RTQ 8:20:49	J   AIQ   8:20:51				
DSP 8:20:20 525 ENR	8:20:40 DSP	RTQ					
DSF 8:20:20 125 ENR 8:14:13	8:20:40 DSP 8:14:13	RTQ					
DSP 8:20:20 025 ENR 8:14:13	8:20:40 DSP	RTQ					
DSP 8:20:20 25 ENR 8:14:13 OL13	8:20:40  DSP 8:14:13  AIQ 8:14:43	RTQ					



Interagency Report of Incident and Dispatch Action

Incident Number: 11-CALNU 008743
Incident Name: SODA CANYON RD NAPA

Event Number: 11011313

Lo Cross:	1202 SODA CANYON FELIZ RANCH RD NAPA	County:	нара	Hi Cross: Map Page:	Apartmen 1199 BLK SHADY O 429_G_3	
Longitude:	38.365848 -122.285180 15_T06M_R04W_M 10 562447 42466	50	Agency: Jurisdiction: DPA Agency:	Canpa Canpa Calnu	Dispatch Zone Battalion: Resp. Area: Atom:	9: 9 1416 N19 N19
LEGAL	15_T06N_	R04W_M	a			
eporting Pa	rty Information				Caller Phone:	
Caller Loca		mation			Call Source: 911	
Dispatch Le	evel: M		Initial Se Plan: <b>MIS3</b>	Incident Type:	MEDICAL esponse Level: 1	
Incident Ke Incident Er Incident Di Incident Ci	spatch: 10/30, losed: 10/30,	/2011 6:57: /2011 6:58: /2011 6:58	: 24 : 20 : 58	Personnel ID CDUNCAN CDUNCAN	LAU	rkstation CAD01 CAD01
ire Informa Status: Fire Report Investigat:		Contained BBASQUE	i:		Controlled: Total Acres Burns	ed :
Time Summar WAI 6:58.20	DSP 6:58.58	ENR 7:02.24	ON5 7:08.09	AAC 7:57.10	CLS 7:57.16	
Unit Statum 25	Details					
DSP 6:58:58	ENR 7:02:24	ONS 7:08:09	RTQ 7:27:17	AIQ 7:57:10		
DSP 6:58:58	AIQ 7:26:39		•			
Incident Re					·····	



Incident Name: SODA Event Number: 11011426

## Detail Report-All Segment

Location: Lo Cross: City: Loc Com:	1035 LOMA VISTA DR ,NAP. 1409 BLR SODA CANYON RD NAPA COUNT		Hi Cross: Map Page:	Apartment: DEAD-END 429_G_2	
Latitude: Longitude: Legal: UTM:	38.376543 -122.285487 10 T05N R04W M 10 562411 4247836	Agency: Jurisdiction: DPA Agency:	CALNU CALNU CALNU	Dispatch Zone: Battalion: Resp. Area: Atom:	9 1416 N19 N19
LEGAL	10_T06N_R04W_M	o			

Caller Name: Caller Phone:	
Caller Loc: Call Source:	

INCIDENTE APPONIO INC						
Final Incident Type: FIRE,	WILDLAND	Initial	Incident Type	, FIRE,	WILDLAND	
Dispatch Level: R	Response Pl	lan: FWL6		esponse	Level: 1	
	P4004000000000000000000000000000000000					

	Incident Date/Time Su	mmary			
	Incident Call Rec.:				
1	Incident Keystroke:	11/01/2011	20:31:05	Fersonnel ID	CAD Workstation
	Incident Entry:	11/01/2011	20:32:12	FENGELBE	LMUCADO3
-	Incident Dispatch:	11/01/2011	20:33:08	JGAHAGAN	LNUCAD02
1	Incident Closed:	12/06/2011	13:21:30		

Fire Information		
Status:	Contained:	Controlled:
Fire Report Person:	newberry	Total Acres Burned : 65
Investigation Report Person:		

Time Summary:						
WAI	DSP	enr.	ONS	AAC	CLS	WAI
20:32.12	20:33.08	20:58.02	21:36.26	16:59,52	16:59.57	8;51,50
CLS	YAI	CLS	WAI	CLS		
8:55.08	9:05.59	9:07.00	13:12.14	13:21.30		



Incident Number: 11-CALNU 008847

Incident Name: SODA CANYON RD NAPA 2

Event Number: 11011446

Location: 3	700 SCOA CANYO	N RD .NAPA (2	TLAS PEAK VINE	(ARDS)	Āma	rtment:
Lo Cross:	DRIVEWAY APA	County:	NAPA	Hi Cross Map Pag	r DEAD-END	z Culcho z
Longitude: - Logal: 2	8.433518 122.291094 2_T07N_R04W_M 0 561872 42541	54	Agency: Jurisdiction: DPA Agency:	CANPA CANPA CALNU	Dispato Battali Resp. A Atom:	
LEGAL	22_T07N	RO4W_M	0			
Caller Name: Caller Loc: noident Type Final Incide Dispatch Les	Response Info	rmstion False alarm	Initial se Plan: MRD3	Incident Typ	Caller Phone: Call Source: De: FIRE, COMME Response Level	RCIAL ALARM
Incident Cal	l Rec.; 11/02 stroke; 11/02 ry; 11/02 spatch; 11/02 sed; 11/02		08 09 29	Personnel ID SBRAVO SBRAVO	Ç	AD Workstation INUCADO2 INUCADO2
Status: Fire Report Investigatio	Person: on Report Perso	Contained SULLY on:	1		Controlled: Total Acres	Burned :
Time Summary WAI 7:26.09	DSP 7:28.29	аас 7:33.05	7:33.16	ENR 7:33.16	CNS 8:06.14	AAC 8:08.38



Incident Number: 11-CALNU 008842 Incident Name: SODA CANYON RD NAPA Event Number: 11011440

# Detail Report-Segment Summary

ncident Loc	ation							I	ncident i	tatus:	CLS
Location;	3700 SODA	CANYON	RD ,NAPA (	ATLAS P	ear vine	YARDS)		A	partment		
Lo Cross:	DRIVEWAY					Hi C	ross:	DEAD-END	•		
City:	NAPA		County:	NAPA		Мар	Page:	409_G_1			
Loc Com:											
Lacitude:	38.433518			Аделс	A1	CANPA		Dispa:	tch Zone:	9	
Longitude:	-122.2910	34		Juris	diction:	CANPA		Satta.		1416	
Legal:	22_T07N_R	34₩ <u>.</u> M		DPA A	gency:	CALNU		Resp.	Area:	N26	
UTM:	10 561872	4254154						Acom:		N26	
LEGAL	22	_T07H_R0	4 <b>%_</b> 14		а						
eporting Pa	rty Inform	ation									
Caller Name							(	Caller Phon	e:		
Caller Loc:		2062523		-	***************************************			all Source	: 911		
ncident Typ	e/Response	Inform	ation								
Final Incid	ent Type:	FIRE, F	ALSE ALARM		Initial	Incident	Type:	FIRE, COM	MERCIAL A	LARM	
Dispatch Le	vel: B		Respot	nse Plan				aponse Lev			
ncident Dat	e/Time Sum	mary									
incident Ca		11/02/20		:11						***************************************	
Incident Ke	•					Personnel	ID		CAD Work	station	
Incident En		11/02/20				JNEAL			TMACA	mos	
Incident Di	•	11/02/21				JNEAL.			LNUCA	D02	
Incident Cl		11/02/2	011 5:06	:21							
ire Informa	tion		·								
Status:			Contained	i:				Controlled	! <b>:</b>		
Fire Report	Person:		SULLY					Total Acre	s Rurned		
Investigati	on Report	Person:								•	
fime Summary	r:		***************************************								
WAI	GEN	i	DSP	1 01	NS	AAC	1	CLS	I		
3:05.26	3:06.	33	3:26.30	3:2	6.30	5:06.1	,	5:06.21			
Vait Status	Details	]				***************************************			·····		·
WN1439											
TRN1439				l .							
DSP	ONS	3n	A10 5:06:10								
	ONS 3:26:	30	AIQ 5:06:18	_							
DSP	3:26:	30	5:06:18	<u> </u>	<del> </del>			***************************************			
DSP 3:26:30 Incident Res	3:26:	30	5:06:18 OKE NO L C	CATION	<del></del>	······································		***************************************		JNEAT	
DSP 3:26:30 Incident Ren 1/02/2011	3:26: arks: 3:05:26	30 СЕН ЭМ	KE NO L C		E ACCESS	THROUGH	TATP D	PA DED DAD	BOCYOM -	JNEAL,	· · · · · · · · · · · · · · · · · · ·
DSP 3:26:30 Incident Ren 1/02/2011	3:26:	GEN 9M TRN143	OKE NO L C	TO MAK	E ACCESS	THROUGH	GATE R	eq rep for LL for resi	ASSIST -		
DSP 3:26:30 Incident Res	3:26: arks: 3:05:26	GEN 9M TRN143 CONTAC	OKE NO L C	TO MAKE	ONTACT #	'S ON FIL	e at a	LL FOR RESE	ASSIST -		



Incident Number: 11-CALMU 008864 Incident Name; CANYON Event Number; 11011466

Interagency Report of Incident and Dispatch Action

	2500 SODA CANYON 1000 BLK CHIMNES			Hí Cros:		rtment;	
City: Loc Com:	NAPA	County:	Napa	Map Pag	e: 409_F_4		
Longitude: Legal:	38.412773 ~122.295094 34_T07m_k04w_m 10_561541_425188	50	Agency: Jurisdiction: DPA Agency:	CALNU CALNU CALNU	Dispatch Battalic Resp. An Atom:	on: 141	5
LEGAL	34_T07N_	R04w_M		)			
Reporting Pa	rty Information						
Caller Name Caller Loc:				· · · · · · · · · · · · · · · · · · ·	Caller Phone: Call Source:	320000000000	
	ent Type: FIRE,		To (+ < a)	Tooldast "	e: FIRE, WILDL	ND	
Dispatch Le			se Plan: FWL6	including lyp	Response Level		
ncident Dat	e/Time Summary	***************************************				·····	
Incident Ca			······································				
	vscroke: 11/02/			Personnel ID	CA	D Workstati	on
Incident En		2011 16:45:		SPUTMAN		LNUCAD01	
Incident Di		2011 16:45:		THERCADO		INUCAD01	
Incident Cl		2011 14:40:	OB			***************************************	
ire Informa	tion						
Statusi		Contained	;		Controlled:		
Fire Report	Person:	BENGUEREL			Total Acres	Burned . 2	
Investigati	on Report Fersor	12					
				***************************************		~~~~~	
Pimo Summary WAI	C DSP I	enr	l ons I	1			
16:45.17	16:45.46	16:50.20	16:50.27	AAC 14:31.52	CLS 14:32.24	WAI 14:39.22	
CLS	1	20.55.20	10.50.27	14,31,32	14:36.24	14:39,22	l
	1						



Incident Number: 11-Calmu 008897 Incident Name: SODA CANYON RD NAPA

Event Number: 11011505

### **Detail Report-Segment Summary**

Location:	2244 4000 4					
Lo Cross:	DRIVEWAY	ANYON RD ,NAPA		Hi Cross:	Apartmen	
	NAPA	Countrie	NAPA	Hap Page:		
Loc Com:	anen	County:	NAFA	nap raye:	409_F_1	
AUC COM:						
Latitude:	38.435029		Agency:	CANPA	Dispatch Zon	e: 9
Longitude:			Jurisdiction:	CANPA	Battalion:	1416
	22 T07N R04	# H	DPA Agency:	CALNU	Resp. Area:	N26
	10 561490 4				Atom:	1126
LEGAL	22_7	07н_804%_н	0			
eporting Pa	rty Informa	tion		***************************************		
Caller Name	; NAPA				Caller Phone:	
Caller Loc:		····		***************************************	Call Source: NAP	λ
ncident Typ	e/Response .	Information				
Final Incid	ent Type: M	EDICAL	Initial	Incident Type	: MEDICAL	
Dispatch Le	vel: M	Respon	se Plan: MED3	F	Response Level: 1	
ncident Dat		ary .				
Incident Ca						
	-	1/03/2011 21:12:		Personnel ID		rkstation
Incident En		1/03/2011 21:13:		SPUTMAN		CAD01
Incident Di	•	1/03/2011 21:13:		Sputman	IMU	CAD01
Incident Cl		1/03/2011 22:14:	17			
lia intorna	E10H			***		
Status:		Contained	l:		Controlled:	
Fire Report	Person:	BALES			Total Acres Burn	ed :
Investigati	on Report P	erson:				
Time Summary	r:					
WAI	DSP	ENR	1 ONS 1	AAC i	CLS	
21:13.01	21:13.2		21:38.01	22:14,10	22:14.17	
V/V TRALIA - 40110/77/202-17-17-17-17-1	1		<u></u>			
Unit Status 25	Details					
~~~~	,			_		
DSP 21:13:23	21:16:2	ONS 3 21:38:01	RTQ 21:52:09	AIQ 22:14:10		
		22.35,01	1			
OL13						
DSP 21:13:23	AIQ 21:19:2	7				
Incident Ren	arks: -					
ACADA NAME OF THE PARTY OF THE	21:13:01		2000			SPUTMAN
11/03/2011	***	POS STATES 3366	TRINOT ON SOUR	CANYON DIACER	A CALL TO NAPA 4-	
					CANYON AND 3366	BEGIEFER



Incident Number: 11-CALMU 009046
Incident Name: SODA CANYON RD NAPA

Event Number: 11011700

Location: 1110 SODA CANYON RD ,	NAPA		Incident Status: C Apartment:
Lo Cross: FRLIZ RANCE RD City: NAPA Cou Loc Com:	nty: NAPA	Hi Cross: Map Page:	1199 BLK SHADY OAKS DR 429_G_4
Latitude: 38.361296 Longitude: -122.284700 Legal: 15_T06N_R04W_M JTM: 10_562492_4246145	Agency: Jurisdiction DPA Agency:	CANPA : CANPA CALNU	Dispatch Zone: 9 Battalion: 1416 Resp. Area: N19 Atom: N19
LEGAL 15_TOEN_RO4W_)	\$	0	
eporting Party Information			
Caller Name: NAPA Caller Lac: ngident Type/Response Informatic	in .		Caller Phone: Call Source: NAPA
Final Incident Type: MEDICAL Dispatch Level: M		l Incident Type:	MEDICAL, esponse Level: 1
noident Date/Time Summary Tocident Call Rec.; Incident Keystroke: 11/10/2011 Tocident Entry: 11/10/2011 Incident Dispatch: 11/10/2011 Incident Closed: 11/10/2011	8:02:57 8:03:08 8:03:12 8:23:05	Personnel ID SERAVO SERAVO	CAD Workstation LNUCAD02 LNUCAD02
	ntained: E, KEENAN		Controlled: Total Acres Burned :
1 }	NR ONS 05/04 8:13.13	AAC 8:22.55	CLS 8:23.05
Unit Status Details 25			
8:03:12 8:05:04 8:	NS AIQ 13:13 8:22:55		
DSP AIQ 8:03:12 8:05:12			
Incident Remarks:			SBRAVO



Incident Name: SODA

Event Number: 11012293

Interagency Report of Incident and Dispatch Action

### Detail Report-All Segment

Location:	1950 SODA CAND	ron RD / SODA	A SPRINGS RD , H	APA	Apartment:	
Lo Cross: City: Loc Com:	NAPA	County:	NAPA	Hi Cros: Map Paq	**	
Latitude: Longitude: Legal: UTM:	38.389953 -122.285395 03_706N_R04W_1 10_562407_4249		Agency: Jurisdiction: DPA Agency:	CALNU CALNU CALNU	Dispatch Zone: Battalion: Resp. Area: Atom:	9 1416 N19 N19
LEGAL	03_106	н_R04W_M	6			
Caller Nam Caller Loc Incident Tvi		formation			Caller Phone: Call Source: 911	
Final Inci	dent Type: FIRE	e, WILDLAND		Incident Ty	oe: FIRE, WILDLAND	
Final Inci- Dispatch L	dent Type: FIRE evel: L	E, WILDLAND Respon	Initia ise Plan; FWL6	Incident Ty	oe: FIRE, WILDLAND Response Level: 1	
Final Inci Dispatch L Incident Da Incident C	dent Type: FIRI Level: L  te/Time Summar; all Rec.: 12/0 (eystroke: 12/0 (htry: 12/0 (dispatch: 12/0 (losed: 12/0	Respon Respon 9 01/2011 17:26	27 :27 :11 :16	Incident Typ Personnel ID SBRAVO SBRAVO	Response Level; 1	D02
Final Inci Dispatch L Incident Da Incident C Incident K Incident E Incident D Incident C Fire Inform Status; Fire Repor	dent Type: FIRM  avel: L  te/Time Summar  all Rec.: 12// intry: 12// intry: 12// idspatch: 12// ilosed: 12// ation	E, WILDLAND  RESPON  9  101/2011 17:26  101/2011 17:27  101/2011 17:27  101/2011 18:44  Contained  PRIVETT,	23e Plan; FWL6  27  27  21  16  13  DONNIE	Personnel ID SBRAVO	Response Level: 1  CAD Work: LNUCA	D02 D02



Incident Number: 11-CALNU 009718 Incident Name: SODA CANYON RD NAPA

Event Number: 11012606

# Interagency Report of Incident and Dispatch Action

	Detail !	Report-Segm	ent Summary			
Incident Location				Inc	oldent Status	CLS
Location: 1202 SODA CANYON RE Lo Cross: FELIZ RANCH RD City: NAPA C Loc Com:	•	NAPA	Hi Cross: Map Page:	1199 BEK SI	ertment: DADY CAKS DR	,
Latitude: 38.365848 Longitude: -122.285180 Legal: 15_T06N_R04H_M UTM: 10 562447 4246650		Agency: Jurisdiction: DPA Agency:	Canpa Canpa Calnu	Dispato Battali Resp. A Atom:		
LEGAL 15_TOGN_ROW	#_K		1			
Reporting Party Information						
Callor Name: Caller Loc: Incident Type/Response Informat				Caller Phone Call Source:	•	
Final Incident Type: MEDICAL Dispatch Level: L Incident Date/Time Summary		Initial e Plan: <b>HED3</b>	Incident Type	: MEDICAL esponse Leve	J; 1	
Incident Closed: 12/12/201	11 14:10:0 11 14:10:1	)9 L3	Personnel ID KWATSON KWATSON	c	AD Workstatio LMUCAD02 LMUCAD02	าก
Fire Information						***
	Contained: VIERRA			Controlled; Total Acres	Burned :	
Time Summary: WAI DSP 14:10.08 14:10.13 1	ENR 4:12.57	ONS 14:17.27	AAC 14:26.59	CLS 14:27.10		
Dhit Status Details E25 DSP ENR	ONS I	) OIA				
	4:17:27	14:26:59				
DSP AIQ 14:10:13 14:13:03						
Incident Remarks: 12/12/2011 14:10:08					KWAT	SON



Incident Number: 11-CALNU 009769

Incident Name: SODA CANYON RD NAPA Event Number: 11012683

ncident Locat	ion				Ĭ.	ncident Status: CLS
Lo Cross: 1	202 SODA CANTO FELIZ RANCH RD APA	N RD ,NAPA	NAPA	Hi Cross Map Page		partment: SHADY OAKS DR
Langitude: -1 Legal: 1	3.365848 122.285180 5_T06N_R04N_M D 562447 42466	50	Agency: Jurisdiction: DPA Agency:	Canpa Canpa Calmu	Dispa: Batta. Resp. Atom:	
LEGAL	15_T06N_	R04W_H	o			
eporting Pari	ty Information	<del></del>				
Caller Name: Caller Loc:	Response Info	rmation			Caller Phon Call Source	
Final Incide Dispatch Lev	nt Type: PA, P	erson	Initial se Plan: MI\$3	Incident Typ	o: PA, PERSÓ Response Lev	
Incident Cal. Incident Key. Incident Ent. Incident Dis Incident Clo. Incident Clo.	stroke: 12/15 ry: 12/15 patch: 12/15 sed: 12/15	/2011 0:19: /2011 0:19:	22 26	Fersonnel ID JNEAL JNEAL		CAD Workstation INUCADO2 INUCADO2
Status: Fire Report : Investigation	Person: n Report Perso	Contained HAKALA	:		Costrolled Total Acre	i: s Burned :
Time Summary; WAI 0:19.22	D5P 0:19,26	ENR 0:22.20	ONS 0:28.20	ARC 0:33.47	CL3 0:33.48	
Unit Status I 25	Petails					
DSP 0:19:26	ENR 0:22:20	ONS 0:28;20	RTQ 0:33:37	AIQ 0:33:47		
OL13	·		<u> </u>			
DSP 0:19:26	ATQ 0:33:47					
Incident Rema 2/15/2011	0:19:22					JNEAL