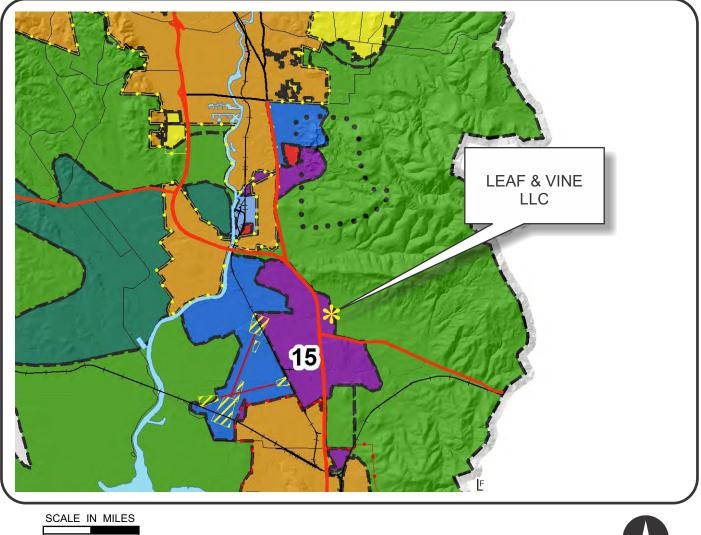
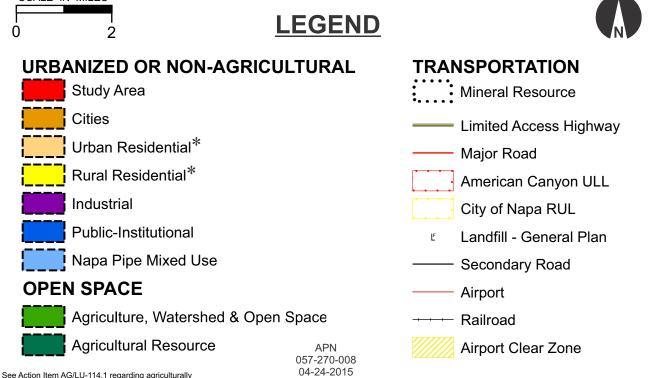
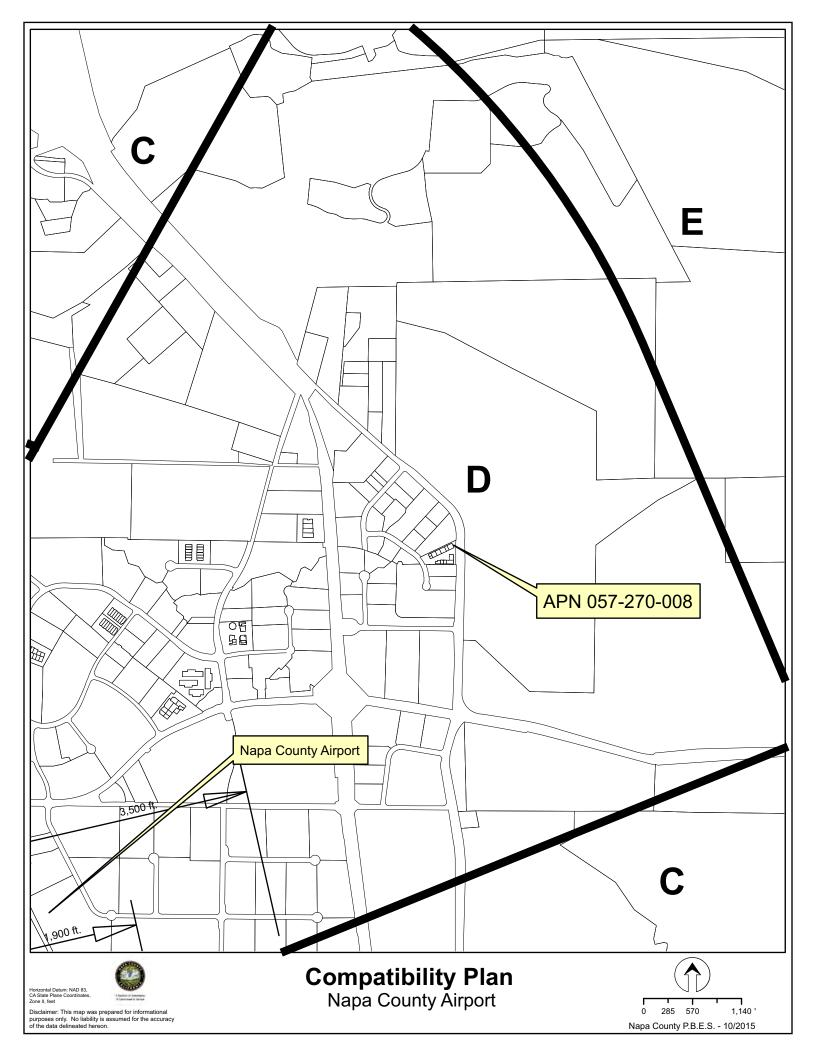
# NAPA COUNTY LAND USE PLAN 2008 - 2030

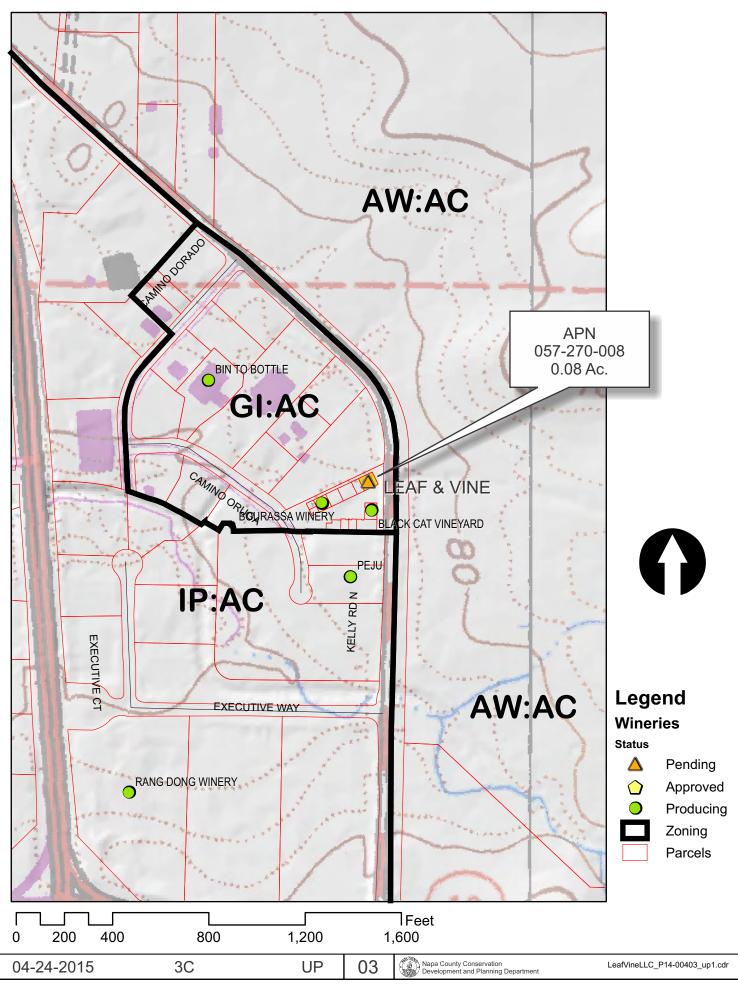




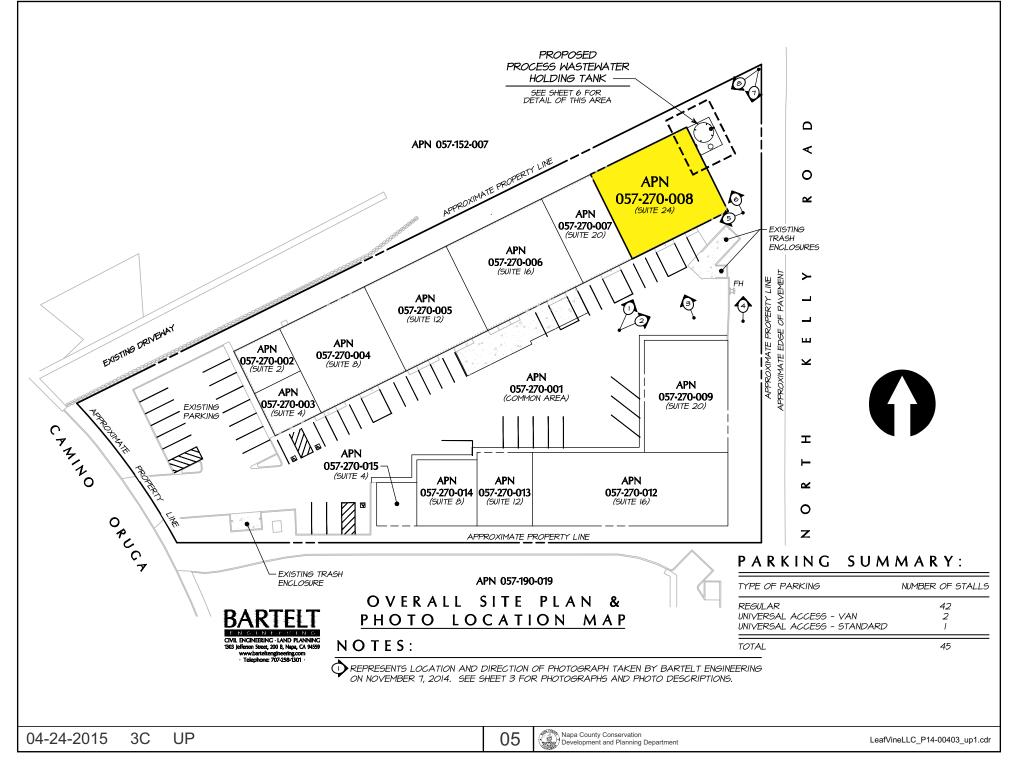
See Action Item AG/LU-114.1 regarding agriculturally zoned areas within these land use designations

04-24-2015 3C UP











PHOTOGRAPH 1 NORTHEASTERLY VIEW OF EXISTING SOUTH ENTRANCE



PHOTOGRAPH 2 NORTHEASTERLY VIEW OF EXISTING TRASH ENCLOSURE



PHOTOGRAPH 3 NORTHWESTERLY VIEW OF EXISTING ENTRANCE



PHOTOGRAPH 4 NORTHERLY VIEW OF EXISTING FIRE HYDRANT AND BACKSIDE OF TRASH ENCLOSURE



PHOTOGRAPH 5 SOUTHWESTERLY VIEW OF EXISTING ENTRANCE AT REAR OF TRASH ENCLOSURE



PHOTOGRAPH 6 NORTHWESTERLY VIEW OF EXISTING LANDSCAPE ALONGSIDE EAST WALL OF THE BUILDING



PHOTOGRAPH 7 SOUTHERLY VIEW OF EXISTING BUILDING AND ACCESS DOOR



PHOTOGRAPH 8 SOUTHWESTERLY VIEW OF EXISTING BUILDING

3 DEPERTURN SEASON Participation and a second TIMESTIC BUY BOUND THERE THE BAR SHOWNER NEERING E HIDROPHIAL ALPHING BADA-RANA CRISS STOCKERS CIVIL ENGINEERING · LAND PLANNING BEDSIN EVERALA - HOUSE 1303 Jefferson Street, 200 B, Napa, CA 94559 Indertante de la propheterio DOSCIERT VIA ST TRUTCHING www.barteltengineering.com BEDERATING OF PERMIT HIPPOTTON AS THE MEANING THE · Telephone: 707-258-1301 ·

PHOTOGRAPHIC DOCUMENTATION OF EXISTING SITE CONDITIONS

06

Leaf and Vine, LLC 190 Camino Oruga, Suite 24 Napa, CA 94558 APN 057-270-008 Job No. 14-24 November 2014

| 04-24 | -2015 | 3C | UP |
|-------|-------|----|----|
|       |       |    |    |

02-24-6 . A. B. .

