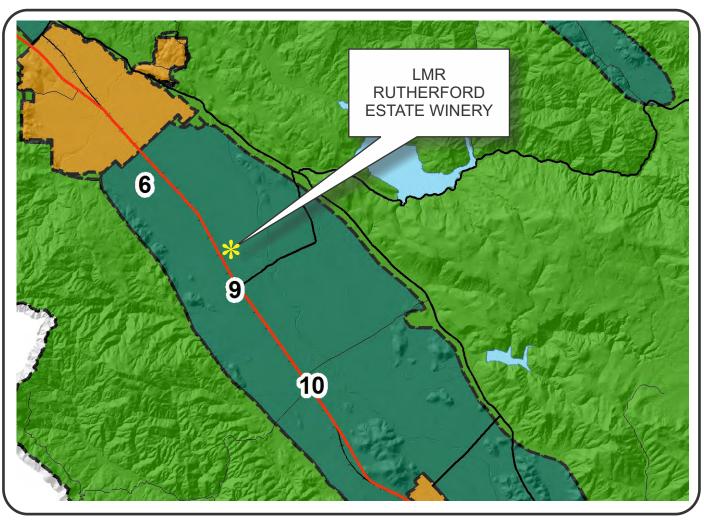
NAPA COUNTY LAND USE PLAN 2008 - 2030





LEGEND



URBANIZED OR NON-AGRICULTURAL



Cities

Urban Residential*

Rural Residential*

Industrial

Public-Institutional

Napa Pipe Mixed Use

OPEN SPACE

Agriculture, Watershed & Open Space

Agricultural Resource

APN

030-100-016
I regarding agriculturally 05-01-2014
d use designations 8C UF

TRANSPORTATION

Mineral Resource

Limited Access Highway

—— Major Road

American Canyon ULL

City of Napa RUL

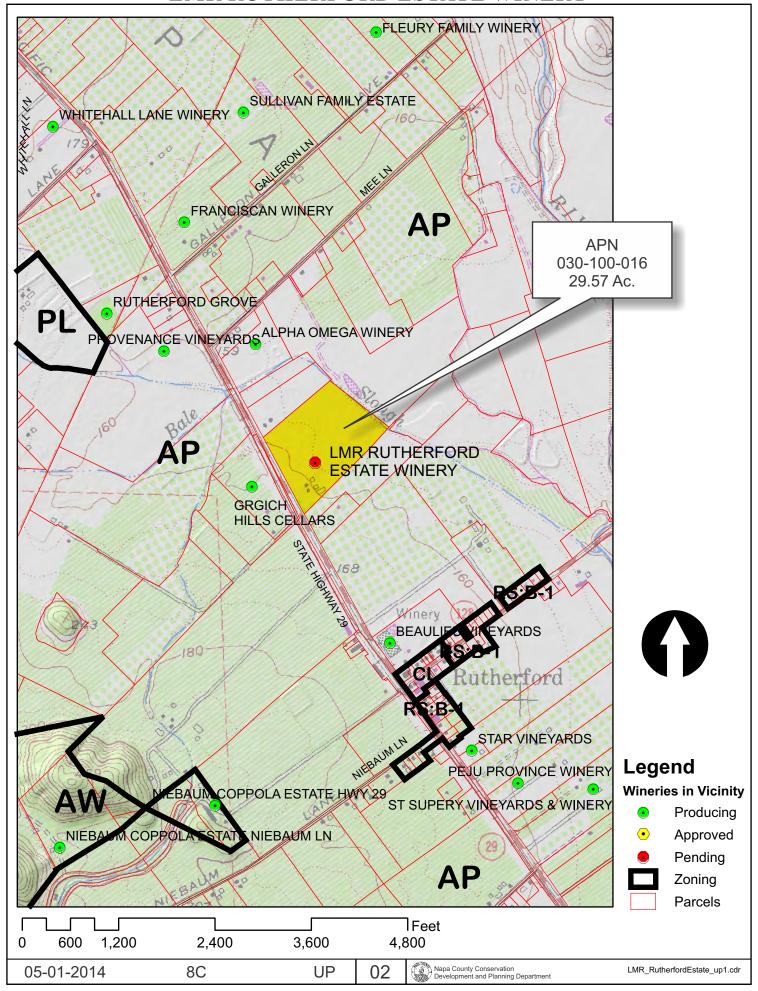
Landfill - General Plan

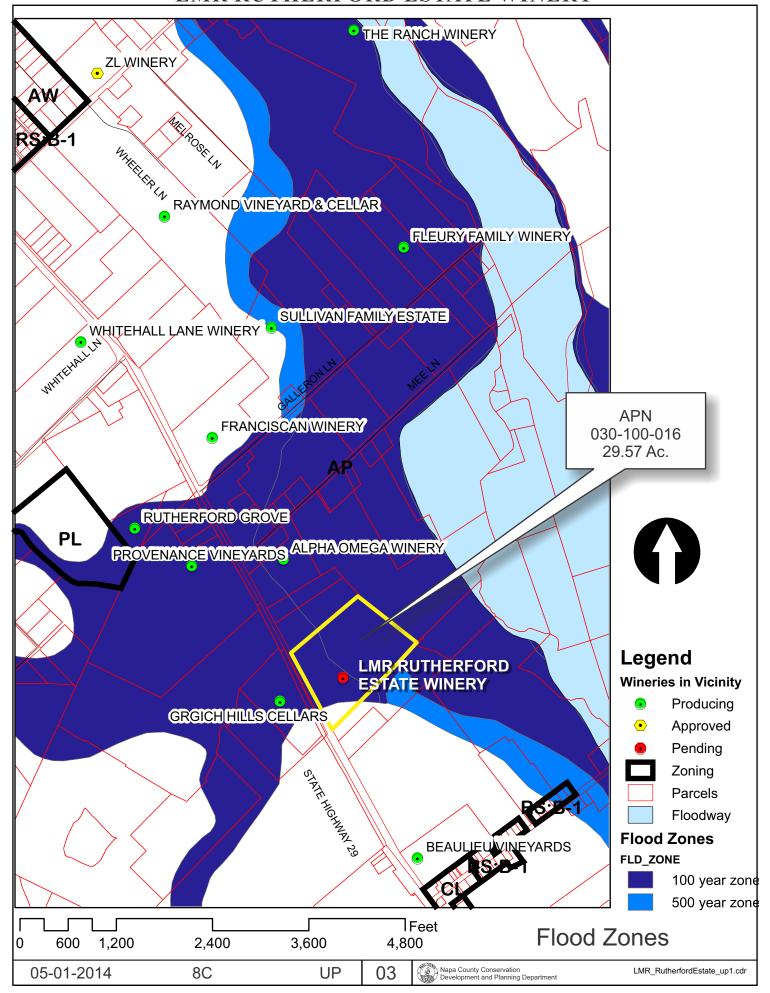
—— Secondary Road

—— Airport

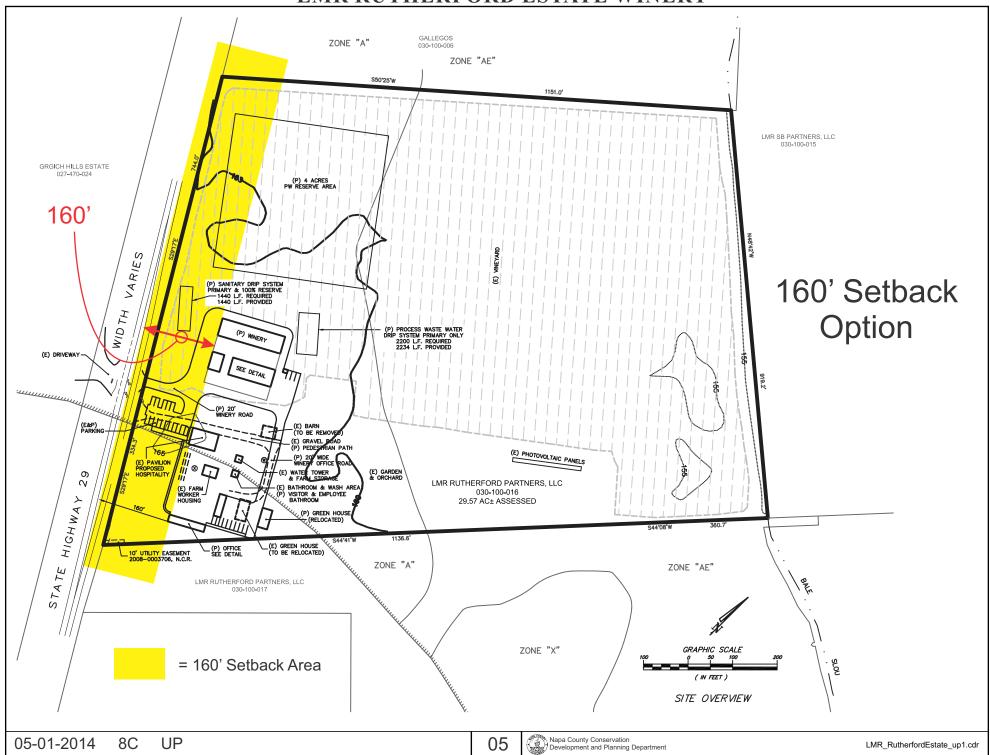
----- Railroad

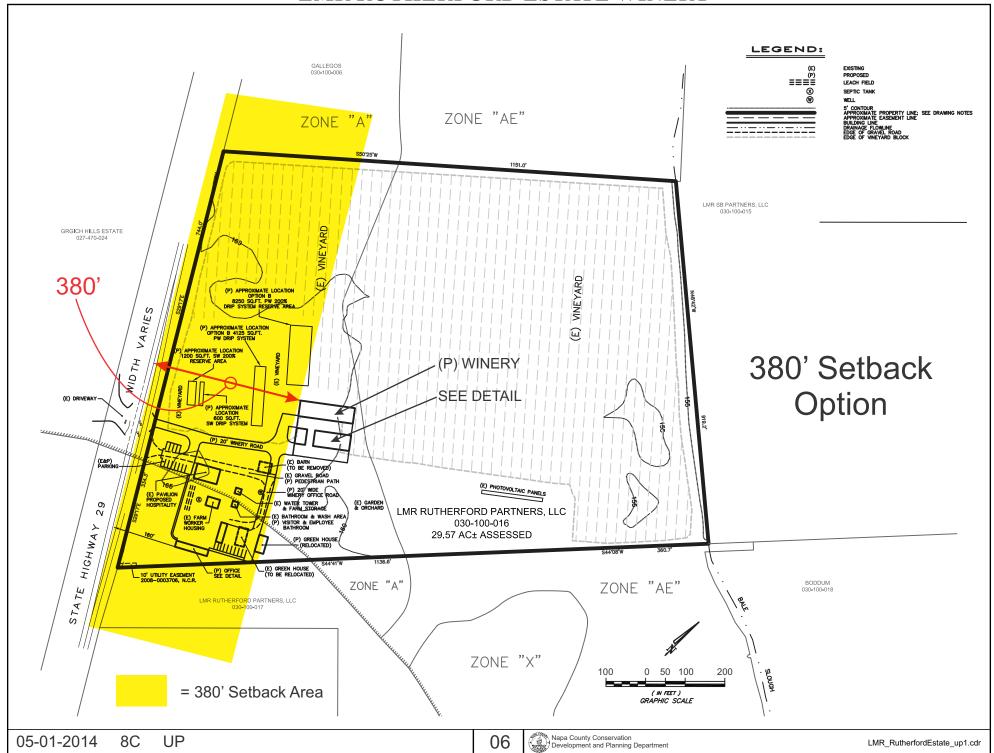
Airport Clear Zone

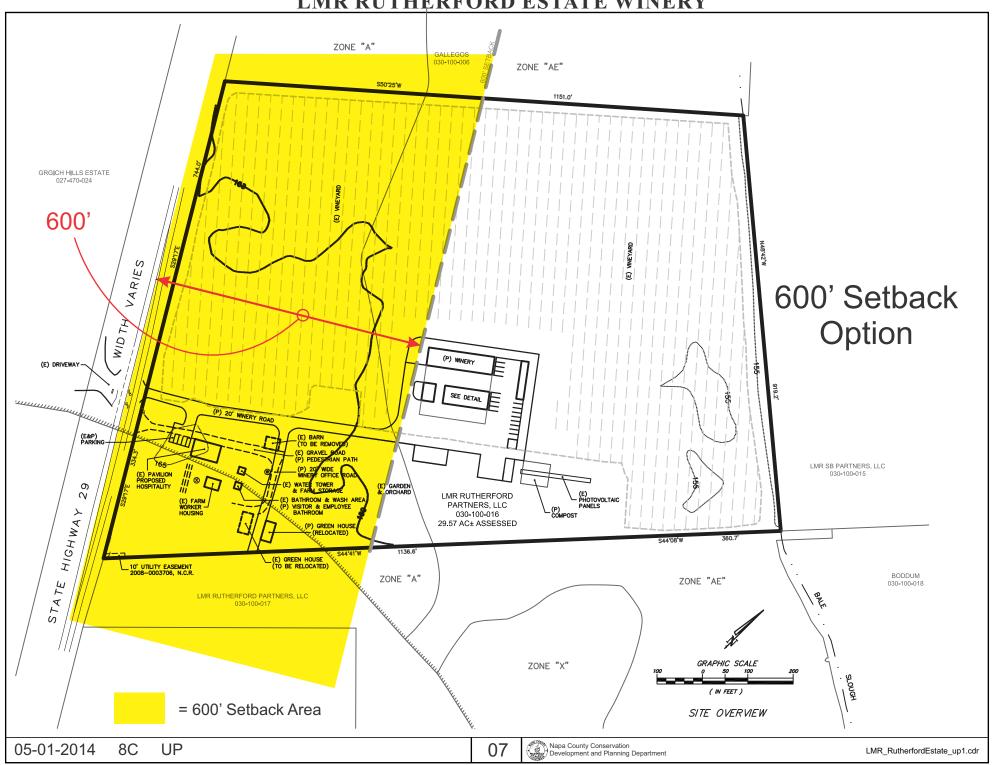


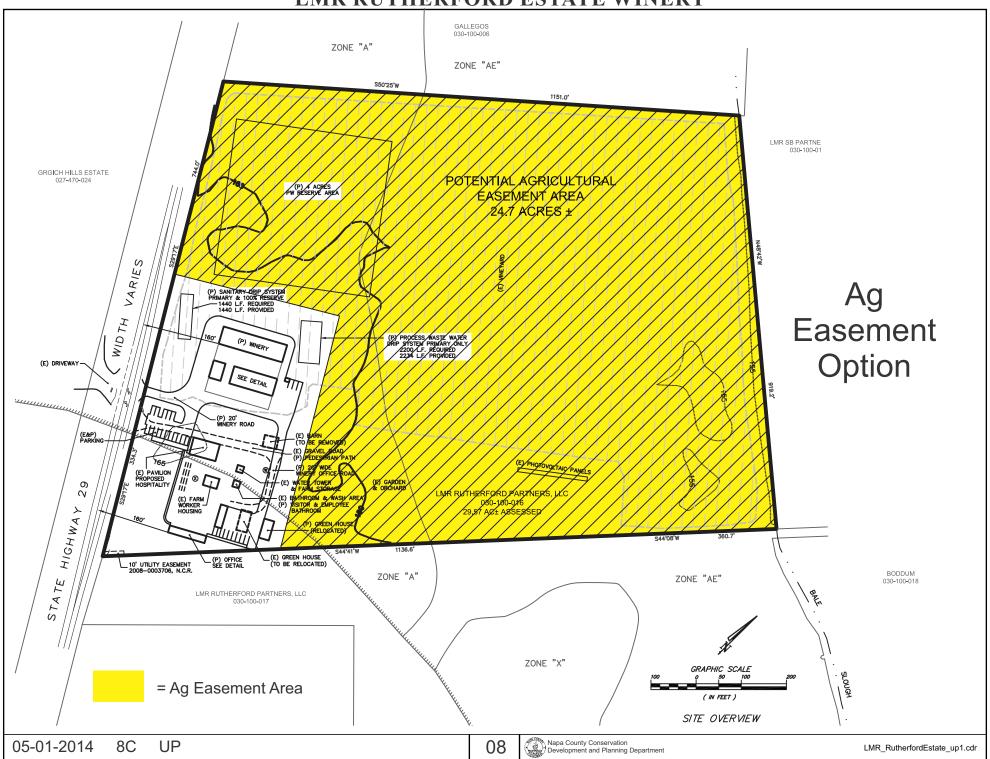


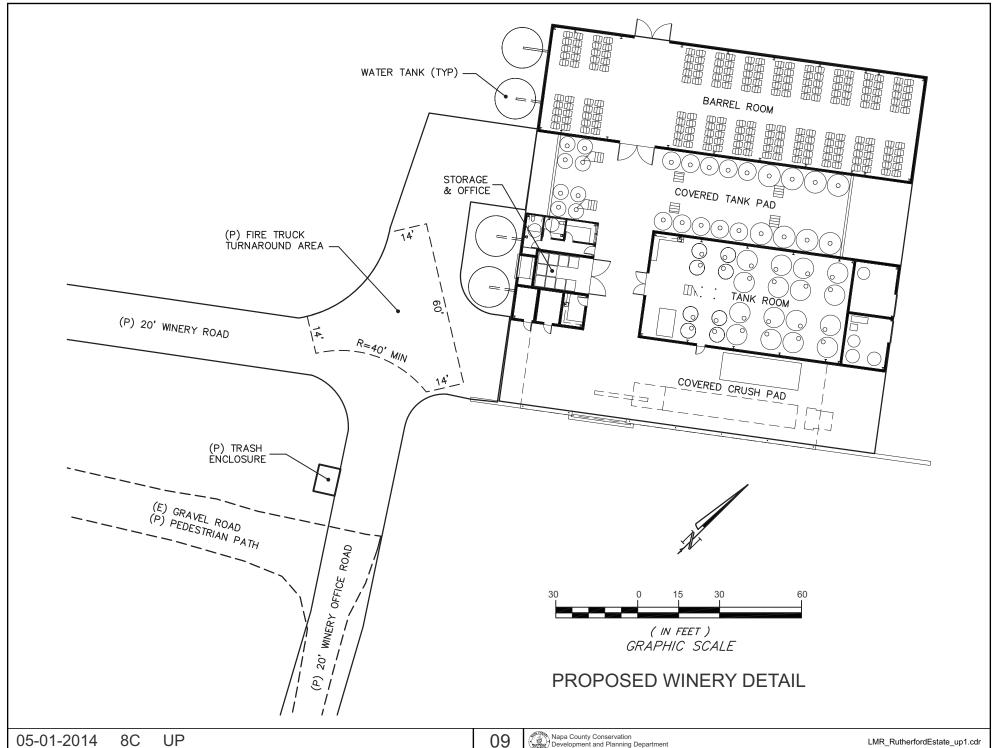


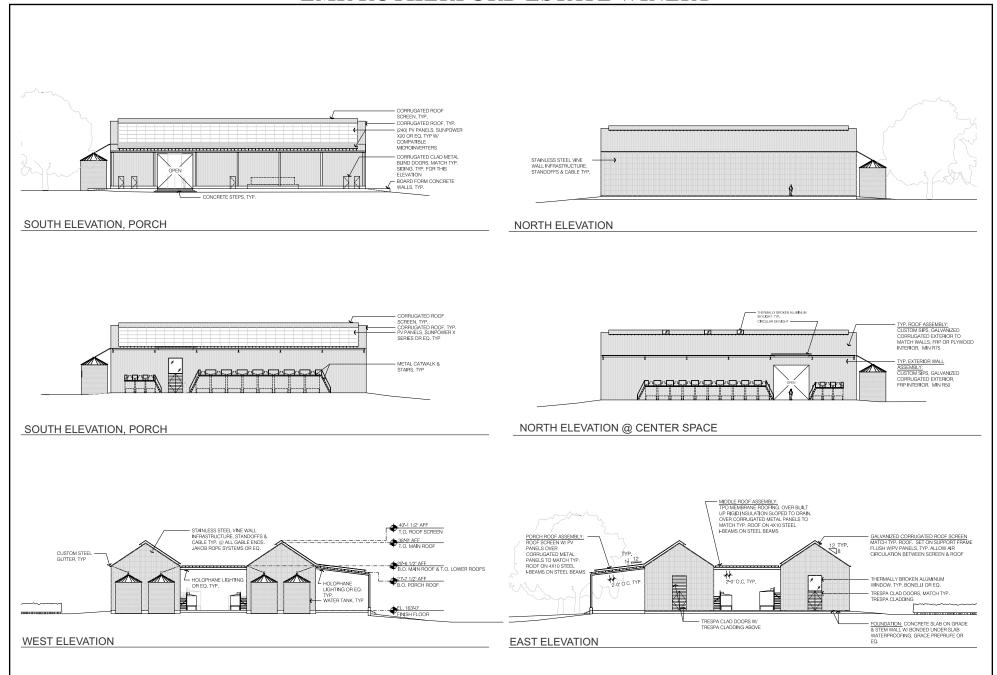




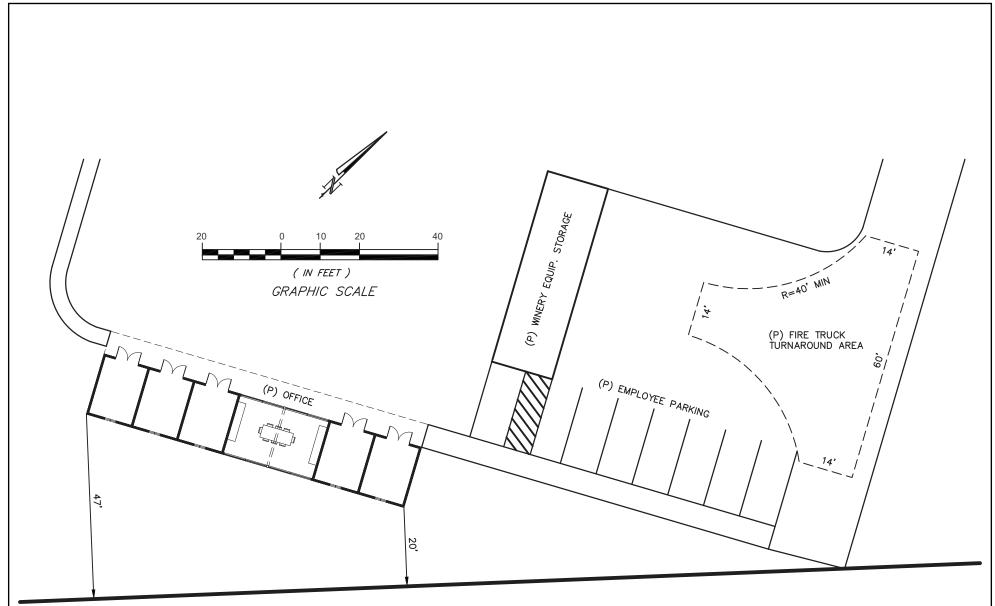




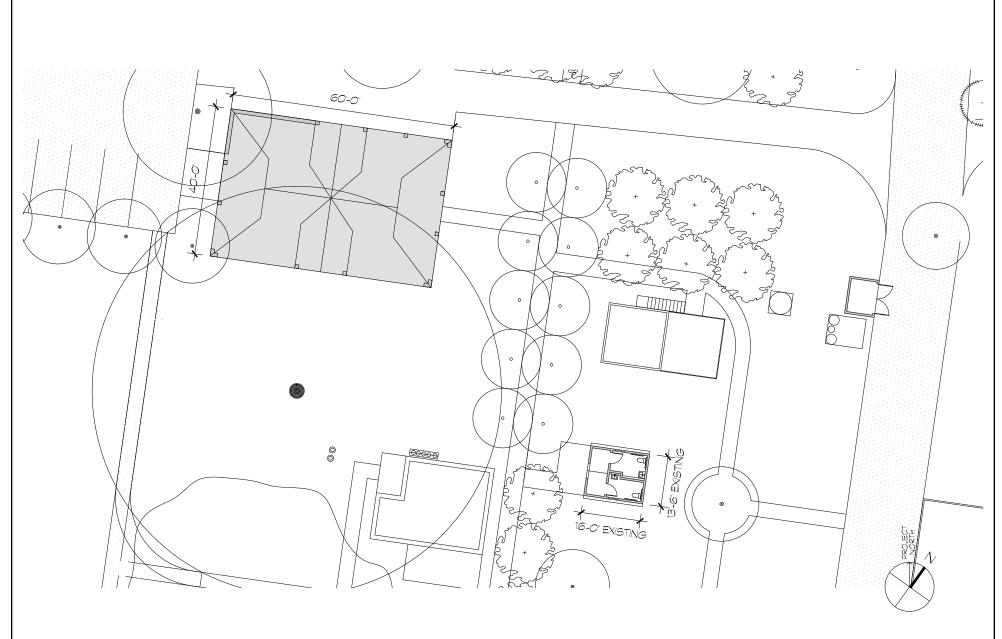




WINERY ELEVATIONS

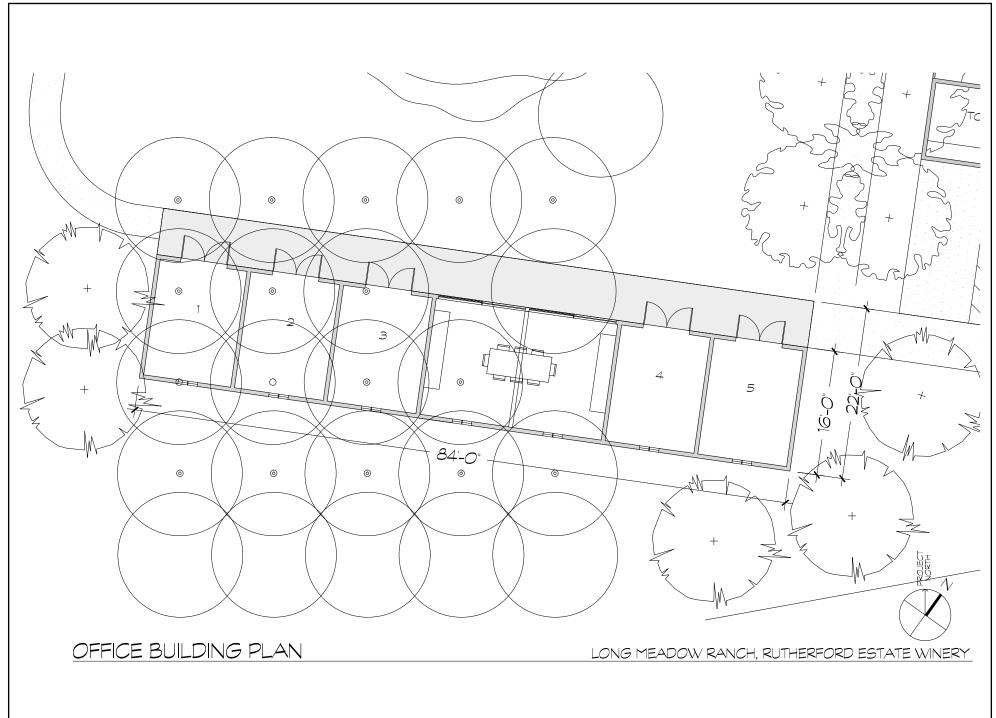


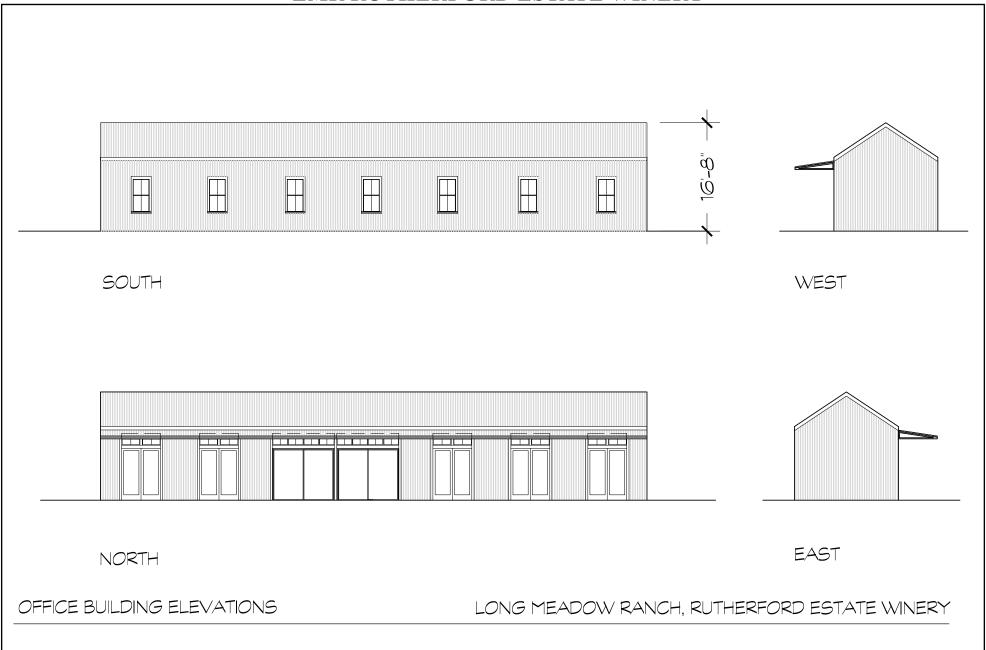
PROPOSED OFFICE DETAIL



PAVILION AND BATHROOM BUILDING PLAN

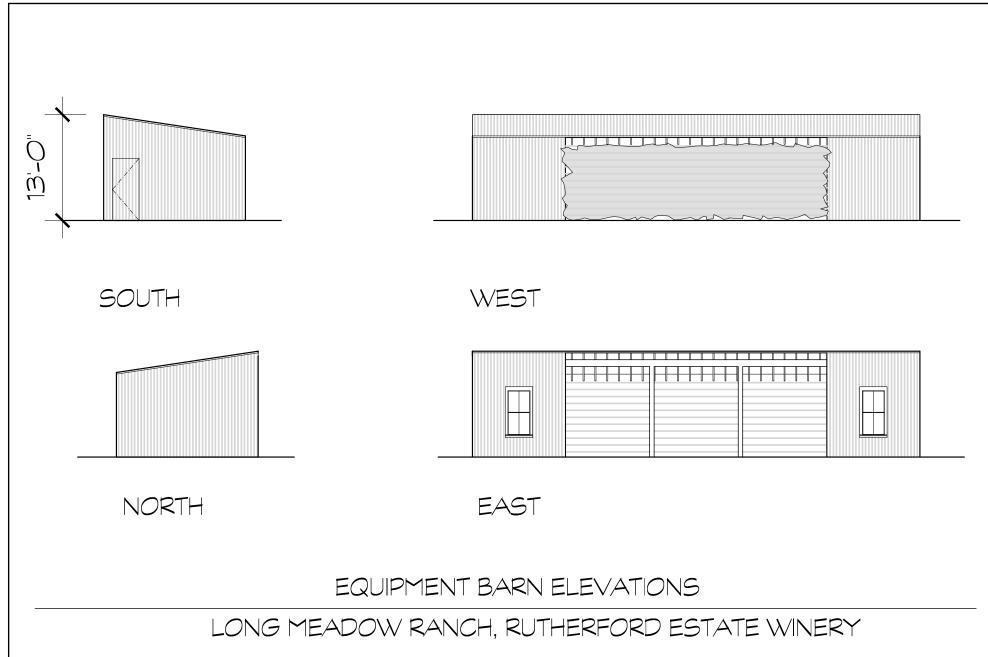
LONG MEADOW RANCH, RUTHERFORD ESTATE WINERY AUGUST 15, 2013

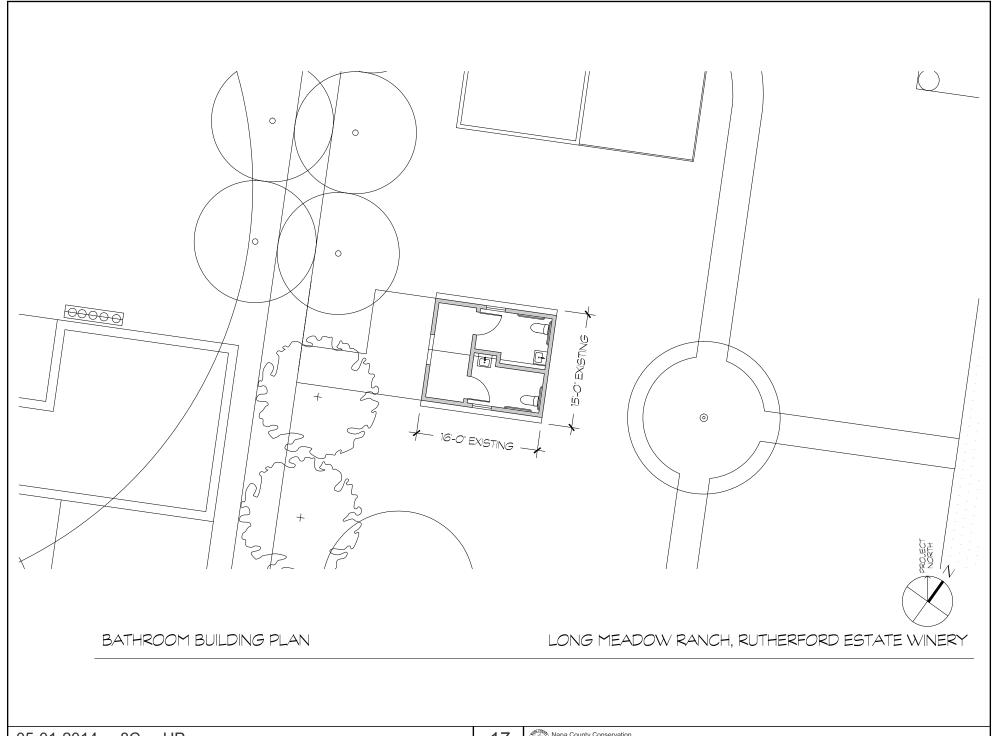


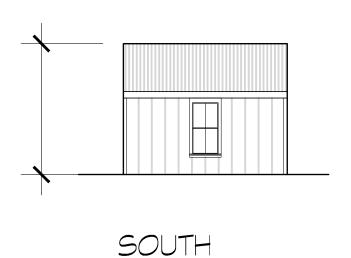


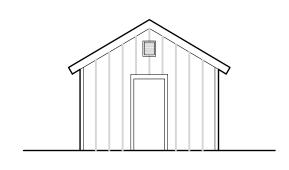


15

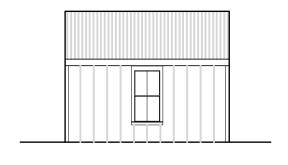


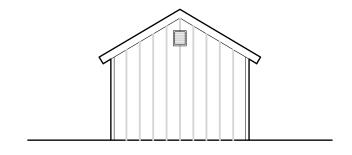






WEST





EAST

BATHROOM BUILDING ELEVATIONS

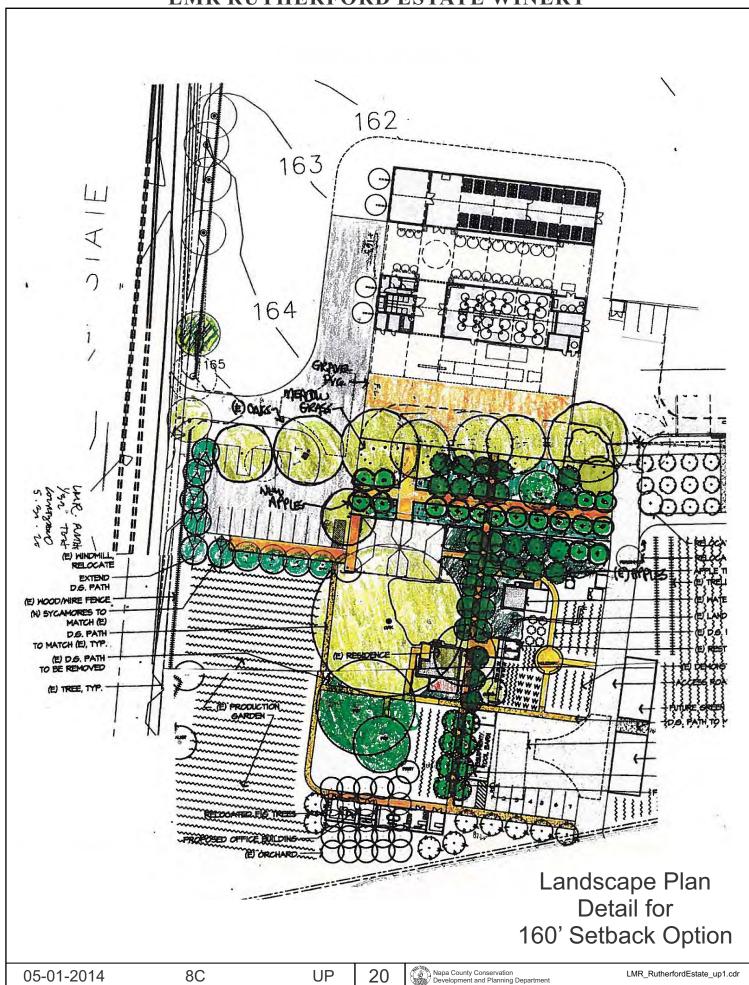
NORTH

LONG MEADOW RANCH, RUTHERFORD ESTATE WINERY

18



MASTER LANDSCAPE PLAN





Southwest View from Winery



East View from Winery



Looking South Down Office Pathway



East View from front of Winery



Looking West at Pavilion



Looking East at Gardens from Greenhouse



Looking South at Office Pathway From Visitor Parking Lot



Looking East at Greenhouse from West End of Office



Looking East at Greenhouse from West End of Office



Looking North from Office Down Pathway



Looking Northeast at Pavilion



Looking Northwest at Bathroom and Water Tower



Looking North At Visitor Parking Lot from Employee Parking Lot



Looking Northeast at Winery Site



Looking Northeast at Winery Site from Visitor Parking Lot



Looking South from Front(west) Face of Winery



Looking Southwest at Green House & Office



View of Winery Site from Greenhouse



Looking Southwest at Pavilion



Looking West from Winery at Grgich Winery Roof Line

UP



from North Across Vineyard



of Relocated Gate from Across Hwy 29



of Office Bldg. from Across Hwy 29

UP