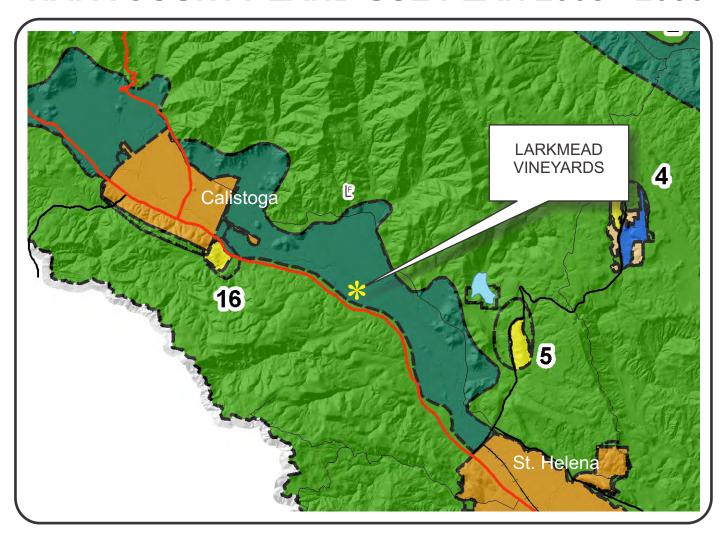
NAPA COUNTY LAND USE PLAN 2008 - 2030



LEGEND

URBANIZED OR NON-AGRICULTURAL

Cities

Urban Residential **

Rural Residential **

Industrial

Public-Institutional

Study Area

OPEN SPACE

Agriculture, Watershed & Open Space

Agricultural Resource

APN 020-240-001 See Action Item AG/LU-114.1 regarding agriculturally zoned areas within these land use designations 05-29-2012 10C MOD

TRANSPORTATION

Mineral Resource

- Railroad

Limited Access Highway

Major Road

Secondary Road

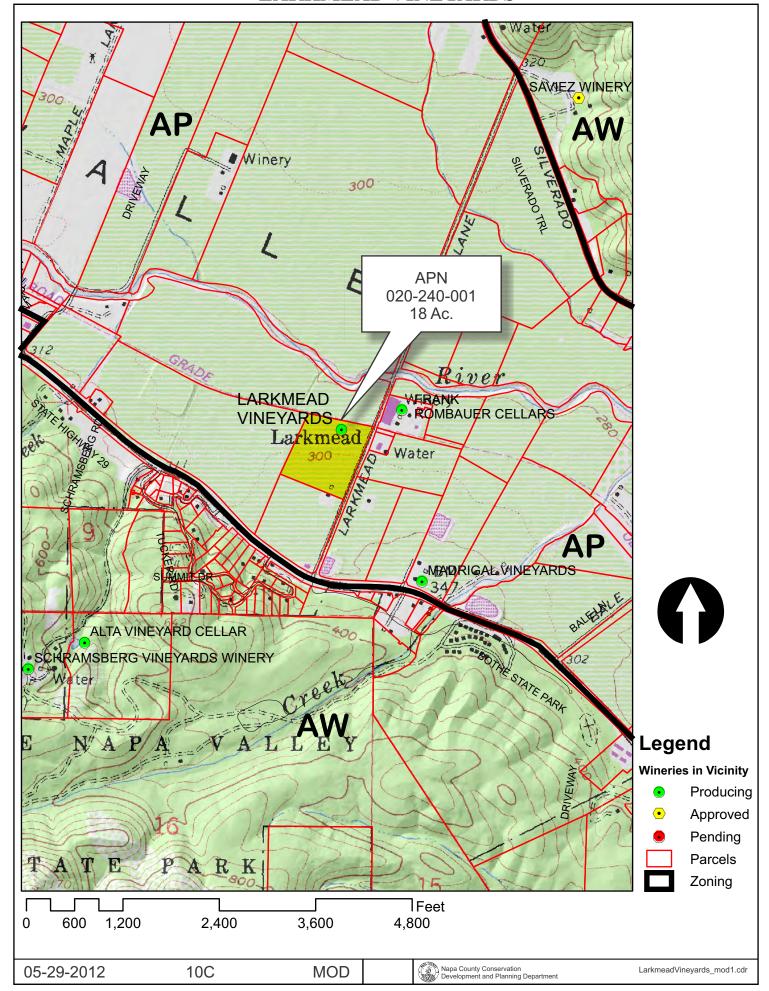
Airport

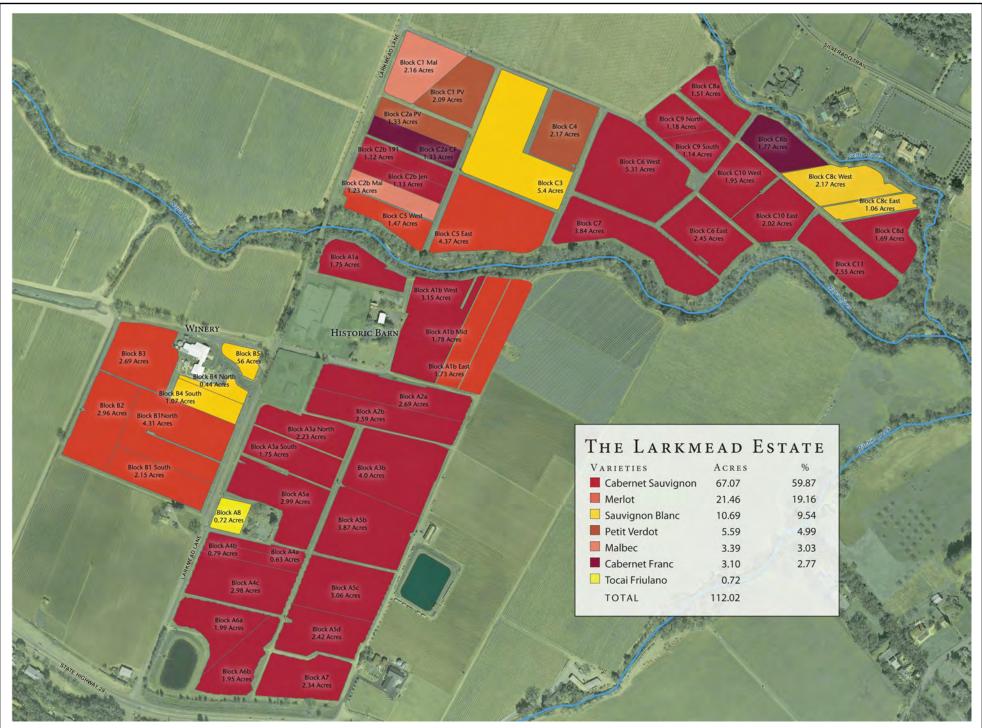
Airport Clear Zone

Landfill - General Plan

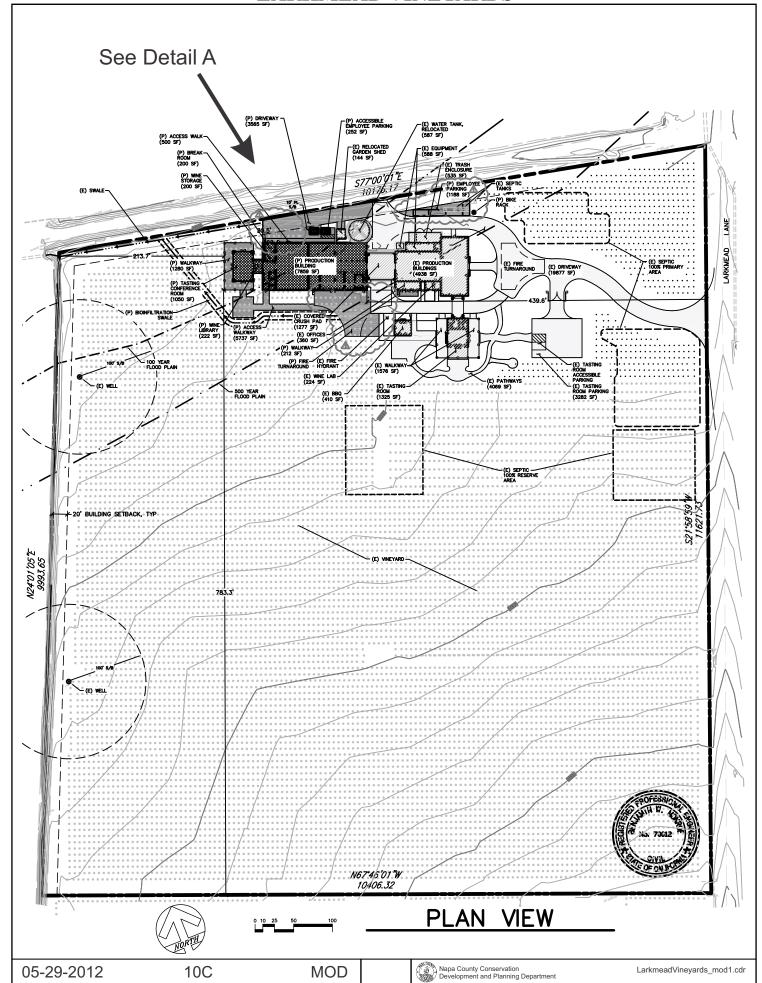


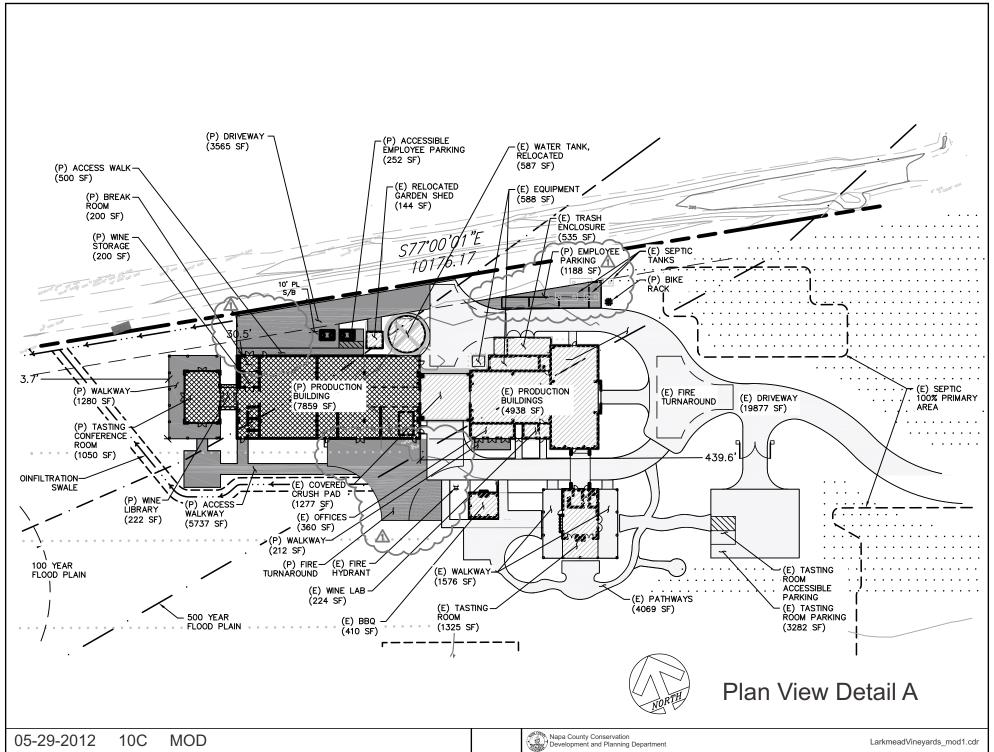


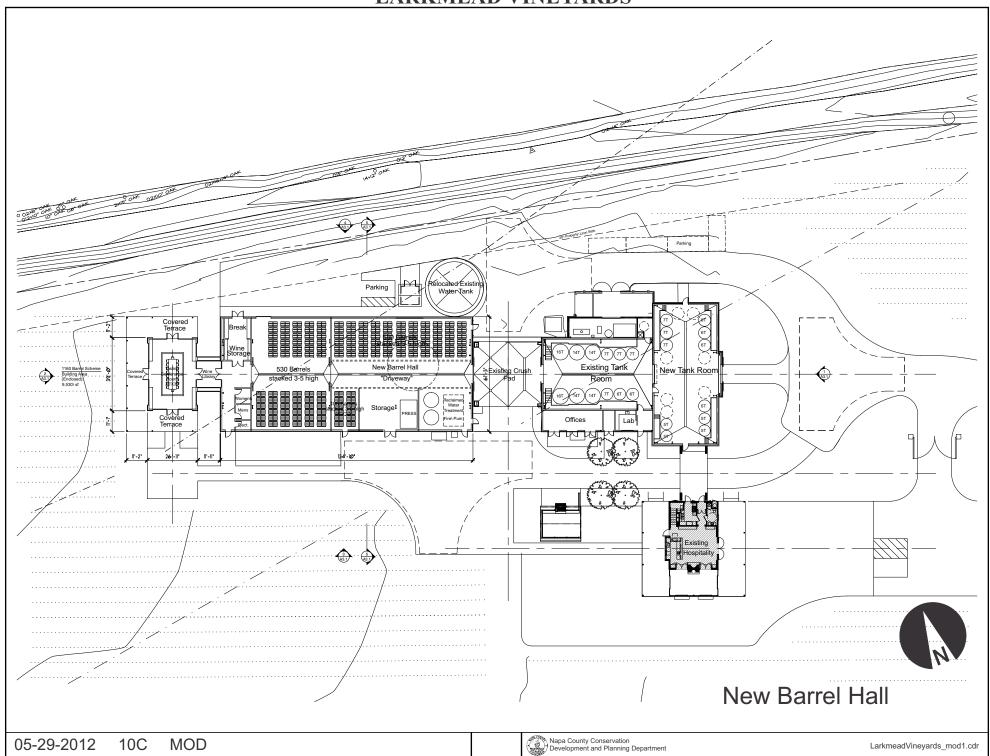


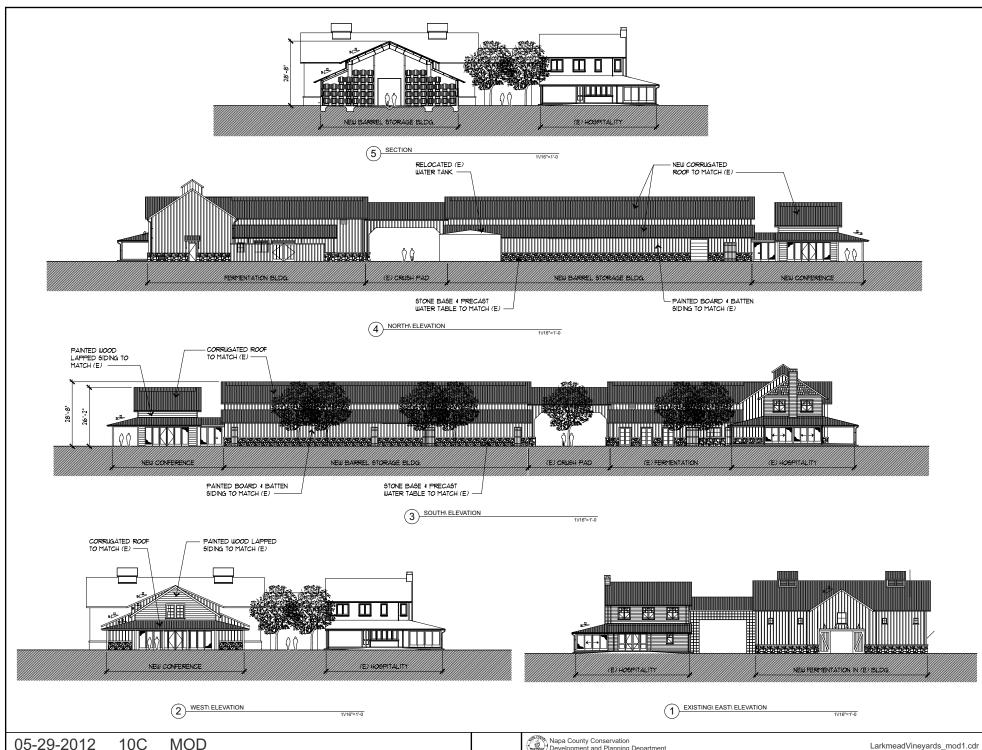












OUTLINE OF NEW BARREL BUILDING BEYOND GENERALLY OBSCURED BY EXISTING BUILDINGS AND LANDSCAPING



VIEW OF EXISTING WINERY FROM LARKMEAD LANE

MOD


EXISTING FIRE WATER TANK TO BE RELOCATED TO EAST SIDE OF WINERY

EXISTING DOMESTIC WATER TANK AND FIRE PUMP TO BE LOCATED WITHIN NEW BARREL BUILDING



NORTHWEST ELEVATION OF EXISTING WINERY

NEW BARREL BUILDING FINISHES AND PROFILE TO MATCH EXISTING WITH CORRUGATED METAL ROOFING, PAINTED BOARD AND BATTEN WOOD SIDING AND SYAR STONE BASE, TYPICAL.



VIEW OF EXISTING WINERY FROM VINEYARD TO THE WEST

MOD