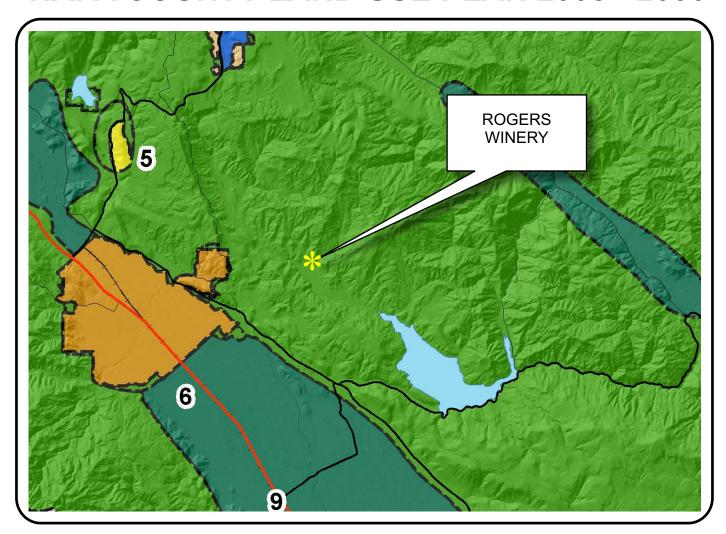
NAPA COUNTY LAND USE PLAN 2008 - 2030



LEGEND

APN

025-180-069

01-21-2011

URBANIZED OR NON-AGRICULTURAL



Urban Residential 💥



Industrial

Public-Institutional

Study Area

OPEN SPACE

Agriculture, Watershed & Open Space

Agricultural Resource

See Action Item AG/LU-114.1 regarding agriculturally zoned areas within these land use designations

TRANSPORTATION

Mineral Resource

·--- Railroad

Limited Access Highway

Major Road

—— Secondary Road

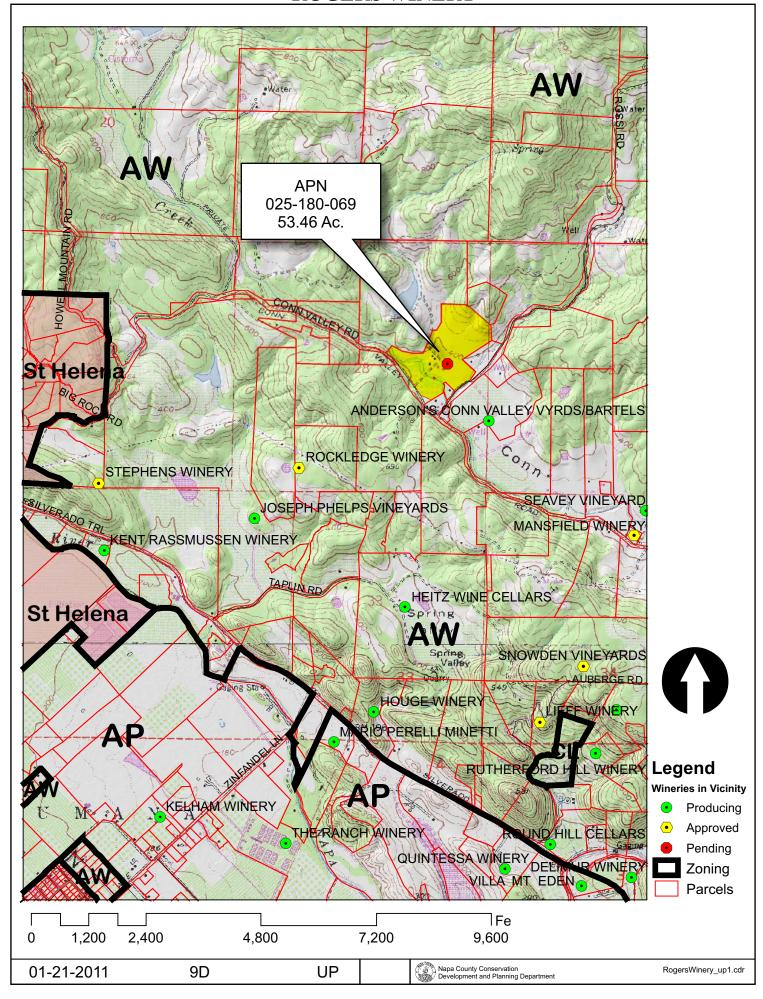
—— Airport

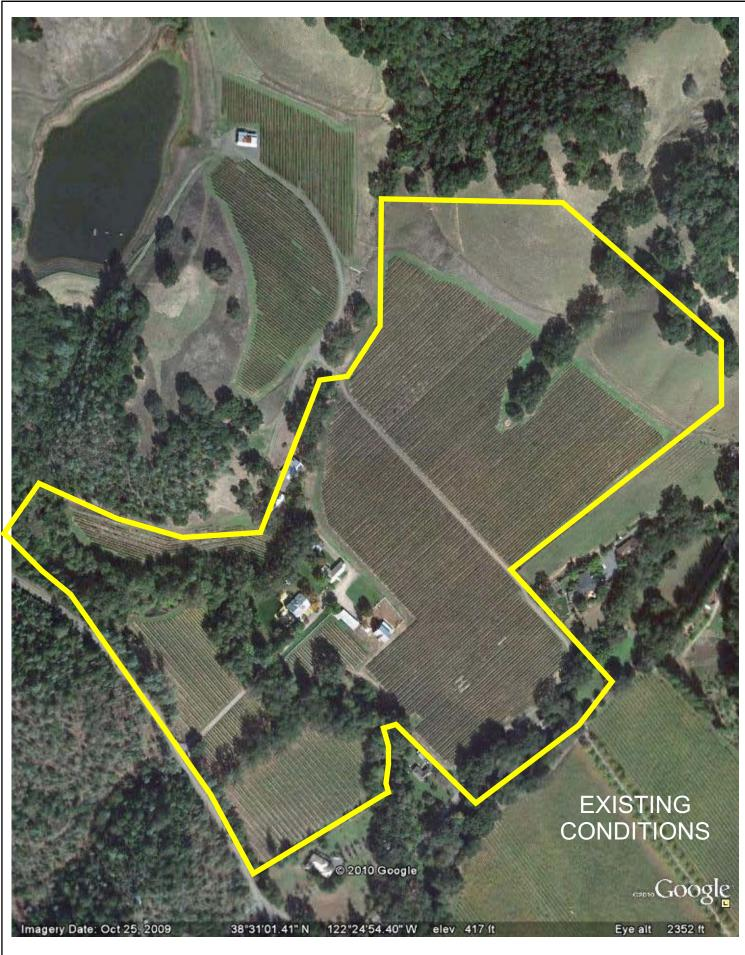
Airport Clear Zone

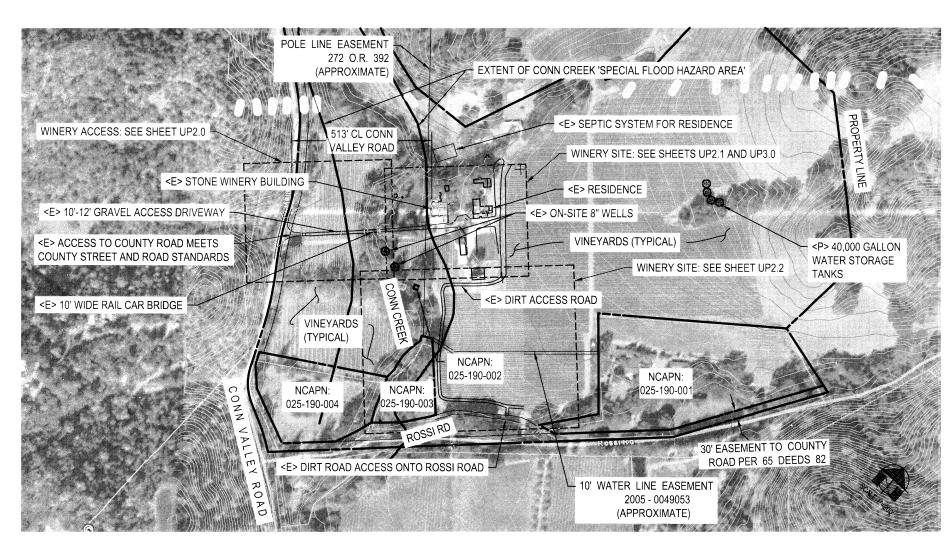
Landfill - General Plan









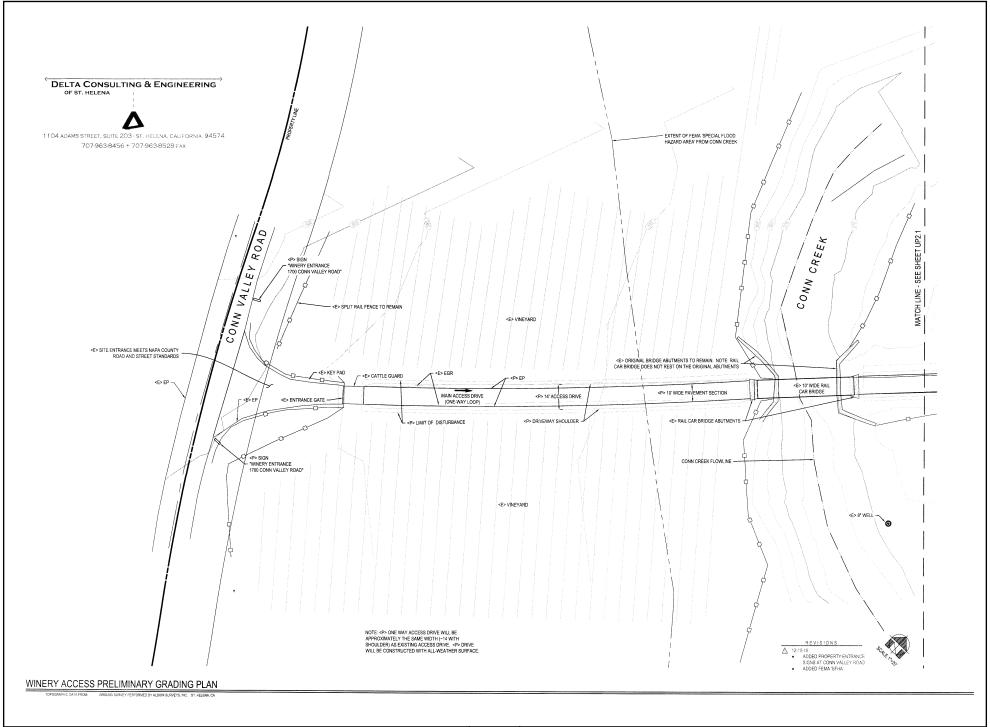


EXISTING OVERALL SITE PLAN

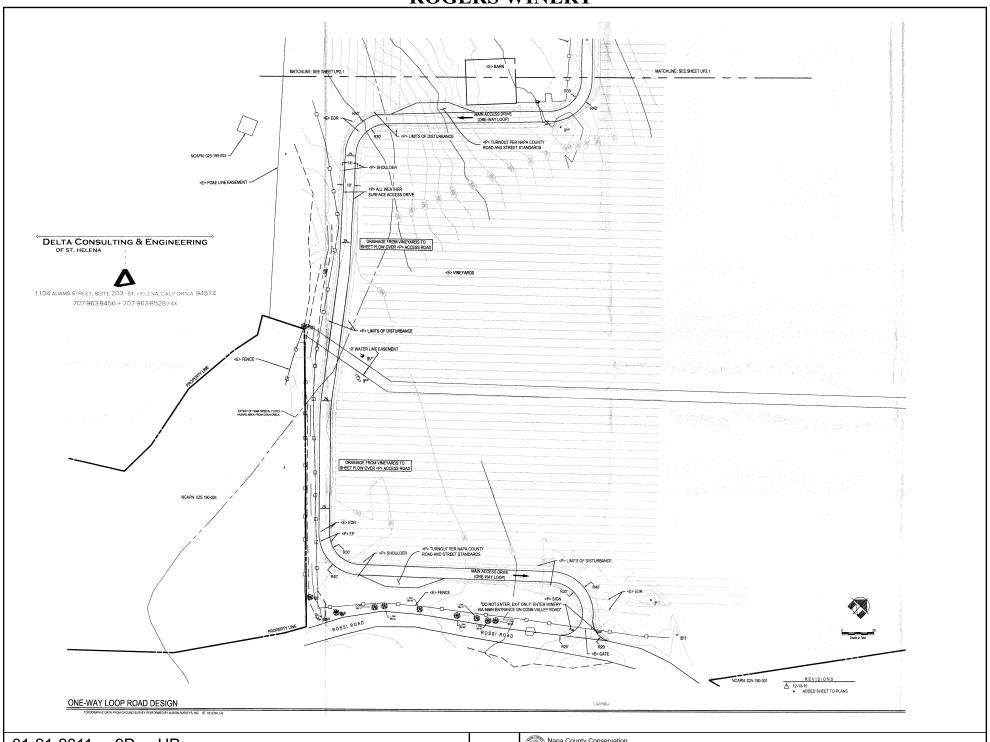
TOPOGRAPHIC MAPPING FROM NAPA COUNTY GIS

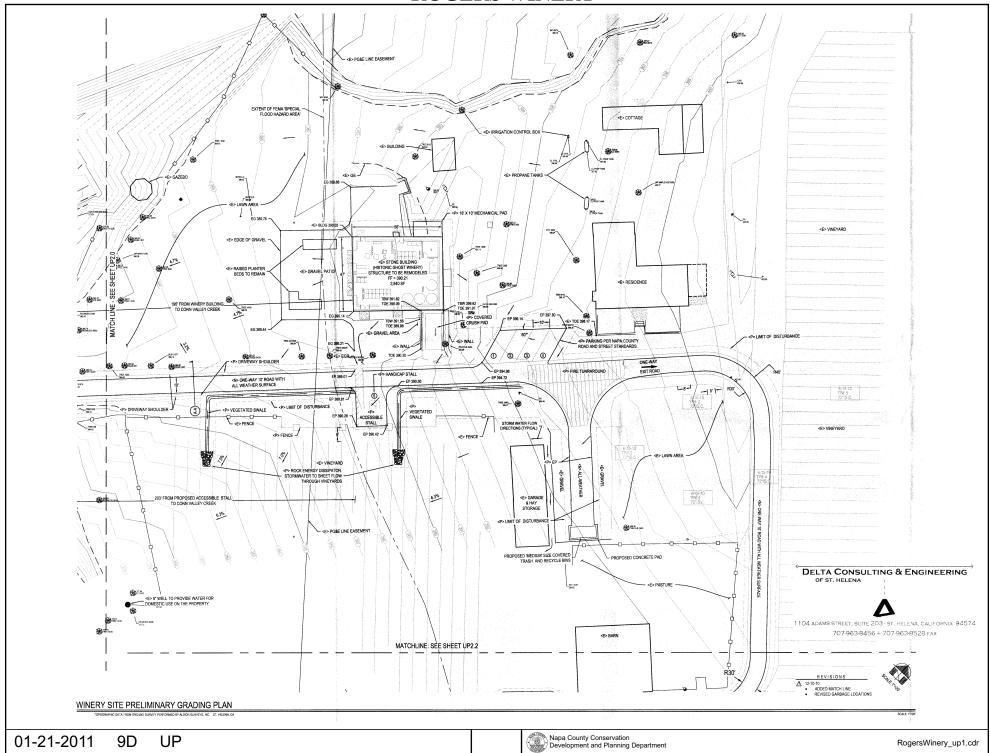
SCALE: 1" = 200"

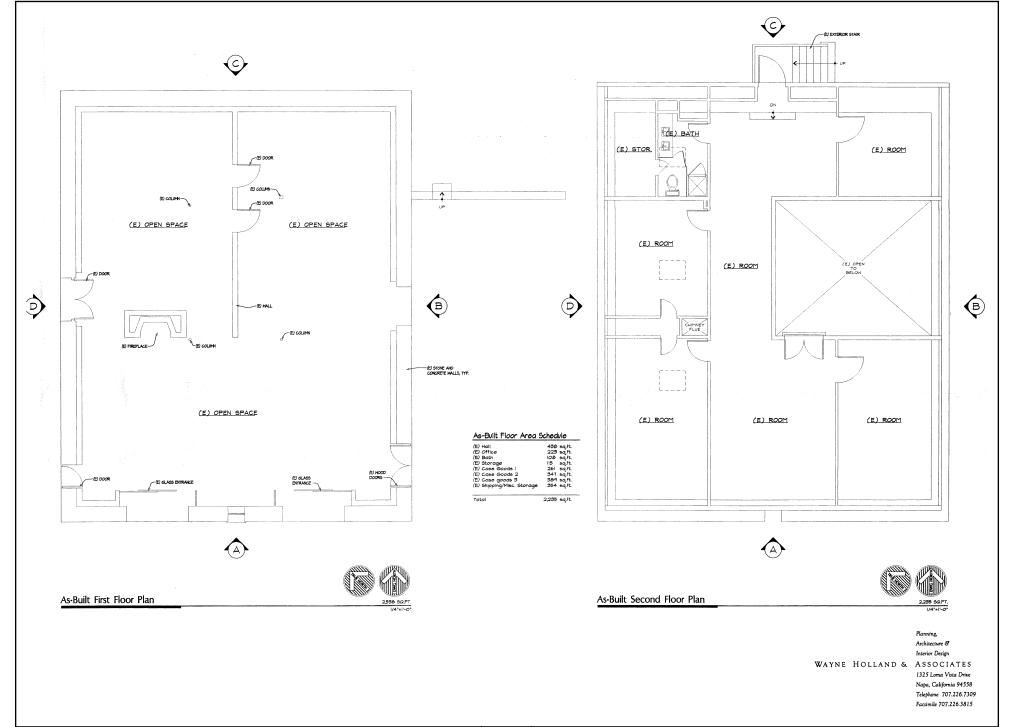


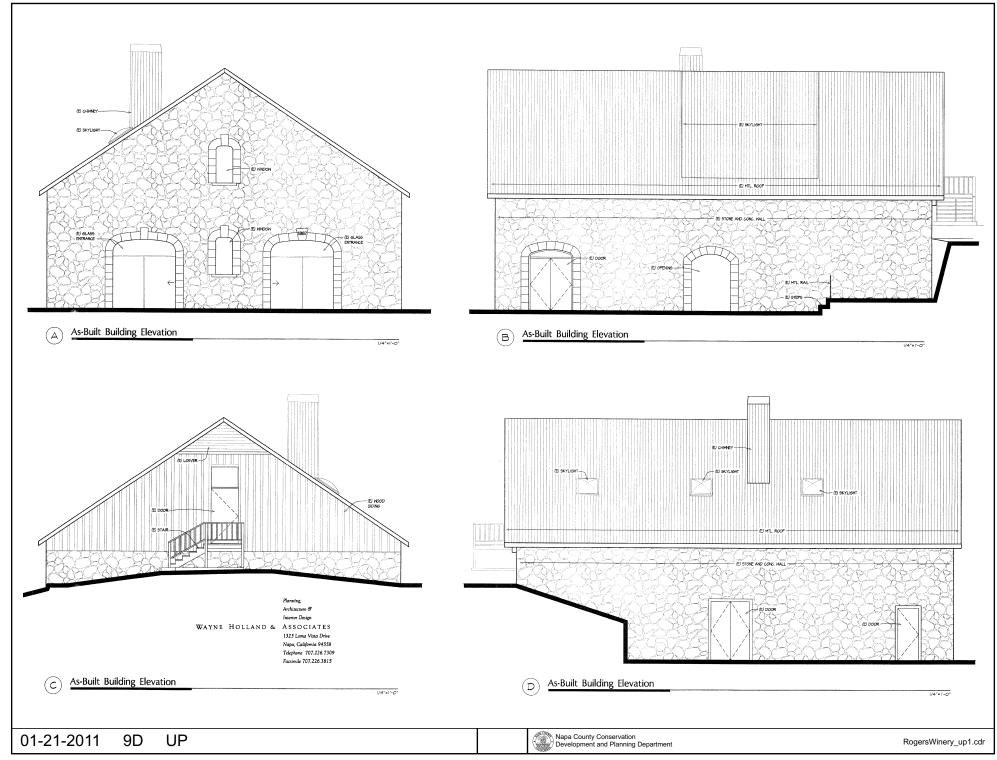


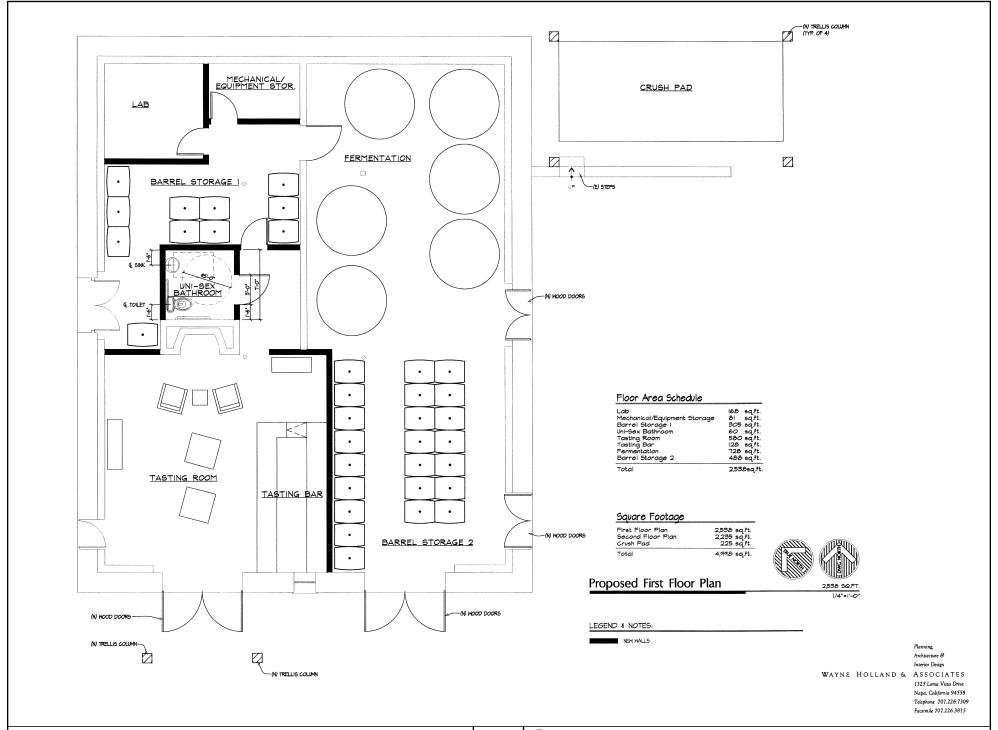
9D

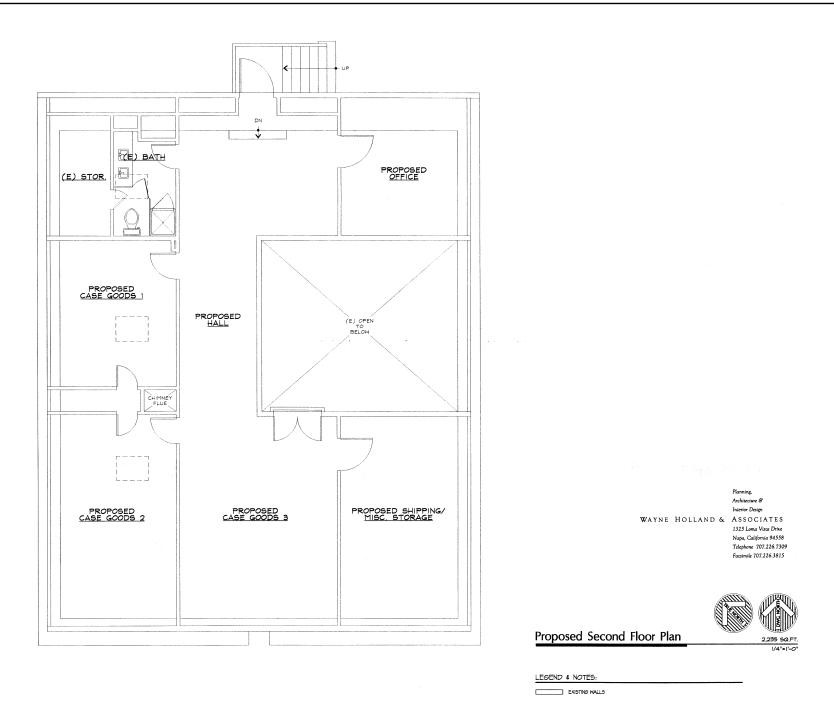


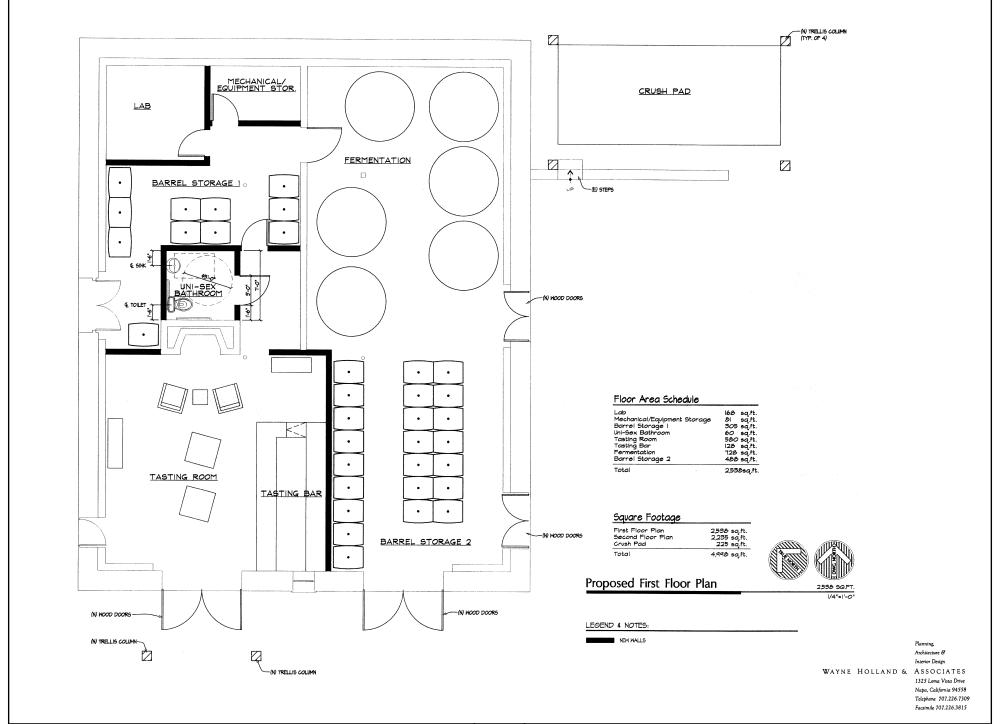




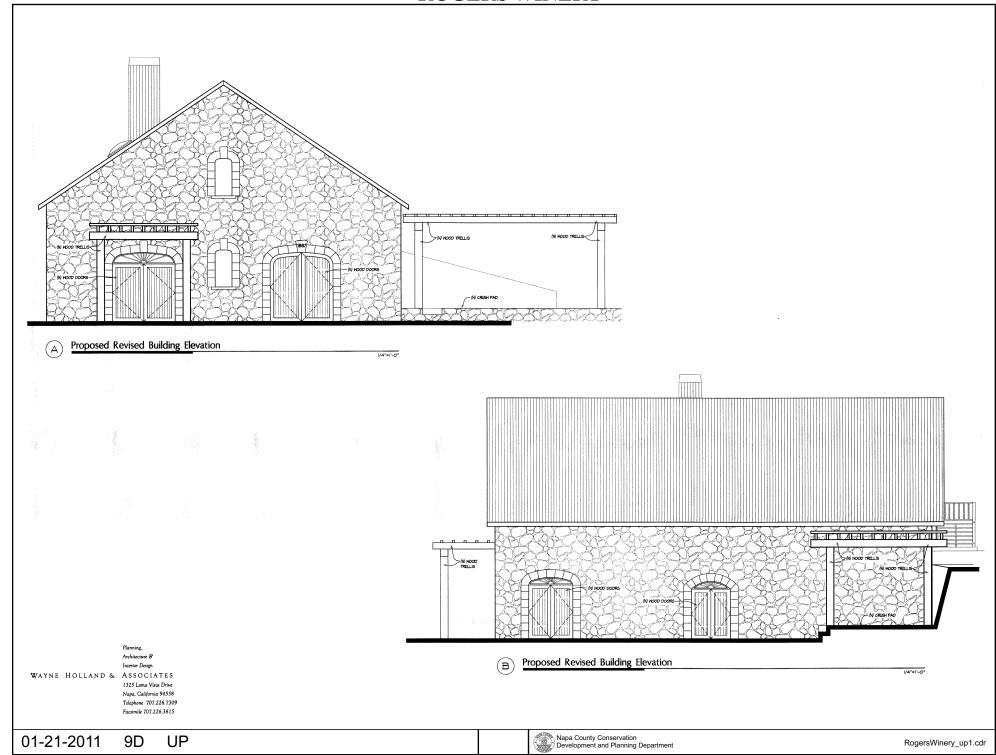


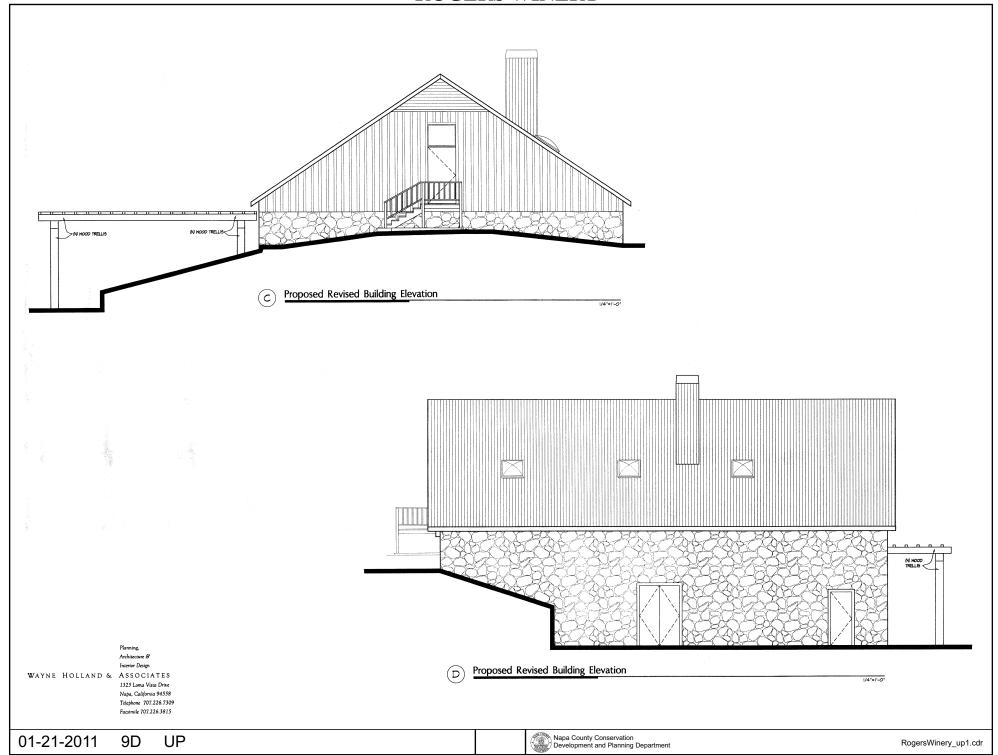








UP













RogersWinery_up1.cdr



