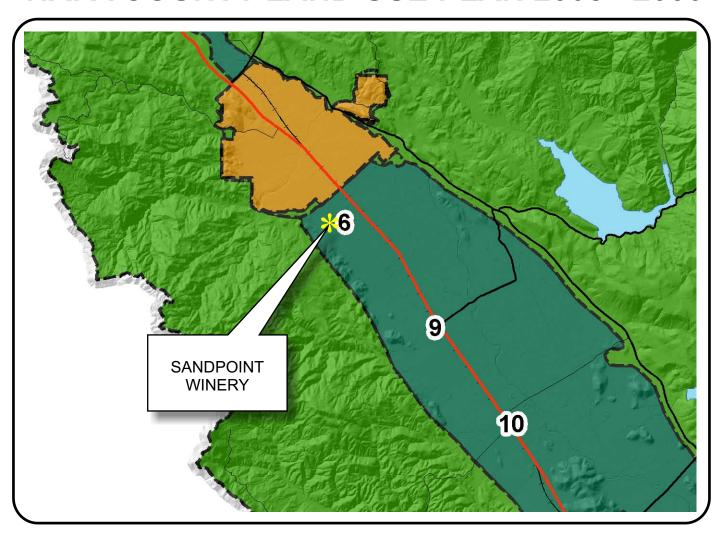
NAPA COUNTY LAND USE PLAN 2008 - 2030



LEGEND

URBANIZED OR NON-AGRICULTURAL

Cities Urban Residential **

Rural Residential **

Industrial

Public-Institutional

Study Area

OPEN SPACE

Agriculture, Watershed & Open Space

Agricultural Resource

APN 027-120-056 * See Action Item AG/LU-114.1 regarding agriculturally zoned areas within these land use designations 06-25-2010

TRANSPORTATION

Mineral Resource

- Railroad

Limited Access Highway

Major Road

Secondary Road

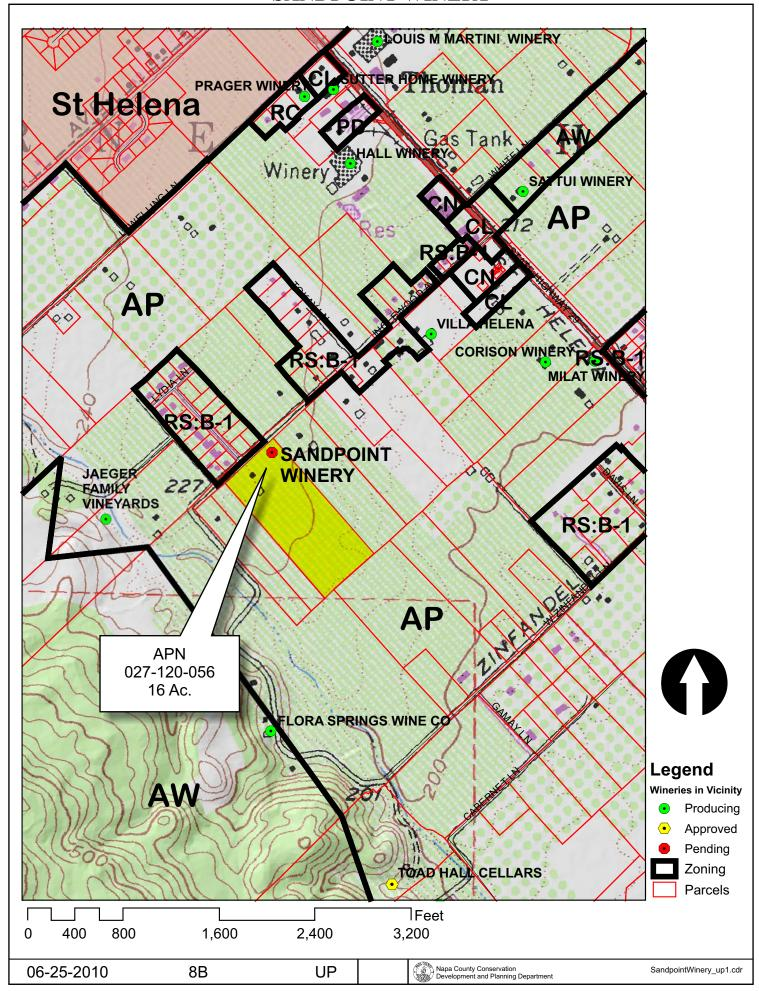
Airport

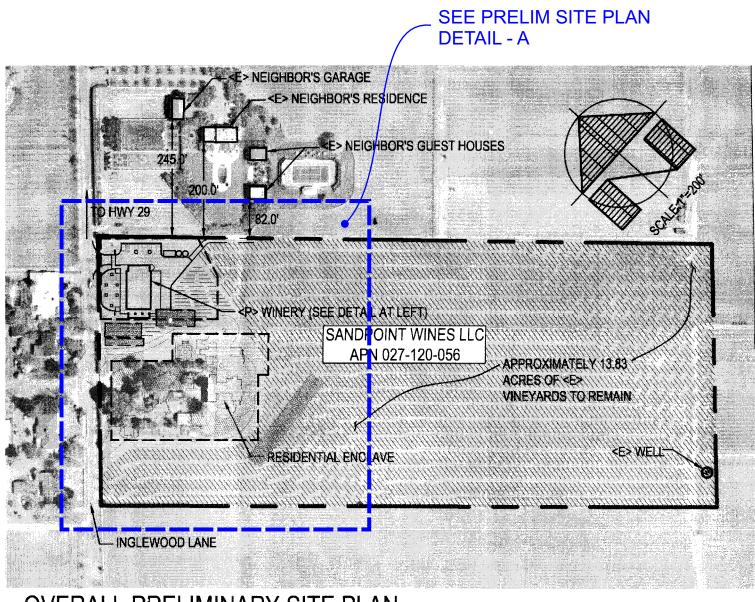
Airport Clear Zone

Landfill - General Plan



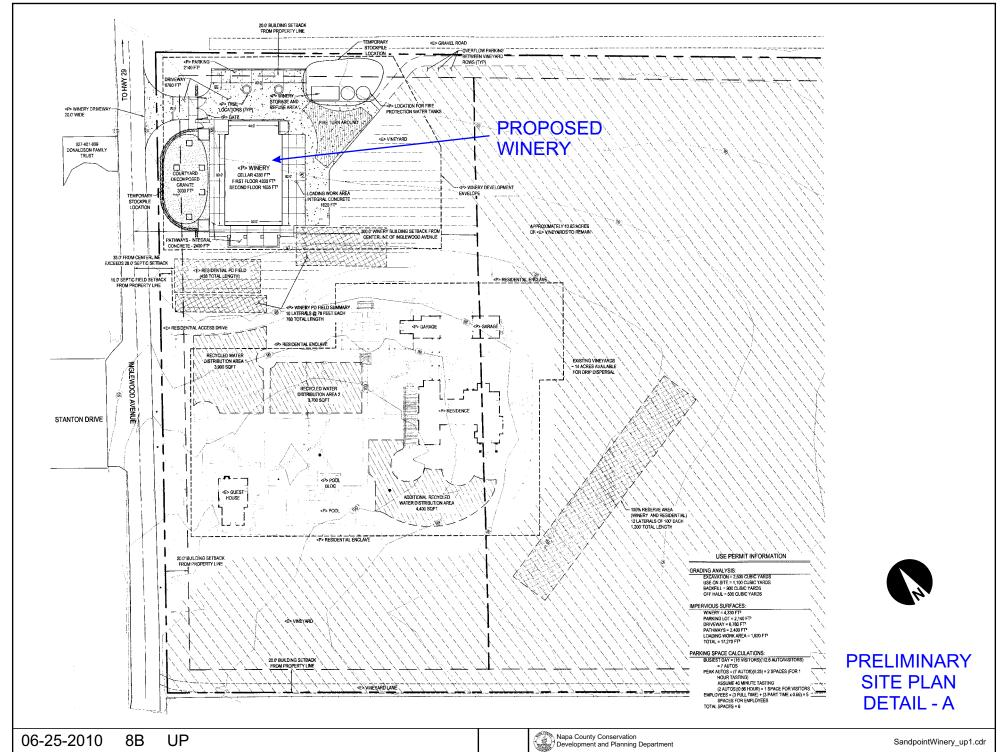


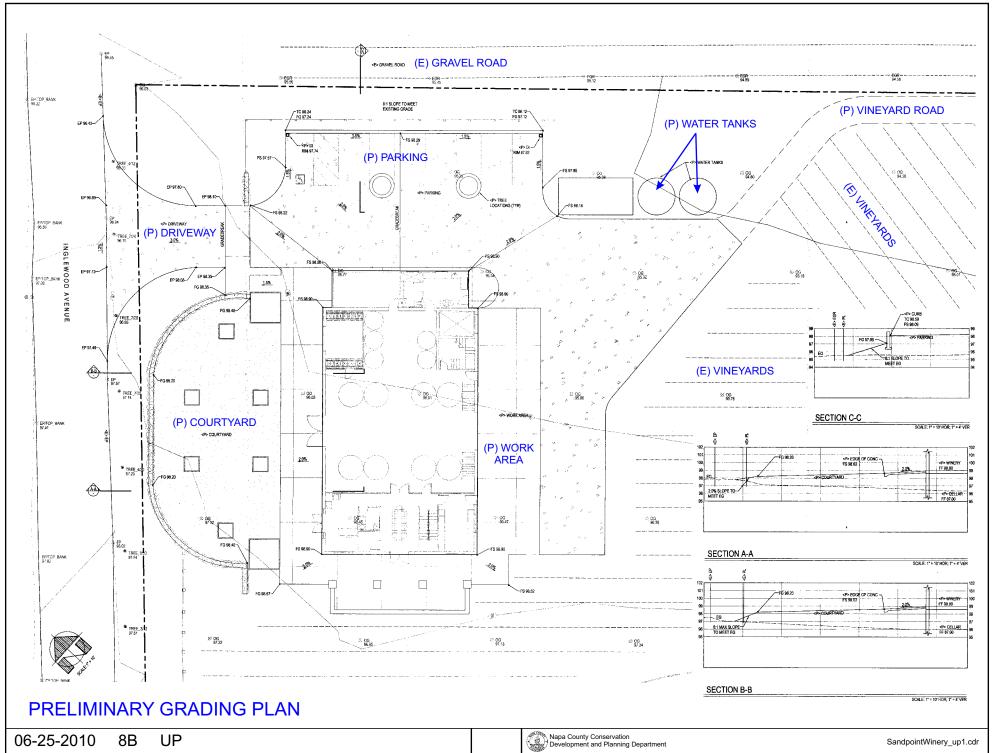


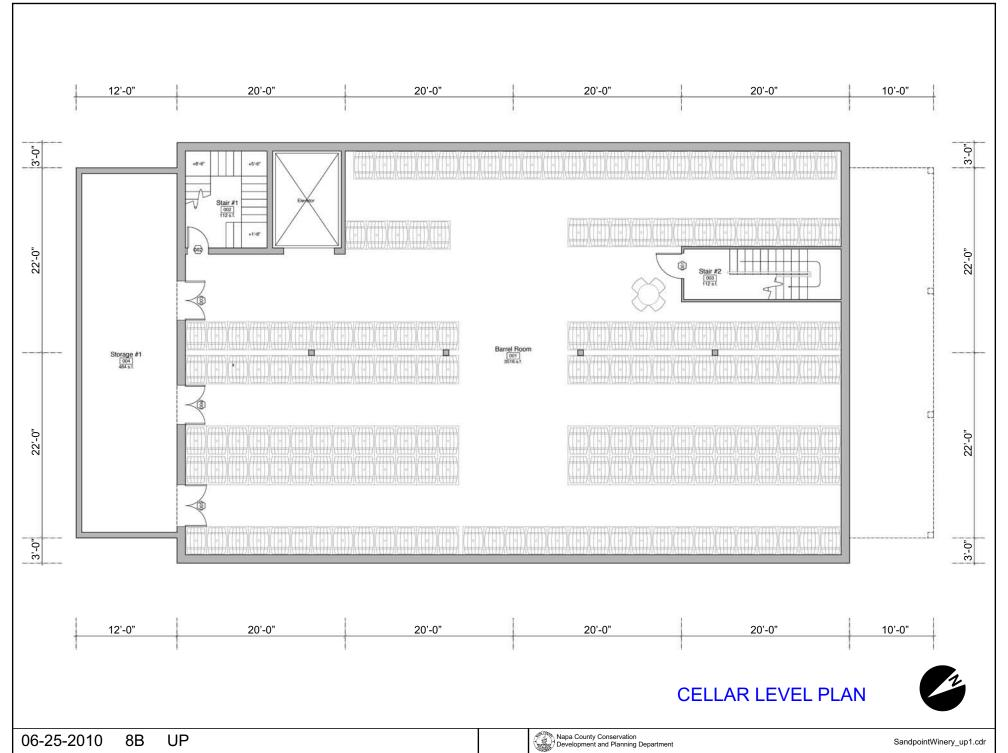


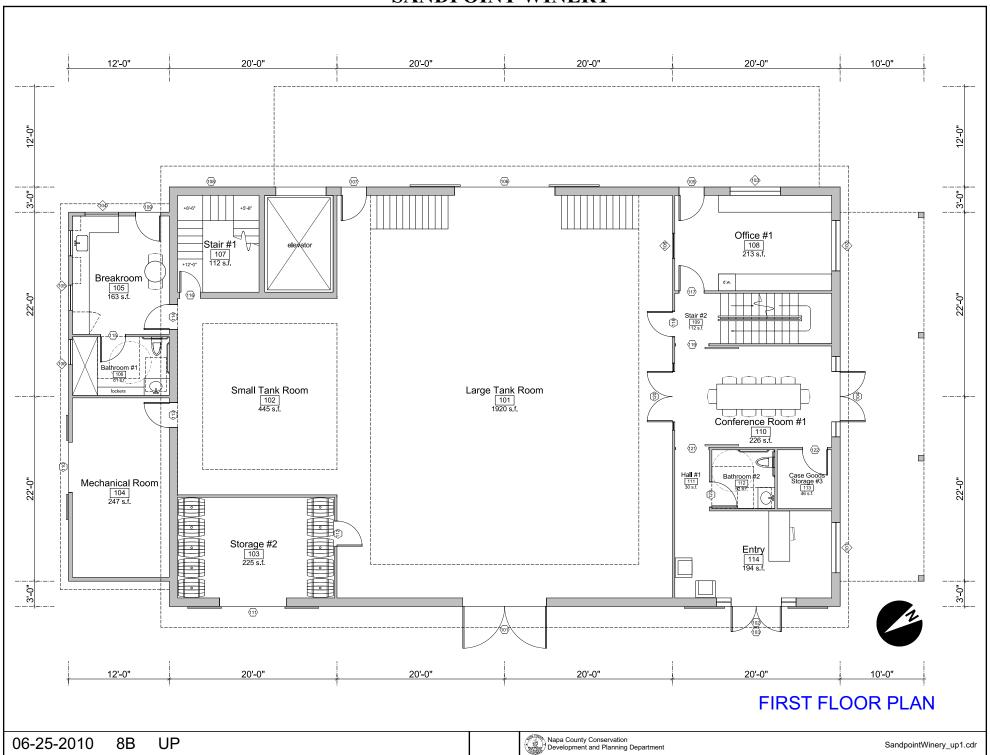
OVERALL PRELIMINARY SITE PLAN

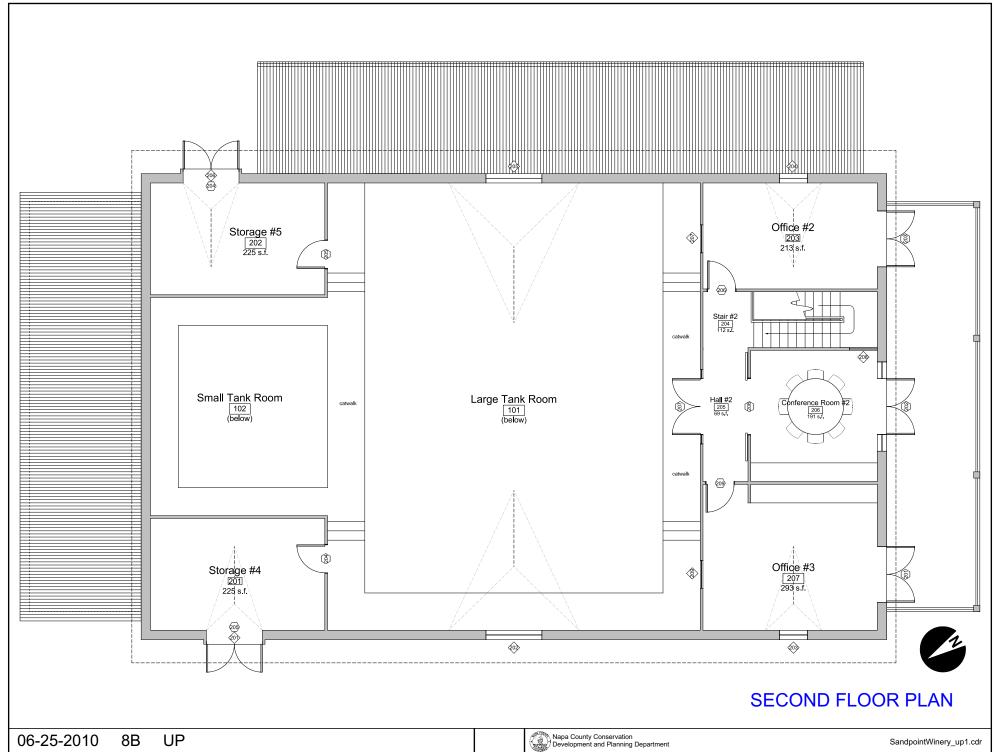
SCALE:1"=200'

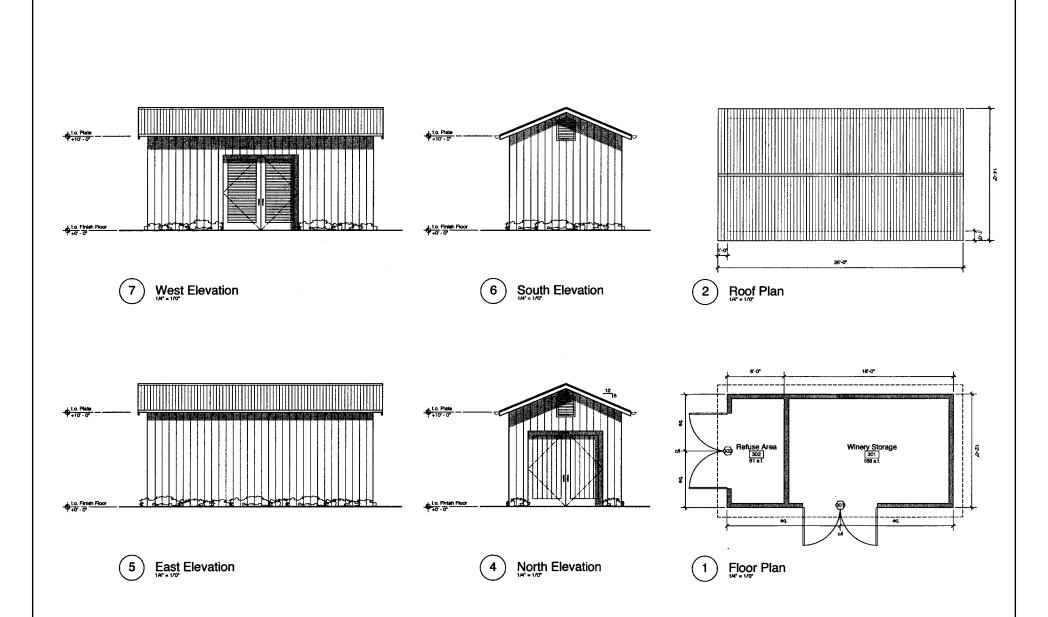












WINERY STORAGE BLDG.

UP

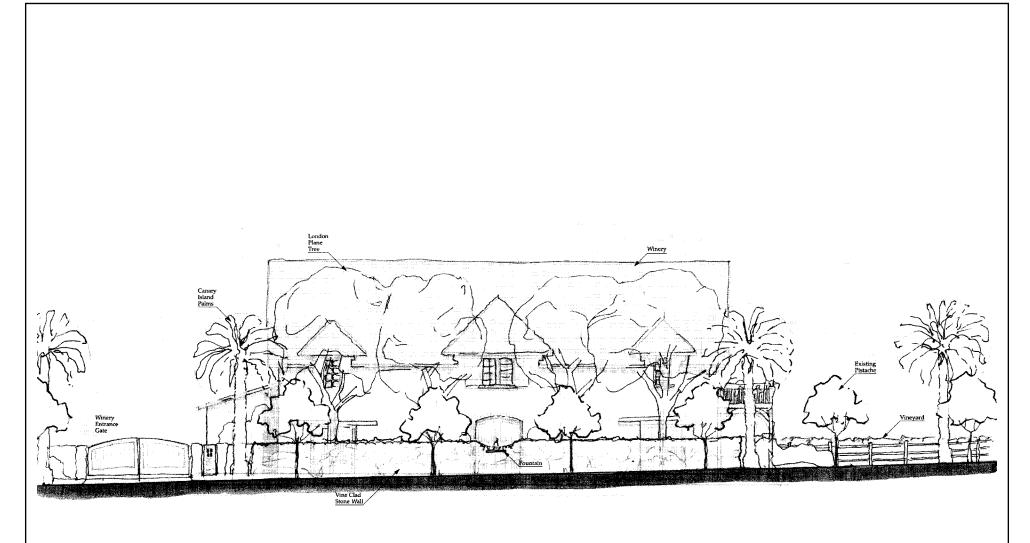




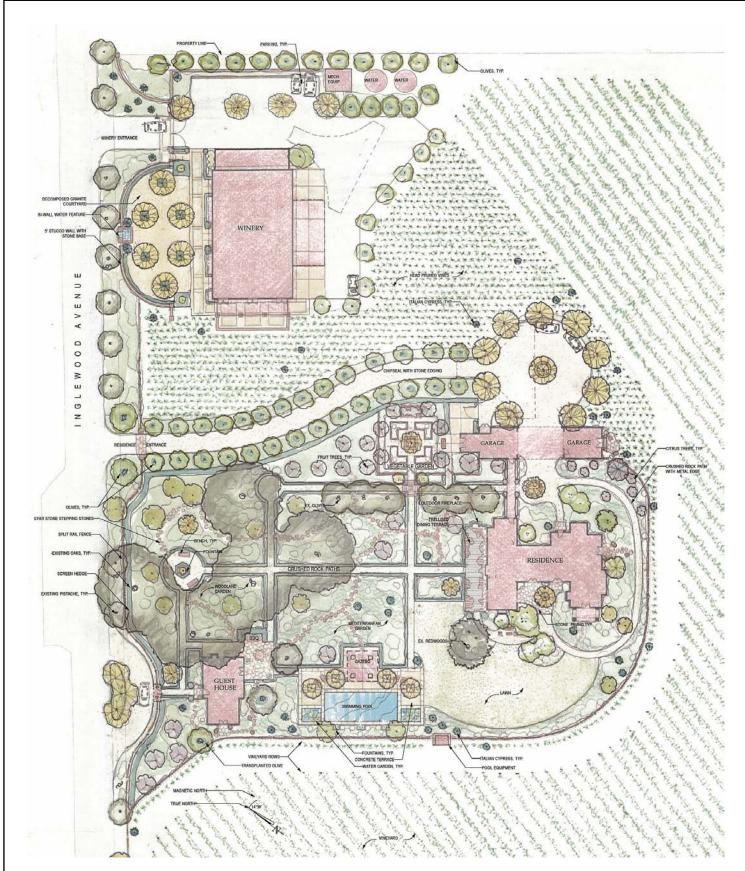


SOUTH ELEVATION





CONCEPTUAL ELEVATIONS



MASTER SCHEMATIC SITE PLAN

UP





COLOR SCHEME



DEVELOPED AREAS IN VICINITY





