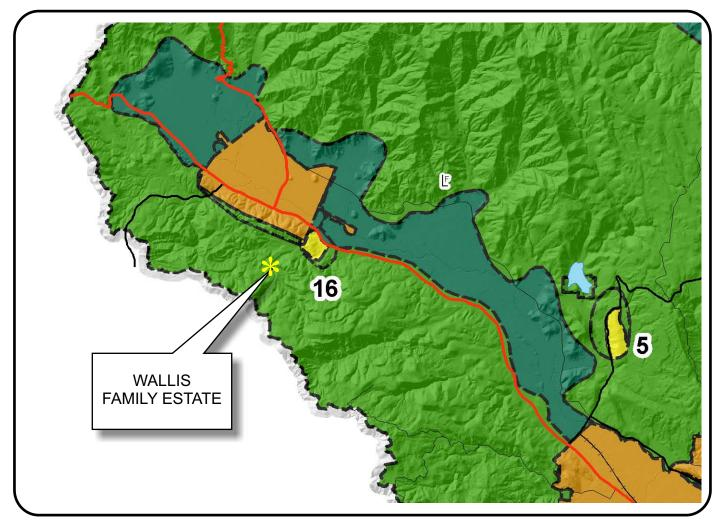
# NAPA COUNTY LAND USE PLAN 2008 - 2030





UP

10B

#### **URBANIZED OR NON-AGRICULTURAL**



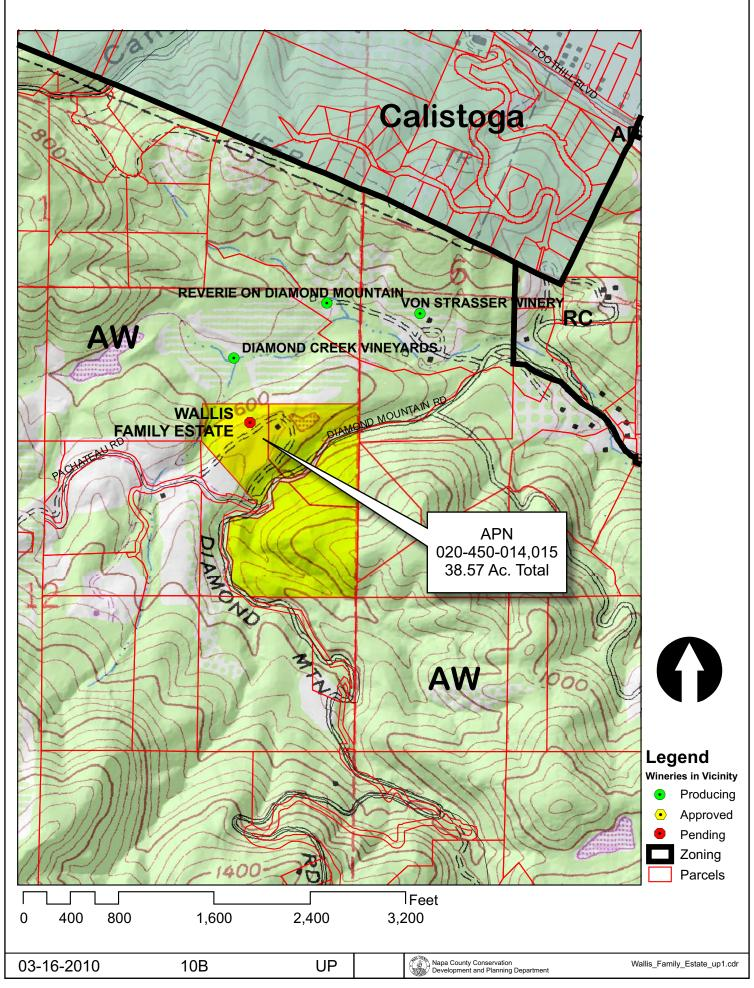
#### TRANSPORTATION

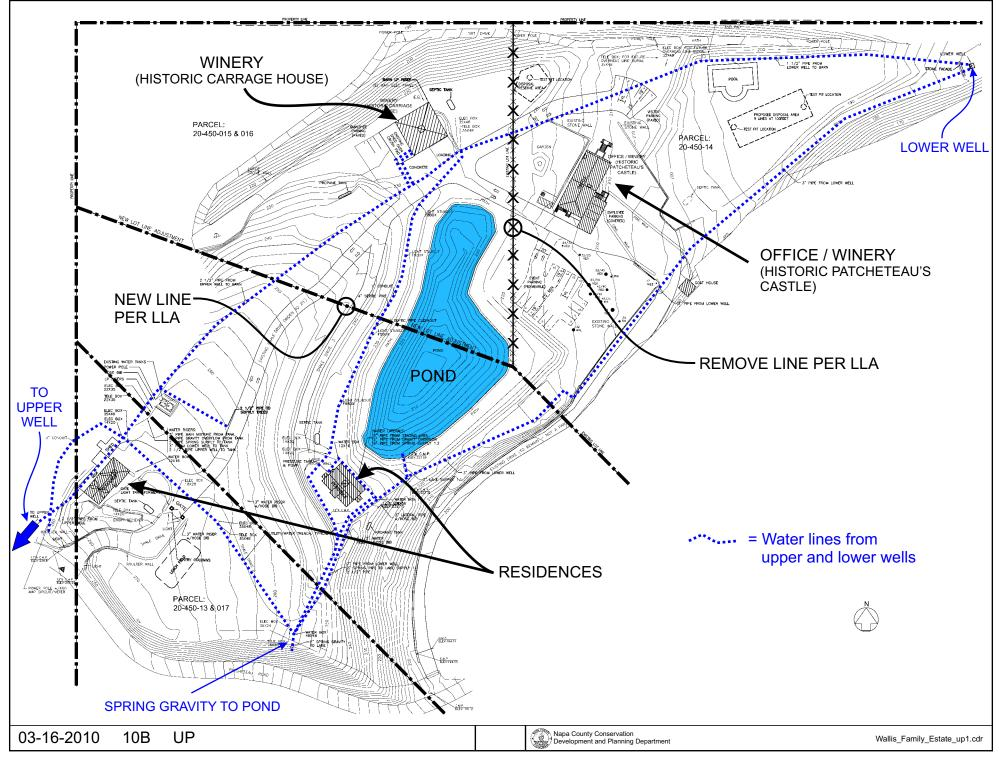
- **Mineral Resource**
- Railroad
- Limited Access Highway
  - Major Road
- Secondary Road
- Airport
- Airport Clear Zone
- Landfill General Plan Ŀ

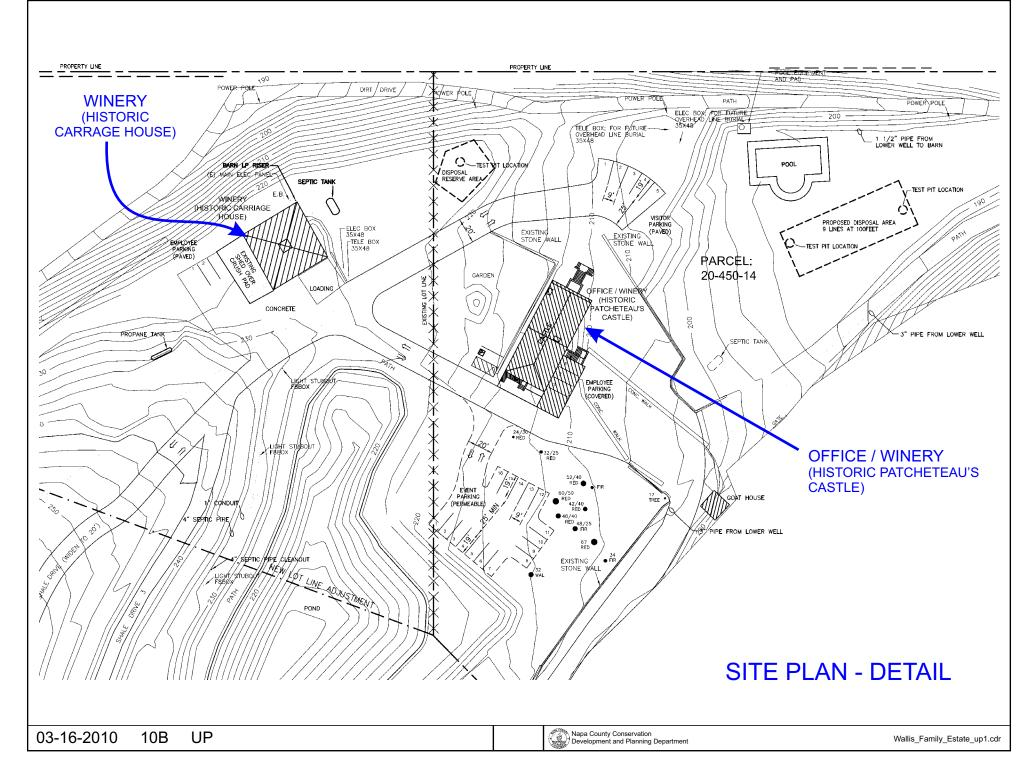


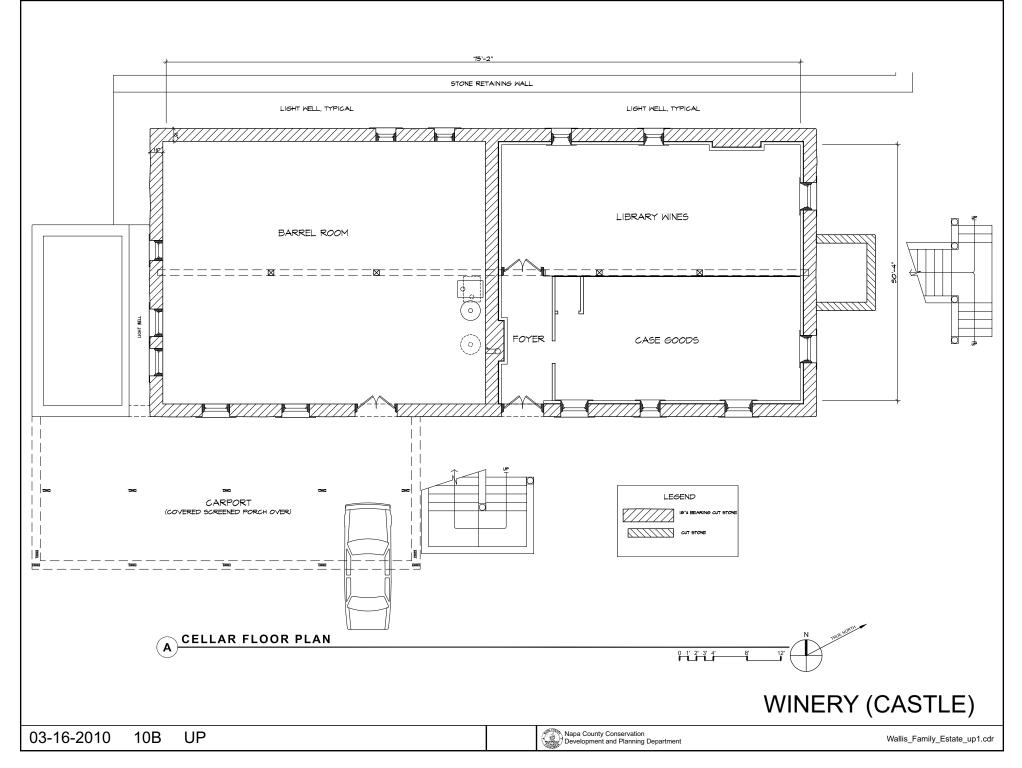


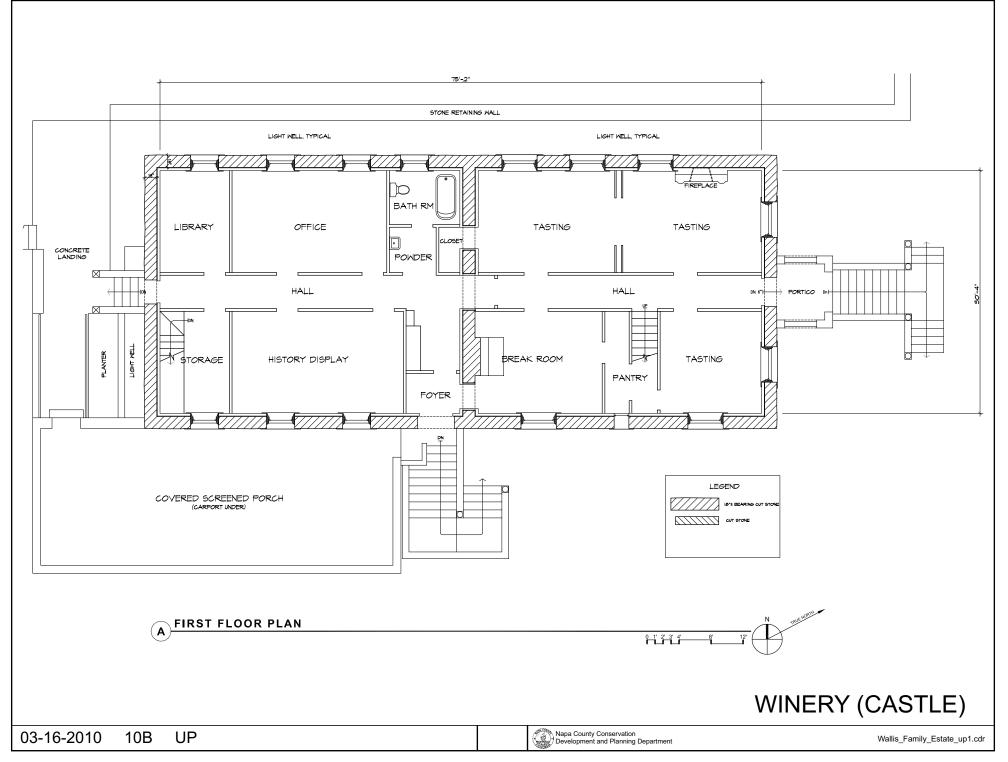
See Action Item AG/LU-114.1 regarding agriculturally zoned areas within these land use designations

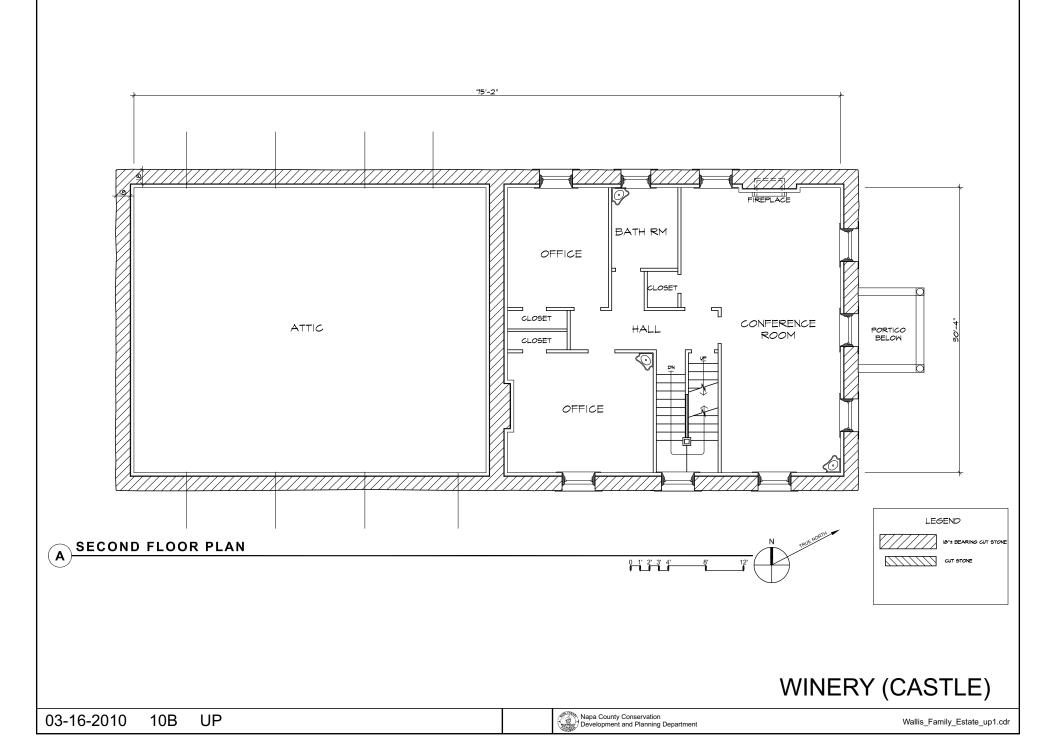


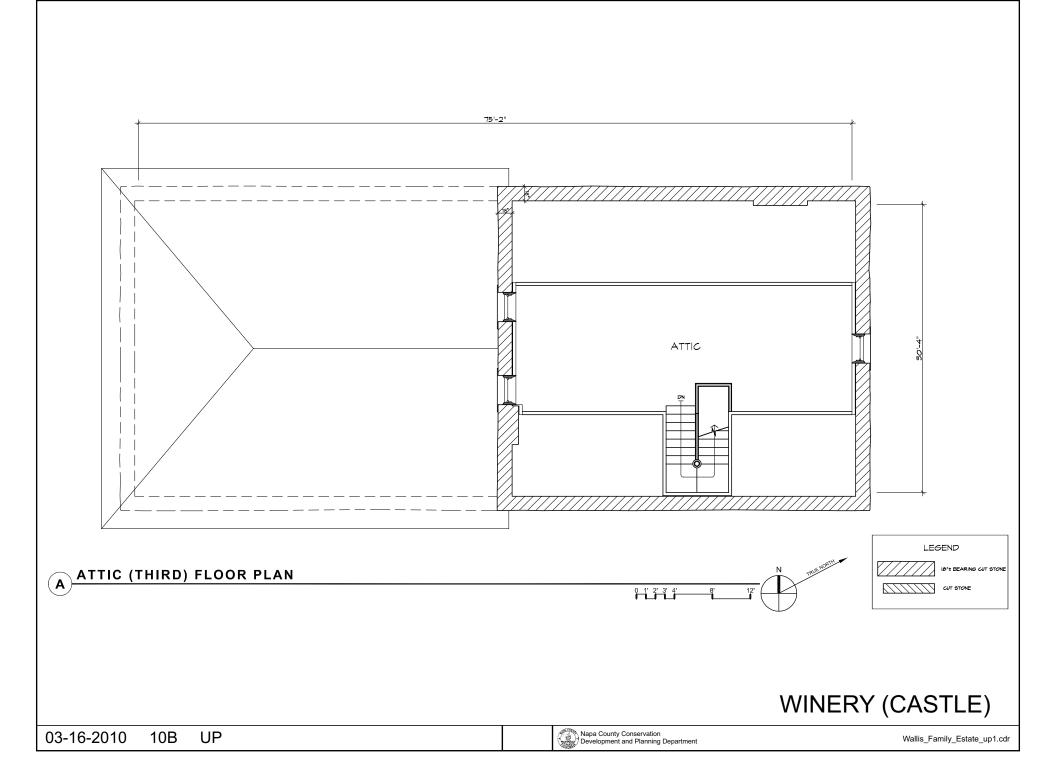





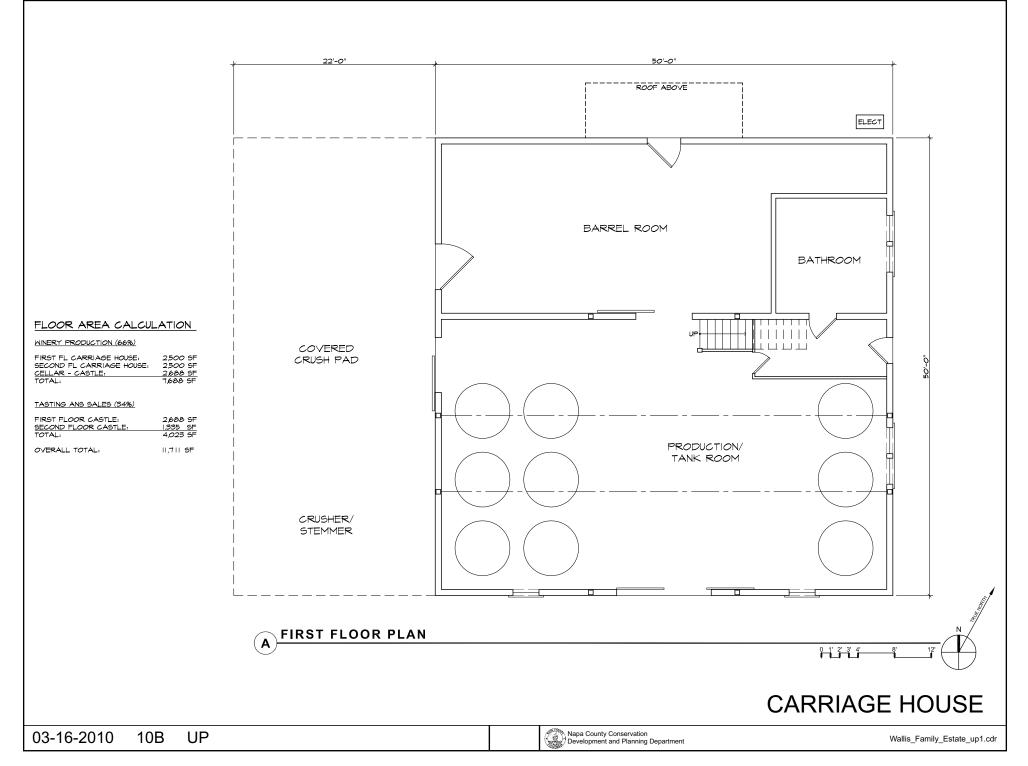


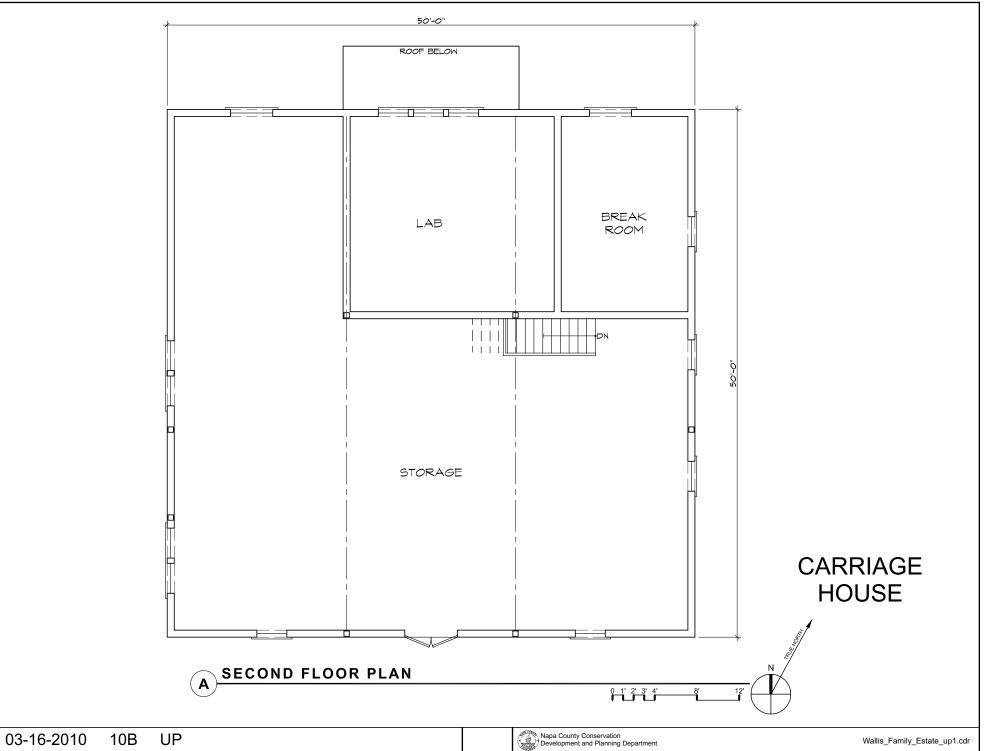


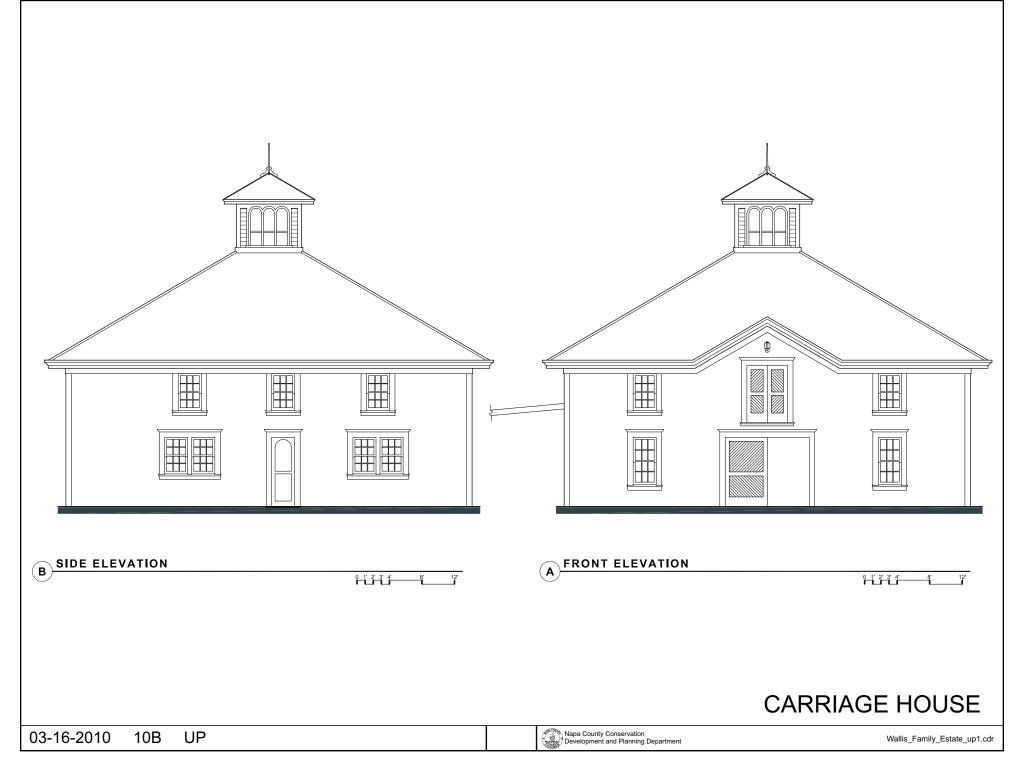












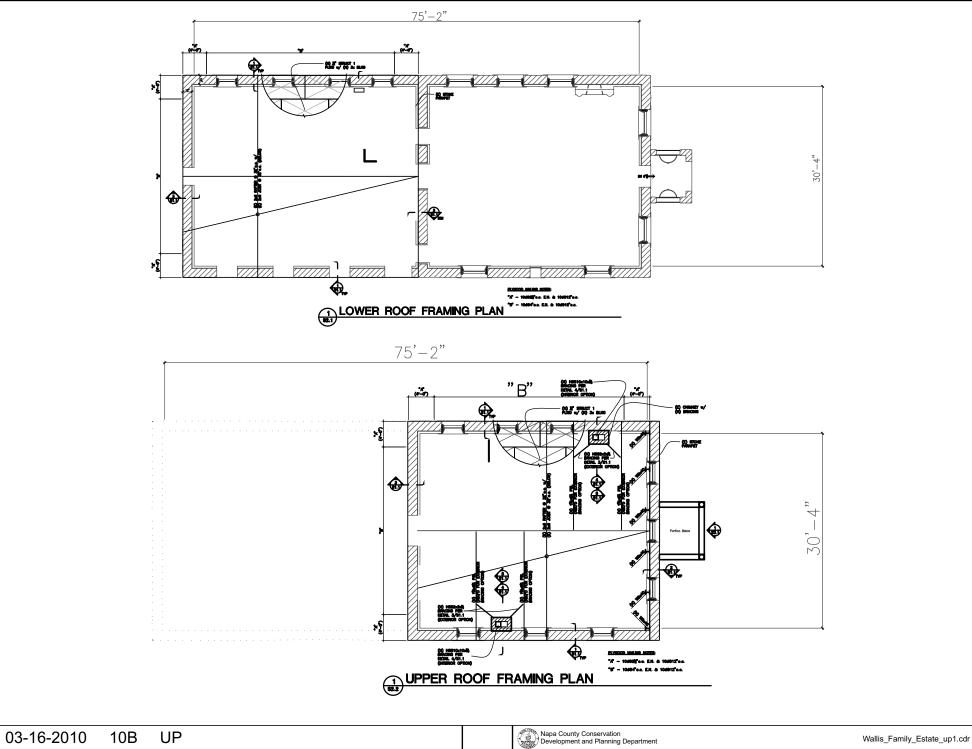






Side of stone Residence:









Carriage House side









Carriage House foundation detail:

