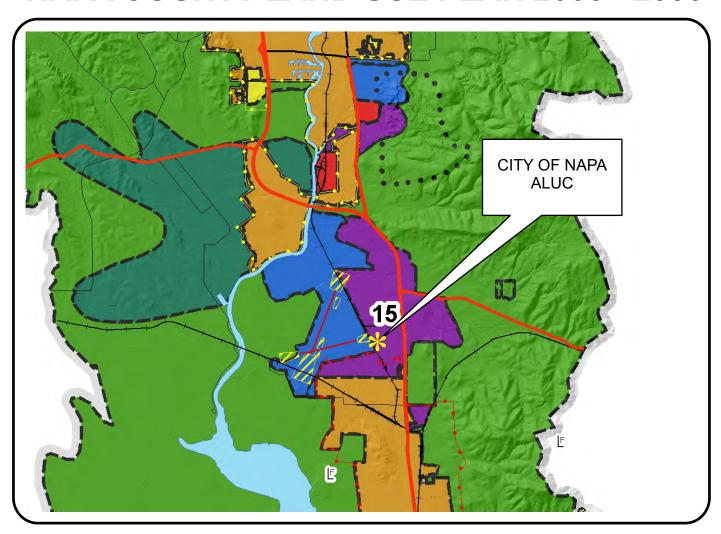
NAPA COUNTY LAND USE PLAN 2008 - 2030



LEGEND

URBANIZED OR NON-AGRICULTURAL



Urban Residential **

Rural Residential **

Industrial

Public-Institutional

Study Area

OPEN SPACE

Agriculture, Watershed & Open Space

Agricultural Resource

APN 057-110-49,52, 65 thru 68 * See Action Item AG/LU-114.1 regarding agriculturally zoned areas within these land use designations 08-03-2012

TRANSPORTATION

Mineral Resource

Railroad

Limited Access Highway

Major Road

Secondary Road

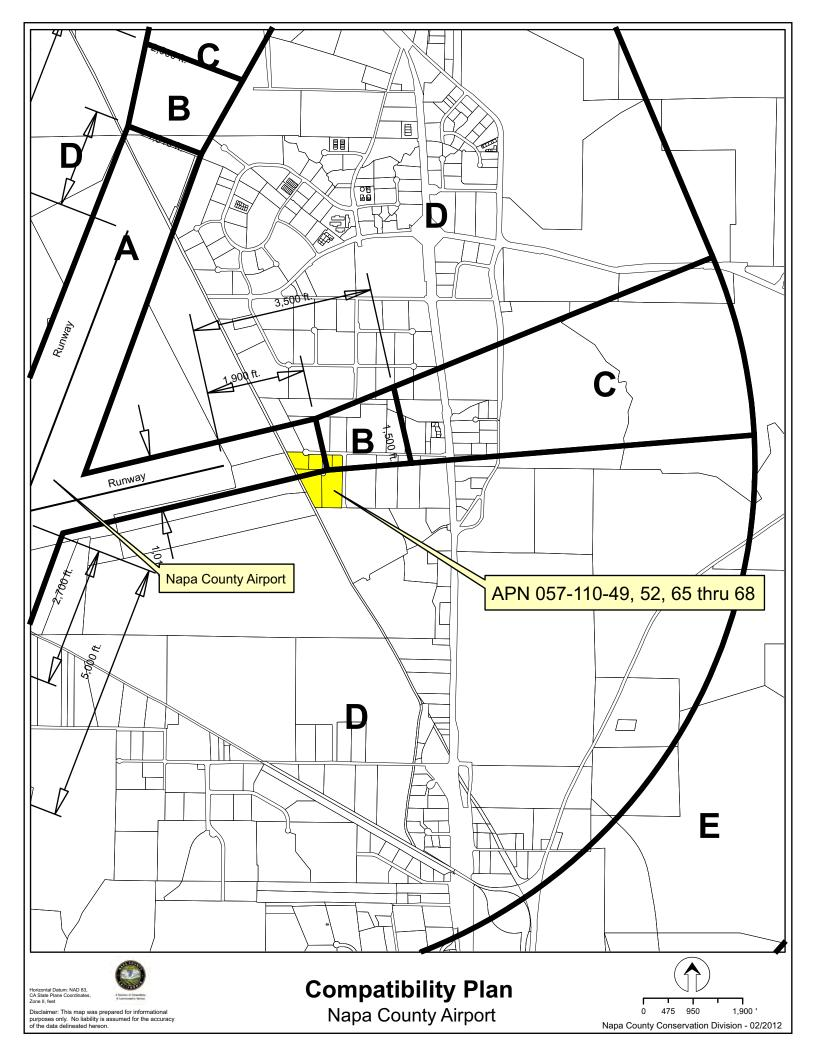
Airport

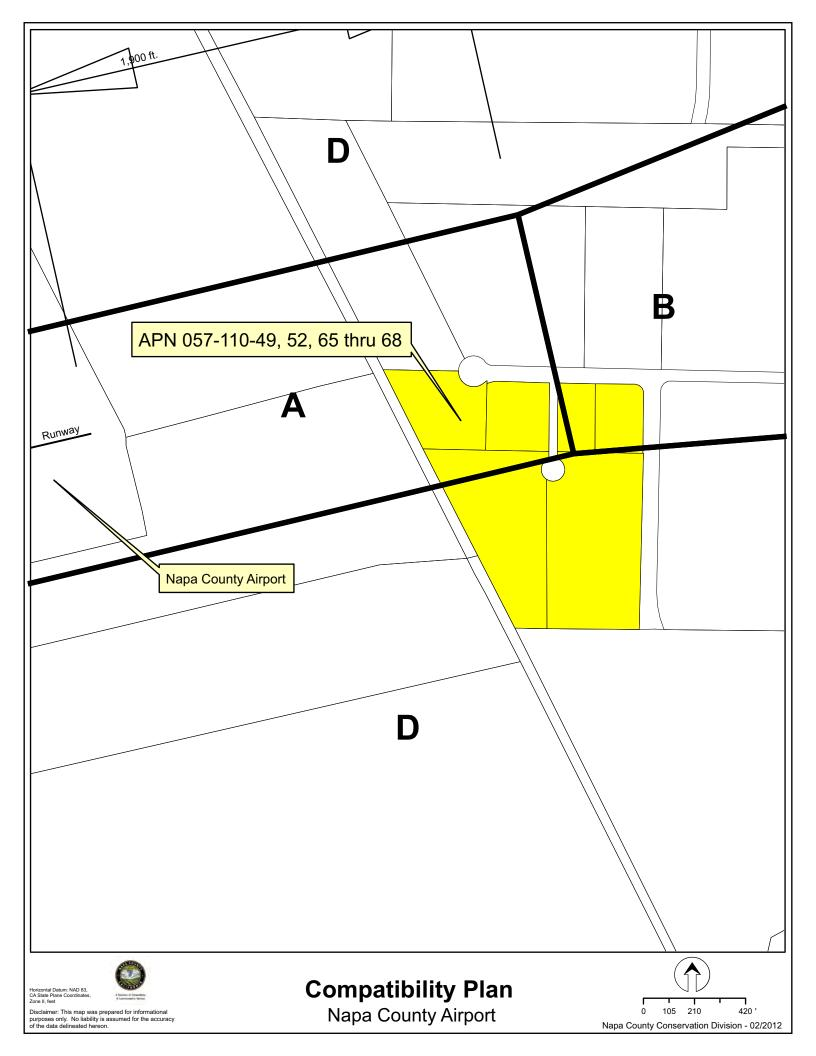
Airport Clear Zone

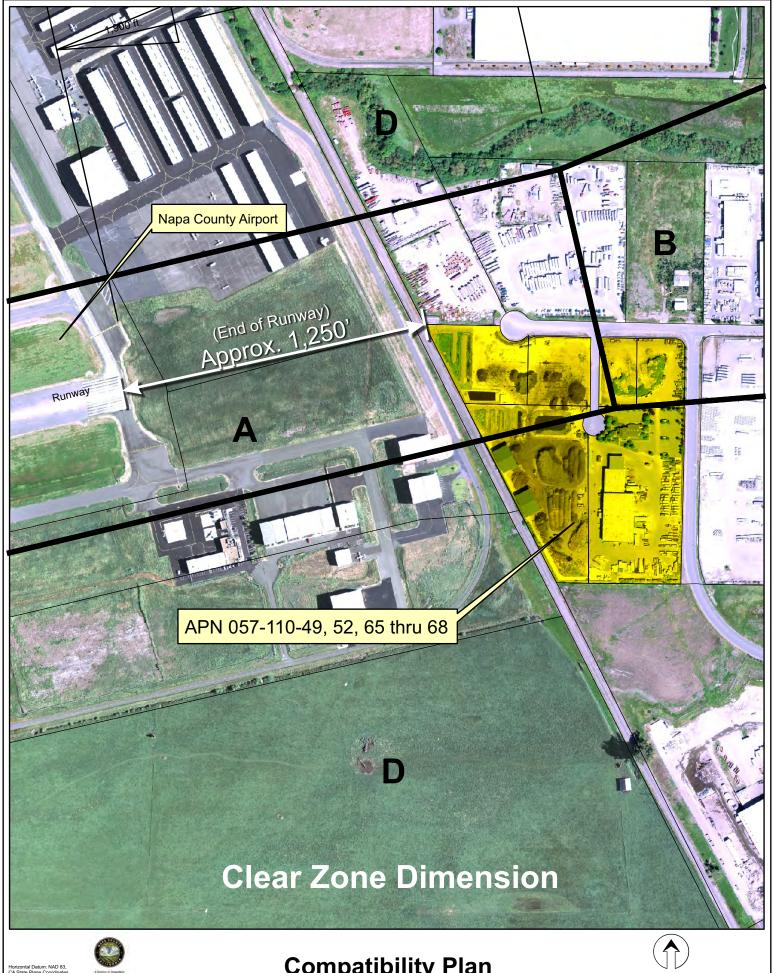
Landfill - General Plan





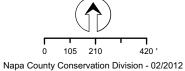


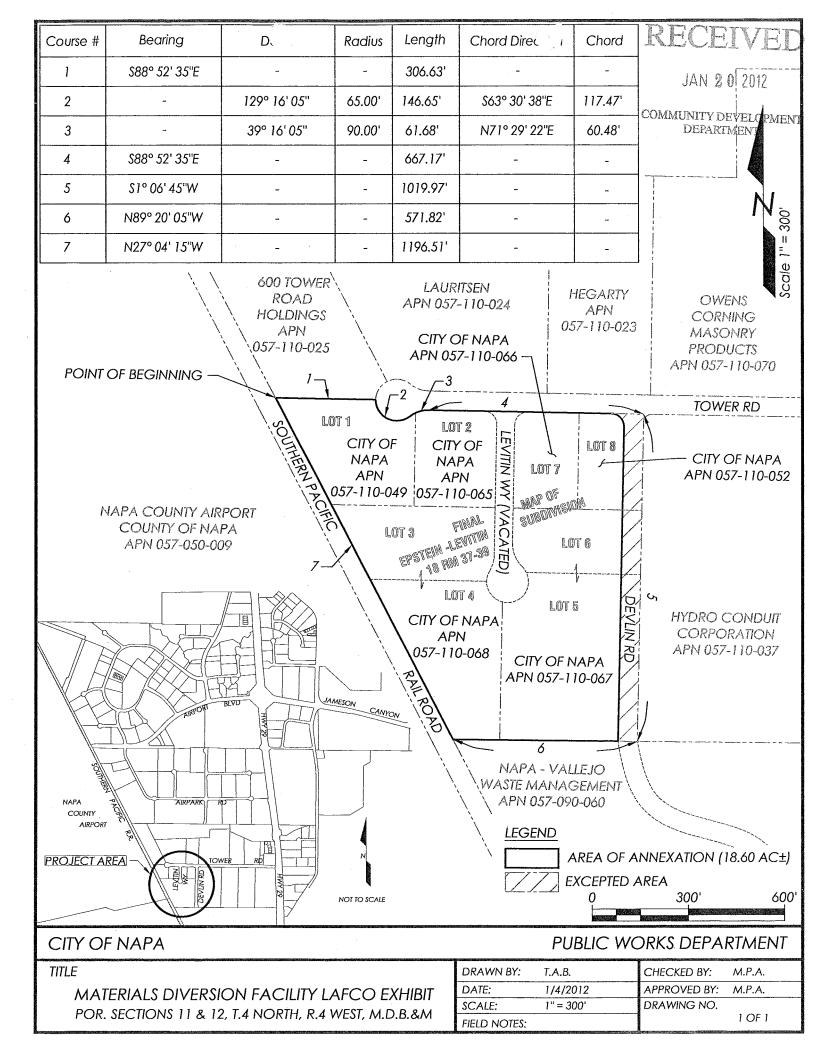




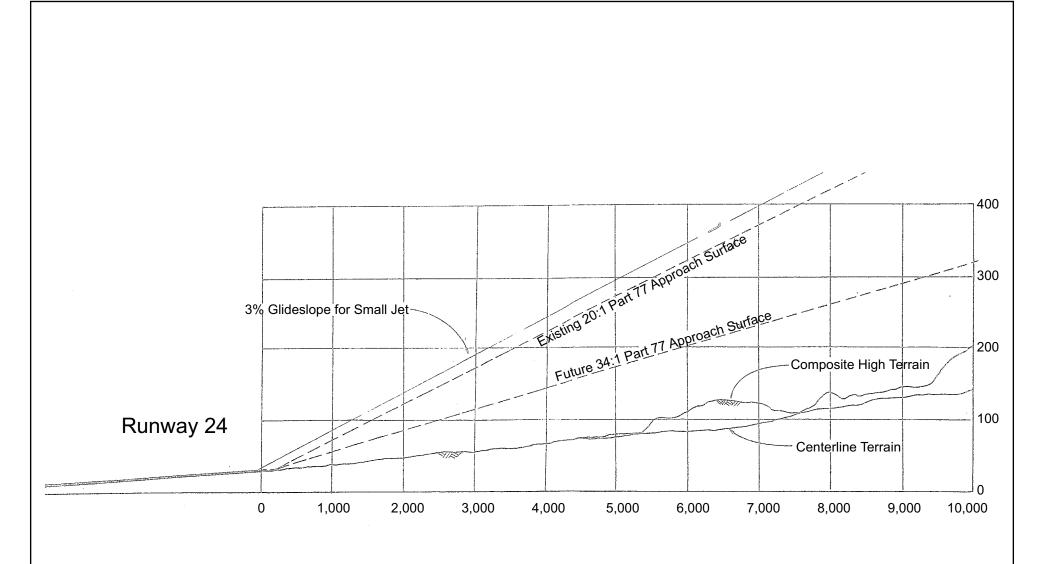
Disclaimer: This map was prepared for informational purposes only. No liability is assumed for the accuracy of the data delineated hereon.

Compatibility Plan Napa County Airport





CITY OF NAPA ALUC



Aircraft Altitude Profile - Runway 24

CITY OF NAPA ALUC

